#### Riley-Purgatory-Bluff Creek Watershed District

Board of Managers Regular Meeting

### Wednesday, Aug 4, 2021 5:00pmWork Session Scheduled 7:00PM Regular Meeting Virtual Meeting via ZOOM

https://us02web.zoom.us/j/86253022544

#### Agenda

1. 5:00pm Work Session on Preliminary 2022 Budget Information

2. 7:00pm Call to Order Meeting of the Board of Managers Action

3. Approval of the agenda Action

#### 4. Matters of public interest

**Information** 

Welcome to the Board Meeting. Anyone may address the Board on any matter of interest in the watershed. Speakers will be acknowledged by the President; please come to the podium, state your name and address for the record. Please limit your comments to no more than three minutes. Additional comments may be submitted in writing. Generally, the Board of Managers will not take official action on items discussed at this time but may refer the matter to staff for a future report or direct that the matter be scheduled on a future agenda.

#### 5. Reading and approval of minutes

Action

a. Board of Managers Regular Meeting, July 7, 2021

#### **6.** Citizen Advisory Committee

Action

- a. Report
- b. Confirm August 16 Board CAC representative

#### 7. Consent Agenda

(The consent agenda is considered as one item of business. It consists of routine administrative items or items where discussion isn't essential to understanding. Any manager may remove an item from the consent agenda for action.)

- a. Accept July Staff Report
- b. Accept July Engineer's Report
- c. Accept July Construction Inspection Report
- d. Approve 2021-030 Johnson Ridge as presented in the proposed board action section of the permit review report
- e. Approve Permit 2021-055 Prop Inc Parking Lot Reconstruction as presented in the proposed board action section of the permit review report
- f. Approve Task Order 028C for Rice Marsh Lake Water Quality Project Construction Administration services

- g. Ratification of SRF Contract for St Hubert
- h. Authorize Administrator to register and pay for managers, CAC members, and staff for the MN Water Resources Conference, Oct. 19-20, 2021.

#### 8. Action Items Action

- a. Pulled consent items
- b. Accept June Treasurer's Report
- c. Approve paying of the bills
- d. Permit 2021-012 Noble Hill
  - 1. Accept Slope Stability Analysis for Noble Hill.
  - 2. Consider approval of permit 2021-012 Noble Hill as presented in the proposed board action section of the permit review report.
- e. Middle Riley Creek Stabilization Project
  - 1. Consider award of Middle Riley Creek Stabilization Project as presented in the recommended board action section of the Engineer's memorandum.
  - 2. Consider approval of cooperative agreement with Bearpath Golf and Country Club and authorize President Ward to sign.
  - 3. Consider approval of license with Bearpath Homeowners' Association and authorize President to sign.
  - 4. Approve Task Order 029B for Middle Riley Creek Stabilization Project Construction Administration services
  - 5. Permit 2021-017 Middle Riley Creek Stabilization Project
    - i. Consider approval of request for variance from Rule D, Subsection
       3.2.b minimum and average buffer widths for permit application 2021 017 Middle Riley Creek Stabilization Project
    - Consider approval of request for variance from Rule D, Subsection 3.4 buffer monumentation requirements for permit application 2021-017 Middle Riley Creek Stabilization Project.
    - iii. Consider approval of permit 2021-017 Middle Riley Creek Stabilization Project as presented in the proposed board action section of the permit review report.
- f. Consider award of Pioneer Wetland Restoration Project as presented in the recommended board action section of the Engineer's memorandum.
- g. Consider award of Rice Marsh Lake Water Quality Project as presented in the recommended board action section of the Engineer's memorandum.
- h. Consider approval of award for Information Technology Consulting services and authorize Smith Partners to draft contract and Interim Administrator Jeffery to sign the contract.
- i. Consider approval of award for Banking services.
- j. Consider approval of award for Accounting services and authorize Smith Partners to draft contract and Interim Administrator Jeffery to sign the contract.
- k. Consider approval of award for Audit services and authorize Smith Partners to draft contract and Interim Administrator Jeffery to sign the contract.
- 1. Consider approval of award for Legal services and authorize Smith Partners to draft contract and Interim Administrator Jeffery to sign the contract.

9.	Discussion I	tems
Ο.	Discussion i	CIIIS

Information

- a. Attorney Reportb. Administrator Report
- c. Manager Report

**10.** Upcoming Board Topics
a. Preliminary 2022 Budget Discussion

#### **11.** Upcoming Events

Information

#### **MEETING MINUTES**

#### Riley-Purgatory-Bluff Creek Watershed District

#### July 7, 2021, RPBCWD Board of Managers Workshop and Monthly Meeting

#### PRESENT:

Managers: Jill Crafton, Treasurer

Larry Koch

Dorothy Pedersen, Vice President

Dick Ward, President

David Ziegler, Secretary

Staff: Amy Bakkum, Administrative Assistant

Zach Dickhausen, Water Resources Technician II

Liz Forbes, Grant Coordinator\*

Elizabeth Henley, Attorney, Smith Partners

Terry Jeffery, Interim District Administrator and Watershed Planning Manager

Eleanor Mahon, Education and Outreach Coordinator\*

Josh Maxwell, Water Resources Coordinator

Louis Smith, Attorney, Smith Partners

Scott Sobiech, Engineer, Barr Engineering Company

Other attendees: Kevin Cashman, Bearpath Rebecca Prochaska\*

Chesney Enquist\* Jim Senske, Bearpath\*

Robert Erickson\* Rod Rue\*

Wendy Lotter\* Marilyn Torkelson

Greg Hawks\*

Note: this workshop and meeting were held remotely via meeting platform Zoom in abidance with the District's procedures in response to state COVID-19 actions, mandates, and guidance.

#### 1. Workshop: District Preliminary 2022 Budget

- President Ward said this will be a high-level discussion of the District's preliminary 2022 budget to guide staff for further refinement. Interim Administrator Jeffery presented an agenda for the workshop, including discussing the 2021 levy, projects and programs coming off the books, 2022 projects from the implementation table, and opportunity projects and other initiatives.
- Interim Administrator Jeffery opened the discussion noting the District set the 2021 levy at
- 6 \$3,750,000. He asked if the Board wants to maintain the same levy amount for 2022, decrease the

<sup>\*</sup>Indicates attendance only at the Regular meeting

7 levy, or increase it. Manager Koch commented he would like to proceed by examining what the 8 District wants to do, what it costs, and then consider the amount the District wants to levy. There 9 was discussion about the status of property tax collection and tax rates, and President Ward said 10 he will contact Carver and Hennepin counties to get an update. 11 Manager Ziegler said he thinks that because of COVID and resulting decisions to push some 12 projects back, the District is behind where it wants to be in terms of accomplishing the goals set 13 in the 10-Year Plan. Treasurer Crafton reported on levy funds the District has received to-date in 14 2021. Interim Administrator Jeffery said he is hearing the Board's direction to review the District's 10-Year Plan to determine the projected cost of the what the District plans to 15 accomplish, and from there discuss the 2022 levy. 16 17 Interim Administrator Jeffery informed the Board of District projects that no longer need 2022 levy funds, including: West Branch of Bluff Creek, Stormwater Pond Research, Upper Rile Creek 18 Restoration, Lower Riley Creek Restoration, Lake Susan Spent Lime, Riley and RML Alum 19 20 Treatment – being pushed back, Scenic Heights Forest, Silver Lake, and Pioneer Wetland 21 Restoration. 22 Manager Koch commented about the need to update the implementation table in the District's 10-23 Year Plan. Interim Administrator Jeffery said it could be done and would likely be a minor plan 24 amendment. 25 Administrator Jeffery shared a PowerPoint slide displaying the District's implementation table, 26 Table 9-1 in the 10-Year Plan. He highlighted the projects that would require 2022 levy funds. 27 There was discussion about how the project costs were derived and what they include. 28 Administrator Jeffery said staff will develop a proposed 2022 budget to distribute to managers 29 prior to the Board's August monthly meeting. **30** Administrator Jeffery brought up opportunity projects and the operations and maintenance 31 budget. 32 The Board and staff agreed its August workshop would be another budget workshop. 33 There was discussion about the University of Minnesota study. Interim Administrator Jeffery 34 recommended he coordinate having Ray Newman of the UMN make a presentation at the Board's 35 August meeting, giving the Board an opportunity to ask questions. 36 Manager Koch requested the Board have a future discussion about its rules regarding the 37 District's regulation of its rules. He noted projects that his neighbors on either side of him are 38 doing, regardless of the District's rules. **39** The workshop concluded at 5:40 p.m.

#### 2. Call to Order of the Regular Meeting of the RPBCWD Board of Managers

President Ward called to order the Wednesday, July 7, 2021, Board of Managers Regular Meeting at 7:00 p.m. The meeting was held remotely via meeting platform Zoom.

#### 3. Approval of Agenda

Manager Ziegler moved to approve the agenda. Manager Pedersen seconded the motion. Manager Koch requested removing Consent Agenda items 7b, d, ,e, f, g, h, and i, and he requested adding two discussion items: permitting and rules and Carver County ditch work.

Upon a roll call vote, the motion carried 5-0 as follows:

ManagerActionCraftonAyeKochAyePedersenAyeWardAyeZieglerAye

#### 

#### 4. Matters of General Public Interest

President Ward explained the procedures for speaking during the matters of general public interest and stated comments can also be submitted in writing to District Interim Administrator Jeffery.

Ms. Chesney Enquist of 549 41<sup>st</sup> Avenue South in Minneapolis, Dakota Territory. She thanked the Board for its action last month to extend its permit review period for the proposed development adjacent to the Frederick Miller Spring and Riley Creek. She reminded the Board of comments the public provided last month to the Board regarding concerns about slope stability and about legal jurisdiction. Ms. Enquist reported she understands a slope stability analysis is underway, conducted by an engineer hired by the developer. She asserted her belief that it is necessary to conduct an independent slope stability analysis, and Spring Valley Friends and Friends of Fredrick Miller Spring have reached the first threshold of fundraising to fund the District Court appeal process for Environmental Assessment Worksheet. She said her group is now prepared to initiate fundraising to support the watershed in this vital secondary approach to analyze the slope and other necessary measures for determining impacts to water quality. Ms. Chesney read aloud from the Eden Prairie City Council minutes. She wondered about the legal ramifications of the City Council's vote and holding the watershed accountable for questions

around the impacts of water quality for this project. Ms. Chesney reached her three-minute time limit.

66

64 65

#### 5. Reading and Approval of Meeting Minutes

67

### 68 69

**70** 71

72

73 74

75 **76** 

### a. June 2, 2021, RPBCWD Board of Managers Regular Meeting

Manager Ziegler said on line 257 the word "reaches" should replace "values," and on line 357 to replace the word "in" with "and." Manager Pedersen noted on line 144 the word "that's" needs a small t and the period removed. She said on 187 the word contaminate

should be comtaminated, and on line 230 the word "an" should be "and". Manager Crafton noted on line 32 the words "he said" should be deleted.

Manager Ziegler moved to approve the minutes of the June 2, 2021, Board of Managers Regular Meeting and meeting continuance. Manager Pedersen seconded the motion.

Upon a roll call vote, the motion carried 5-0 as follows:

Manager	Action
Crafton	Aye
Koch	Aye
Pedersen	Aye
Ward	Aye
Ziegler	Aye

77

**78** 

**79** 

80

81 82

83

84

85

86

#### b. June 11, 2021, RPBCWD Board of Managers Special Meeting

President Ward read aloud the summary of the Board's Special Meeting held June 11th and again on June 16th concerning a closed session performance evaluation of the Interim District Administrator. President Ward said the Board specifically reviewed communication between the Interim District Administrator and the Carver County Administrator, and the Board found the communication to be unprofessional, innapproprojate, and harmful to the reputation of the District. President Ward said the Board acknowledged Mr. Jeffery's apology to the Carver County Administrator, directed that a warning be placed in his personnel file, and trusts that no similar conduct will occur in the future.

92

Manager Ziegler moved to approve the minutes of the June 11th Board of Managers Special Meeting and meeting continuance as presented. Manager Pedersen seconded the motion. Manager Koch made the friendly amendment to move that the Board accept the summary of the June 11th Board of Managers Special Meeting and meeting continuance as presented. Managers Ziegler and Pedersen accepted the friendly amendment.

#### Upon a roll call vote, the motion carried 5-0 as follows:

Manager	Action
Crafton	Aye
Koch	Aye
Pedersen	Aye
Ward	Aye
Ziegler	Aye

#### 6. CAC

Ms. Marilyn Torkelson reported the CAC approved a motion to conduct a field trip on July 23 starting at the Eden Prairie Fire Station 2 in place of the CAC's July 19th meeting. President Ward commented he will attend the CAC's August regular meeting. Ms. Torkelson reported on the CAC's key items of discussion and the presentation given by Professor Emeritus Alexander on springs and seeps.

#### 7. Consent Agenda

Manager Ziegler moved to approve the Consent Agenda as amended in item 2. Manager Pedersen seconded the motion.. The Consent Agenda included the following items: 7a - Accept June Staff Report and 7c - Accept June Construction Report.

Upon a roll call vote, the motion carried 5-0 as follows:

Manager	Action
Crafton	Aye
Koch	Aye
Pedersen	Aye
Ward	Aye
Ziegler	Aye

#### 8. Action Items

#### a. Items Pulled from Consent Agenda

#### i. **Accept June Engineer's Report**

Manager Koch asked questions to staff about the costs of developing the wetland rapid floristic quality assessment and why the District would purse developing it if other watersheds already have developed a similar assessment program. Manager Jeffery explained the reason why the District is using the floristic quality indices and described the additional assessments that the District will be using for its wetland assessment program. Manager Koch moved to accept the June Engineer's report. Manager Crafton seconded the motion.

Upon a roll call vote, the motion carried 5-0 as follows:

Manager	Action
Crafton	Aye
Koch	Aye
Pedersen	Aye
Ward	Aye
Ziegler	Aye

#### Accept 2020 Audit Report and Authorize the Interim Administrator ii. to Distribute the Report

Manager Koch reported on changes made to the audit report and commented on changes not yet made. He suggested holding a workshop with the auditor to discuss District policies. Manager Koch moved to accept the 2020 auditor report with two conditions: the auditor fix the typo and add the statement that there are no personal property taxes collected in Minnesota. Manager Crafton seconded the motion. Upon a roll call vote, the motion carried 5-0 as follows:

Manager	Action
Crafton	Aye
Koch	Aye

109 110

111 112

113

114

115

116 117

118 119

120

121 122

125

128

129 130 131

132

133

Pedersen	Aye
Ward	Aye
Ziegler	Aye

#### 

#### iii. Approve Permit #2020-060 Christian Brothers Automotive as Presented in the Proposed Board Action Section of the Permit Review Report

Engineer Sobiech described the proposed project. Manager Koch asked about what will be included in the permit regarding warranties, testing, monitoring, repair, and maintenance of equipment being proposed. Engineer Sobiech reminded Manager Koch that the applicant would be required to record on the property a maintenance declaration, which outlines the maintenance responsibilities for which the property owner is responsible into perpetuity. He talked about assessing the validity of the modeling regarding how the system as a whole will behave. There was discussion about proprietary devices and about the District's authority and actions it could take if equipment fails to meet the requirements specified by the District.

Manager Koch moved to approve Permit 2020-060 Christian Brothers Automotive. Manager Ziegler seconded the motion. <u>Upon a roll call vote, the</u> motion carried 5-0 as follows:

Manager	Action
Crafton	Aye
Koch	Aye
Pedersen	Aye
Ward	Aye
Ziegler	Aye

# iv. Approve Permit 2021-015 Groveland School Road Reconstruction as Presented in the Proposed Board Action Section of the Permit Review Report

Engineer Sobiech described the proposed project by the City of Minnetonka. Manager Koch clarified that the City of Minnetonka will be maintaining the project. Engineer Sobiech confirmed the City of Minnetonka will be responsible for maintaining the project.

163

Manager Koch moved to approve Permit 2021-015 Groveland School Road Reconstruction. Manager Ziegler seconded the motion. Upon a roll call vote, the motion carried 5-0 as follows:

Approve Permit 2021-038 Burger King EP as Presented in the

Engineer Sobiech summarized the proposed project located in Eden Prairie and

went into detail about the low floor criteria. Manager Koch asked questions about the flow of water on and through the property. Engineer Sobiech

responded. Manager Koch moved to approve Permit 2021-038 Burger King

**Proposed Board Action Section of the Permit Review Report** 

Eden Prairie as presented. Manager Ziegler seconded the motion.

Upon a roll call vote, the motion carried 5-0 as follows:

Manager	Action
Crafton	Aye
Koch	Aye
Pedersen	Aye
Ward	Aye
Ziegler	Aye

164

165 166 v.

167

168 169

170

171

172

173

Manager	Action
Crafton	Aye
Koch	Aye
Pedersen	Aye
Ward	Aye
Ziegler	Aye

174

175

176 177

178

179

180

Approve 2021-042 Pioneer Wetland Restoration as Presented in the vi. Proposed Board Action Section of the Permit Review Report.

Engineer Sobiech described this proposed District-initiated project. He said he recommends a condition of the permit is that the maintenance agreement must be put on file at the District so there is a maintenance agreement for the longterm maintenance of the wetland. Manager Koch asked for more details about
the project task to remove sediment and asked if there are alternatives to
removing the sediment, which is expensive work. Engineer Sobiech and Interim
Administrator Jeffery provided information about the sediment removal.
Manager Koch raised his concerns about the cost of removing the sediment.

Manager Ziegler moved to approve Permit 2021-042 Pioneer Wetland

Manager Ziegler moved to approve Permit 2021-042 Pioneer Wetland Restoration as presented. Manager Crafton seconded the motion. <u>Upon a roll call vote</u>, the motion carried 4-0 as follows:

Manager	Action
Crafton	Aye
Koch	Abstain
Pedersen	Aye
Ward	Aye
Ziegler	Aye

vii. Approve Grant Agreement in the Amount of \$10,000 with the Preserve Association for the Conversion of Turf Grass to Prairie.

Interim Administrator Jeffery summarized the project. Manager Koch asked how this project relates to the District's water, and Interim Administrator Jeffery explained the water quality benefit comes from the conversion of concrete into prairie. Manager Koch commented this project should include standards or requirements that would facilitate soil health improvement. There was discussion about the District's grant program policy regarding using up to 10% of the grant for professional maintenance. Manager Koch raised the topic of the invoice date for contractors and making sure the District pays invoices within 60 days of receipt. Manager Koch moved to approve the grant agreement with 60 days to pay, reporting each year for three years, inspection rights for 10 years, and the District works with the applicant to incorporate soil standards as possible. Manager Ziegler seconded the motion. Manager Ziegler moved to amend the motion to remove the stipulations. Manager Pedersen seconded the motion to amend.

Upon a roll call vote, the motion to amend carried 4-1 as follows:

Manager	Action
Crafton	Aye

Koch	No
Pedersen	Aye
Ward	Aye
Ziegler	Aye

Upon a roll call vote, the amended motion carried 4-1 as follows:

Manager	Action
Crafton	Aye
Koch	No
Pedersen	Aye
Ward	Aye
Ziegler	Aye

# viii. Approve Agreement with HDR for Website Redevelopment and Monthly Maintenance in the Amount of \$9,995 and Authorize Interim Administrator Jeffery to Sign

Interim Administrator Jeffery summarized the agreement. He said staff recommends using the District's agreement, and he asked the Board to approve the agreement and authorize him to sign Manager Koch moved to authorize Legal Counsel and Interim Administrator Jeffery to negotiate an agreement, using the District's standard templates, in the amount of \$9,995 for the redevelopment of the District website and provision of monthly website maintenance. Manager Crafton seconded the motion. Manager Pedersen noted that the motion should authorize Interim Administrator Jeffery to sign the agreement. Managers Koch and Crafton accepted the friendly amendment. Manager Koch asked Interim Administrator Jeffery and Attorney Smith to review his comments about the agreement that he provided to them and to address the comments as they draft the agreement, such as his question about website hosting and the cost.

#### Upon a roll call vote, the motion carried 5-0 as follows:

Manager	Action
Crafton	Aye
Koch	Aye
Pedersen	Aye
Ward	Aye
Ziegler	Aye

#### b. Accept May Treasurer's Report

Manager Crafton stated the report has been reviewed in accordance with the District's internal control procedures. She moved to accept the May Treasurer's Report. Manager Pedersen seconded the motion. Manager Koch said there is an amount invoiced for professional services and there is no money budgeted for it and the District didn't budget for the website work. He objected to tracking credit card expenditures with the credit card as the vendor because it could cause 1099 issues.

Upon a roll call vote, the motion carried 4-1 as follows:

Manager	Action
Crafton	Aye
Koch	No
Pedersen	Aye
Ward	Aye
Ziegler	Aye

#### c. Approve Paying of Bills

Manager Crafton moved to pay the bills. Manager Pedersen seconded the motion. <u>Upon</u> a roll call vote, the motion carried 4-1 as follows:

Manager	Action
Crafton	Aye

Koch	No
Pedersen	Aye
Ward	Aye
Ziegler	Aye

248

249

250

# d. Consider Authorizing Three Years of Continued Funding of University of Minnesota's Research on the Impacts of Water Quality and Invasive Macrophyte Management on Native Macrophyte Communities

Interim Administrator Jeffery said based on discussions he has had with managers and

Manager Koch moved to table this item until the Board's August meeting. Manager

Pedersen seconded the motion. Upon a roll call vote, the motion carried 5-0 as follows:

because he is setting up a presentation by Dr. Newman on this research for next month's

251252

253254

255

**256** 

ManagerActionCraftonAyeKochAyePedersenAyeWardAyeZieglerAye

Board meeting, he recommends tabling this item until next month.

257

258

259

## e. Consider Approval of Request for Variance from Rule D, Subsection 3.2.b minimum and Average Buffer Widths for Permit Application 2021-017 Middle Riley Creek Stabilization Project

260261262263

264

Engineer Sobiech shared a PowerPoint presentation, providing background to the project, the project components, and discussing the permit review. He went through the resource and site summary, noting the proposed total impervious surface will be a slight reduction from the current total impervious surface area.

265266267268

269

Engineer Sobiech walked through the rule compliance summary, detailing the Engineer's recommended conditions to the permit approval, and reporting the proposed project doesn't comply with the District's Rule D – Wetland and Creek Buffers. He explained the applicant requested two variances for Rule D, one for the minimum buffer width and one for the type of sign proposed on the property.

Engineer Sobiech presented the two variance requests. He explained the first variance is for the District's Rule D, subsection 3.2b – minimum buffer width. Engineer Sobiech said the applicant is requesting a variance to allow a reduction in the minimum buffer width along approximately 27% of the area. He pointed out the applicant proposes to add bioswale to 70% of the buffer width shortfall areas. Engineer Sobiech stated the second variance is for Rule D, subsection 3.4 to allow for flush to the ground markers instead of buffer signs roughly four feet off the ground. He shared a slide displaying the proposed buffer areas.

Engineer Sobiech reminded the Board that the District's Rule K outlines the District's variance criteria. He went through his analysis of the variance requests. Engineer Sobiech noted that for variance request 1, the shortfall of the buffer width is significant, ranging between 63% and 80% in five areas. He reported the variance likely will not have material adverse effects to resources or be a detriment to neighboring properties. Engineer Sobiech discussed the practical difficulty. He pointed out the applicant proposes to install a bioswale and provide more buffer than required, as in 100,000 square feet of additional buffer, including buffer along Riley Creek and other wetlands. Engineer Sobiech stated the practical difficulty occurred through the applicant restoring and enhancing portions of Riley Creek. He reported the District Engineer finds adequate technical basis for the managers to rely on to grant the requested variance because of the added resource protection of the additional buffer area and the installation of bioswale in 72% of the area that will have shortfalls from the minimum buffer width.

Manager Ziegler moved to approve the variance request from Rule D for Permit Application 2021-017. Manager Crafton seconded the motion.

Upon a roll call vote, the motion carried 5-0 as follows:

Manager	Action
Crafton	Aye
Koch	Aye
Pedersen	Aye
Ward	Aye
Ziegler	No

## f. Consider Approval of Request for Variance from Rule D, Subsection 3.4 Buffer Monumentation Requirements

Engineer Sobiech explained the District's Rule D, Subsection 3.4 would require 79 buffer signs on the course. He said the variance request proposes to replace 62 of the free-standing signs along the course with flush to the ground monument located by GPS

markers. He said the proposal represents a significant shortfall from the requirement. Engineer Sobiech noted the difficulties that grounds crew might have with the flush to the ground markers and the reduction in public education value that would result from the reduction in free standing monuments. He said the applicant proposes to include buffer education materials and maps in the Bearpath clubhouse and on its website. He explained the practical difficulty was created by the applicant because of the project to retore and enhance portions of Riley Creek. Engineer Sobiech described the applicant's concerns with the District's required number and location of the free-standing buffer signs and compatibility with Jack Nicklaus Signature golf course aesthetics requirements.

Engineer Sobiech reported the District Engineer makes no determination as to whether there is adequate technical basis for the managers to rely on to grant the requested variance from the free-standing sign requirement.

Manager Koch moved to table this item and direct staff to work with Bearpath to develop a written commitment to be included in the Cooperative Agreement to address the buffer education materials and District name indicated on scorecards and on the map display in the clubhouse and consider above ground granite markers. Manager Pedersen seconded the motion. Manager Crafton and President Ward stated their concerns about delaying action for a month. Manager Koch moved to amend his motion to include authorizing going out for bids and directing the District's legal counsel and Interim Administrator to work on the terms and language of the variance and permit and work on the Cooperative Agreement. Manager Pedersen agreed to the friendly amendment.

Mr. Senske of Bearpath provided comments about the proposed project on Bearpath private property, project timing, and buffer signage or markers, noting he is open to the parties working out an agreement about the signage or markers.

President Ward suggested the Board table items 8g, 8h, and 8i. Manager Ziegler commented he will vote no because he believes the Board could approve the variance request with the conditions presented in the motion on the table, instead of tabling action on the variance request.

Upon a roll call vote, the motion carried 4-1 as follows:

Manager	Action
Crafton	Aye
Koch	Aye
Pedersen	Aye
Ward	Aye
Ziegler	No

333

334

335 336

337

338

339

Attorney Smith stated the Board's action effectively adopted item 8j - Resolution 2021-005 Authorizing Solicitation of Bids for Middle Riley Creek Stabilization Project.

Manager Koch moved to table items 8g, 8h, and 8i and direct staff to work to prepare the Cooperative Agreement and license and bring to the Board next month. Manager Pedersen seconded the motion.

Upon a roll call vote, the motion carried 5-0 as follows:

Manager	Action
Crafton	Aye
Koch	Aye
Pedersen	Aye
Ward	Aye
Ziegler	Aye

340

341 342

343

344

345 346

347

348

349 350

351

352 353

355 356

354

358

357

359 360 g. Consider Approval of Permit 2021-017 Middle Riley Creek Stabilization Project as Presented in the Proposed Board Action Section of the Permit **Review Report.** 

Item tabled until the Board's August meeting.

h. Consider Approval of Cooperative Agreement with Bearpath Golf and Country Club and Authorize President Ward to Sign.

Item tabled until the Board's August meeting.

i. Consider Approval of License with Bearpath Homeowners' Association and Authorize President Ward to Sign.

Item tabled until the Board's August meeting.

j. Consider Approval of Resolution 2021-005 Authorizing Solicitation of Bids for Middle Riley Creek Stabilization Project

Action taken under item 8f.

k. Consider Approval of Cooperative Agreement with City of Chanhassen for the Rice Marsh Lake Water Quality Treatment Project and Authorize President Ward to Sign.

Engineer Sobiech reported that the District's Legal Counsel drafted the Cooperative Agreement, and it has been reviewed by the City's legal counsel and approved by the Chanhassen City Council last Monday. Manager Koch commented he has a problem with the Cooperative Agreement due to some internal inconsistencies in it, and he said he has provided a list of issues to be addressed. Manager Koch moved to approve the Cooperative Agreement subject to review by the District's Legal Counsel and Interim Administrator Jeffery to address any inconsistencies. Manager Ziegler seconded the motion. Manager Pedersen made the friendly amendment to authorize President Ward to sign the Cooperative Agreement. Manager Koch and Manager Ziegler accepted the friendly amendment. Upon a roll call vote, the motion carried 5-0 as follows:

Manager	Action
Crafton	Aye
Koch	Aye
Pedersen	Aye
Ward	Aye
Ziegler	Aye

Attorney Smith stated that after his upcoming discussion of the Cooperative Agreement with Manager Koch, Manager Koch might see there are not inconsistencies in the Agreement, and the two of them will seek to work this through.

## I. Consider Approval of Resolution 2021-006 Authorizing Solicitation of Bids for Rice Marsh Lake Water Quality Treatment Project.

Manager Zeigler moved to approve Resolution 2021-006 Authorizing Solicitation of Bids for Rice Marsh Lake Water Quality Treatment Project. Manager Pedersen seconded the motion. Manager Koch made a friendly amendment to have the bid package include that the District has the ability to pay invoices for up to 60 days after submission. <u>Upon a roll call vote</u>, the motion carried 5-0 as follows:

Manager	Action
Crafton	Aye
Koch	Aye
Pedersen	Aye

Ward	Aye
Ziegler	Aye

386 387

388 389

390 391

#### 9. Discussion Items

Manager Koch commented on the Delta variant of COVID-19 and because certain people may have medical issues as a result, he would be fine if the Board takes the position to hold off on in-person meetings for another 30 or 60 days. President Ward agreed with Manager Koch's position. President Ward asked if Hennepin County has returned to inperson meetings. Attorney Smith said it has not, and he can report at the Board's August meeting on any updates about Hennepin County's plans to return to in-person meetings.

393

394

395

396

397

398

399

400

401

402

403

404

405 406

**407** 

408 409

410

411

412

413

414

415

416

417

392

#### b. Attorney Report

Attorney Smith had no items to report.

**In-Person Meetings and Meeting Facilities** 

#### c. Administrator Report

#### i. **Online Payment**

Interim Administrator Jeffery provided a status update on the initiative to enable taking online payments for permit applications.

#### ii. **UMN Healthy Waters Initiative Update**

Interim Administrator Jeffery said the District received an update letter from the UMN on its Healthy Waters Initiative, which is its shoreline and wake boat study. He summarized the letter, noting Phase I is complete, and he will contact St. Anthony Falls to find out when the District will receive a report about Phase I.

#### iii. 2021-012 Noble Hill Slope Stability Study Update

Interim Administrator Jeffery reported he and Engineer Sobiech met with the City of Eden Prairie, Pulte Homes, and Braun Intertec. He said Engineer Sobiech, Geotechnical engineers at Barr Engineering, himself, and the City are satisfied with the proposed scope of work. Interim Administrator Jeffery summarized the scope of work, which will be reviewed by Barr, and after which it will be brought to the Board.

#### iv. **Website Update**

Interim Administrator Jeffery provided an update on District staff member Forbes and HDR's work on the website update.

#### Meeting with Chanhassen V.

Interim Administrator Jeffery reported on District staff's meeting with the City of Chanhassen to discuss several items.

#### d. Managers' Report

## i. Partnership with Member Communities on Green Step Communities (Manager Crafton)

Manager Crafton said there are five local cities that are Green Step Communities, including the City of Chanhassen as the most recent one. She added that there is a Hennepin County Climate Plan as well. Manager Crafton commented there is a lot of overlap, and she sees a benefit in the District hosting a meeting of the Green Step Communities to see if there is common ground with things the District already has in place to help the Green Step Communities meet their goals. She said she hopes the District can do more with Green Step Communities in the future. Administrator Jeffery suggested the District host a Green Step Communities summit.

#### ii. Audit and Accounting Workshop and Meeting

Manager Koch requested staff add a workshop or meetings on the District calendar to discuss how the Board wants to move forward in the future regarding the audit and accounting.

#### iii. District Rules

Manager Koch said he thinks the District should get into its rules and permitting and particularly shoreline and add it to the list of possible changes to District rules.

#### iv. Carver County Ditch Work

Manager Koch had comments about the ditch work being done along Powers Boulevard by Carver County.

#### 10. Upcoming Board Topics

President Ward noted upcoming Board topics including the District's preliminary 2022 Budget.

#### 11. Upcoming Events

President Ward noted upcoming events, including the 5 p.m. Board Workshop on August 4<sup>th</sup> on the 2022 budget ant 7 p.m. regular Board meeting.

### 12. Adjournment

Manager Pedersen moved to adjourn the meeting. Manager Ziegler seconded the motion. <u>Upon a roll call vote, the motion carried 5-0 as follows:</u>

Manager	Action
Crafton	Aye
Koch	Aye
Pedersen	Aye
Ward	Aye
Ziegler	Aye

449		
450	The meeting adjourned at 9:42 p.m.	
451		
452		
453		
454		Respectfully submitted,
455		
456		
457		
458		David Ziegler, Secretary

### RPBCWD July Staff Report

Administration		Staff update	Partners
Accounting, Audit, and Budget	Coordinate with Accountants for the development of financial reports. Coordinate with the Auditor. Continue to work with the Treasurer to maximize on fund investments.	Staff Bakkum and Interim Administrator Jeffery compiled the monthly treasurer's report.  Interim Administrator Jeffery, District Engineer Sobiech, and Office Administrator Bakum reviewed the existing budget and the 10-year plan to begin budgeting.  Auditor's Report has been submitted to the state uploaded to the District website.	
Administration		Interim Administrator Jeffery, Staff Forbes, and Staff Mahon will meet with the staff from the City of Chanhassen to walk the Lake Ann Preserve. Interim Administrator Jeffery will be meeting with Chanhassen Parks Superintendent to discuss conversion of lawn to prairie at city facilities.	
Annual Report & Communication	Compile, finalize and submit an annual report to agencies.	Staff Mahon has begun working on the 2021 Annual Communication which is the calendar we alternate with Nine Mile in putting together.	
DEI	Diversity, Equity, and Inclusion	No change.	
Human Resources	General Human Resources	No change	
Internal Policies	Work with Governance Manual and Personnel Committees to review bylaws and manuals as necessary.	Interim Administrator Jeffery will schedule a meeting with personnel committee to discuss employee performance and the employee handbook.  Interim Administrator Jeffery is preparing a Covid preparedness plan based upon CDC and MDH guidance.	

Advisory	Engage with the Technical Advisory Committee on water conservation, chloride management and emerging topics. Engage with the Citizen Advisory Committee on water conservation, annual budget and emerging topics.	No July CAC meeting was held. The next meeting will be on August 16.	
Local SWMP		No change.	
MAWD		No change	
District-Wide			
Regulatory Program	Review regulatory program to maximize efficiency. Engage Technical Advisory Committee and Citizen Advisory Committee on possible rule changes. Implement a regulatory program.	The new public interface is up and running for the permit database and application. You can view that here: MS4 Permit Software (ms4front.net)  Eight applications for a permit have been received since the July meeting.  Three permits have been administratively approved since the June meeting. One for sidewalk construction in Eden Prairie, one for mill and overlay in Shorewood, and one for the installation of below ground pool in Bloomington.  Eight permits will be expiring in 30 days.  Notification will be sent to those permit holders.  Construction has begun on Avienda.  A corrective action was taken against Carver County. They will be applying for an after-thefact permit.  Notification was sent to two property owners on Lotus Lake letting them know they can apply for shoreline stabilization under the revised maintenance rule.	

Aquatic Invasive	Review AIS monitoring program.	Staff began conducting regular carp monitoring	City of Chanhassen
Species	Develop and implement Rapid Response	for 2021. The first electrofishing transects	City of Eden Prairie
	Plan as appropriate Coordinate with	occurred on UPCRA, Staring, Ann, and Lotus.	University of
	LGUs and keep stakeholders aware of	The Purgatory Creek Rec Area (PCRA)/Staring fish	Minnesota
	AlSmanagement activities.	barrier remained closed over the winter and	MN DNR
	Manage and maintain the aeration	staff removed 511 carp below the barrier	Carver County
	system on Rice Marsh Lake.	across four sampling events. Low water and	
	Riley Chain of Lakes Carp Management.	lack of water ended spring removals early this	
	Purgatory Chain of Lakes Carp	year due to lack of fish movement.	
	Management.	Water samples were collected in June on all lakes	
	Review AIS inspection program.	to be scanned for zebra mussel veligers.	
	Keep abreast in technology and	Samples were submitted and should be	
	research in AIS.	available in August. Carver County will be	
	Zebra mussel adult and veliger	collecting eDNA samples on Lotus Lake, Lake	
	monitoring.	Ann, and Lake Susan.	
		Staff conducted comprehensive adult zebra	
		mussel scans on Lotus and Ann this month.	
		Staff searched sites on each lake to scan for	
		adults. None were found.	
Cost-Share	Schedule and coordinate site visits.	More than 40 site visits with potential WSG applicants have been conducted in 2021. A	Carver County Soil
	Daview emplications and recommend	total of seven WSG agreements have been	and Water
	Review applications and recommend	executed so far in 2021. Several other grant	Conservation District
	implementation.	agreements are pending signatures or	District
	Evaluate program	approaching the signature stage. Three WSG	
	Evaluate program.	applications are pending review.	
		Staff Forbes created an online project completion	
		report and an online annual project report as a convenient way for grantees to submit project	
		information.	
		A total of 10 grant agreements have been	
		executed so far in 2021. An additional 3 grant	
		agreements are near completion. Seven initial	
		and four close-out site visits occurred in July.	

Data Collection	Continue Data Collection at permanent sites.	WOMP stations: samples were collected 3 times this month for the Metropolitan Council.	Metropolitan Council
	Watershed Outlet Monitoring Program. Identify monitoring sites to assess	Staff conducted two regular stream sampling events and two regular lake sampling events	City of Eden Prairie
	future project sites.	this month.	University of MN
		A total of 4 stormwater ponds are being	
		monitored biweekly to add to the District's and partners stormwater pond work to understand	City of Chanhassen
		and improve function of the ponds.	MNDNR
		Staff have placed and been visiting three auto	
		sampling stations this year: Site B5 - Bluff Creek/Hwy 5. Site LL_7 - West Lotus Lake	City of Minnetonka
		North Tributary. Site STL_17 – Purgatory	
		Creek/Staring Lake Parkway. These stations	
		were placed to collect more storm event	
		nutrient and flow data to assess/confirm	
		upstream loading for the proposed upcoming	
		project sites.	
		The Purgatory Creek Recreational Area appears	
		to have had a partial fish kill this month. This	
		minor kill was due to stress associated with low	
		water levels, rapidly rising temperatures, and	
		columnaris bacteria. Field data was collected for the MNDNR Score	
		Your Shoreline Assessment and the Erosion	
		Intensity Worksheet for Lake Lucy, Lake Ann,	
		Lake Susan, and Lotus Lake. Staff will complete	
		the scoring via desktop review and GIS.	
		Staff have been visiting lake level sensors	
		monthly to download data and ensure they are	
		working correctly. The Lake McCoy radar unit	
		was reinstalled this month as water levels	
		receded to the point that the unit was not in	
		the water. Staff also were able to assess the	
		accuracy/precision of the historical	
		benchmarks used to set lake level sensors	
		every year with the District's Trimble survey	

		equipment. Staff will complete a workup and work with the DNR to correct some of the discrepancies. Staff may also have some benchmarks surveyed if large discrepancies exist.  The Creek Restoration Action Strategy and Bank Pin database has been updated.	
District Hydrology and Hydraulics Model	Coordinate maintenance of Hydrology and Hydraulics Model. Coordinate model update with LGUs if additional information is collected. Partner and implement with the City of Bloomington on Flood Evaluation and Water Quality Feasibility.	District Staff, Barr Engineering, and Eden Prairie will be updating the District's stormwater model for both Purgatory Creek and Riley Creek. District staff have installed and checked monthly, monitoring equipment in the Upper Purgatory Creek Recreational Area, Bren Pond, Eden Lake, and three additional ponds. Three stream units were also installed on Purgatory Creek. This data will be used for model validation.	City of Bloomington City of Minnetonka City of Eden Prairie City of Deephaven City of Shorewood.
Education and Outreach	Implement Education & Outreach Plan, review at year end.  Manage partnership activities with other organizations.  Coordinate Public Engagement with District projects.	Staff Bakkum continues to receive inquiries via the District website "Contact Us" form.  Staff Mahon and Staff Forbes met with Stan Tekiela to discuss future steps of our partnership with the Staring Lake Outdoor Center.  Staff Mahon is in contact with Rob Schlegal to develop curriculum to go along with the St Hubert Project.  Staff Mahon is updating the website page for teachers to open requests for classroom visits.  Staff Mahon is putting together learning topics to add to the website.  Staff Mahon has begun planning out the 2021 Cycle the Creek event along Purgatory Creek.  Staff Mahon, Staff Forbes, and Interim Administrator Jeffery are developing postcards to mail out to lake shore property owners.  Staff Forbes is coordinating with HDR and holding internal meetings to move website	Adopt a drain: City of Eden Prairie, City of Minnetonka, City of Bloomington, City of Eden Prairie Hamline University, Nine Mile Creek Watershed District, MPCA, Fortin Consulting  City of Chanhassen

		redevelopment forward. Staff Forbes has developed a website map as well as content prioritization to create a more user friendly and intuitive website.  Interim Administrator Jeffery, Staff Forbes, and Staff Mahon met with City of Chanhassen staff to discuss opportunities for collaboration at the city's new preserve property on the west side of Lake Ann.  Staff Forbes is updating waterbody fact sheets with 2020 data.	
Groundwater Conservation	Work with other LGUs to monitor, assess, and identify gaps. Engage with the Technical Advisory Committee to identify potential projects. Develop a water conservation program (look at Woodbury model).	The CAC has passed a motion requesting that the Board of Managers direct staff to begin inventorying springs and seeps in the District and populate the DNR Spring and Seep Inventory Database.  With the hire of Staff Mahon and Staff Forbes it is anticipated that the District will begin work on this initiative again.	Metropolitan Council City of Eden Prairie City of Shorewood City of Bloomington City of Minnetonka City of Chanhassen
Lake Vegetation Management	Work with the University of Minnesota or Aquatic Plant Biologist, Cities of Chanhassen and Eden Prairie, lake associations, and residents as well as the Minnesota Department of Natural Resources on potential treatment. Implement herbicide treatment as needed.  Secure DNR permits and contracts with herbicide applicators.  Schedule regularly scheduled point intercept surveys.  Work with Three Rivers Park District for Hyland Lake.	The City of Eden Prairie will be conducting vegetation harvesting this year on Red Rock and Mitchell. Harvesting will occur for mainly navigational channels and should not impact the plant community at this point in the year.  Spring herbicide (Diquat) applications were completed. Below is a list of what was treated:  • CLP - Red Rock - 13.04 acres  • CLP - Mitchell - 12.8 acres  • CLP/EWM - Lotus – 22.8 acres  • CLP - Riley - 22.3 acres  • CLP - Susan - 8.64 acres  Point Intercept Vegetation Surveys are currently being conducted on:  • Red Rock  • Staring	City of Eden Prairie City of Chanhassen University of Minnesota MNDNR

		<ul><li>Riley</li><li>Idlewild</li><li>McCoy</li></ul>	
Opportunity Projects	Assess potential projects as they are presented to the District.	Interim Administrator Jeffery, Staff Forbes, and Staff Mahon met with the Chanhassen City Administrator and Chanhassen Parks and Recreation Director to identify future efforts to align goals and collaborate on projects.  St Hubert project will begin construction by mid-July.	Chanhassen St Hubert School
Total Maximum Daily Load	Continue working with MinnesotaPollution Control Agency on theWatershed Restoration and Protection Strategies (WRAPS). Engage the Technical Advisory Committee.	No new updates	МРСА
Repair and Maintenance Grant	Develop and formalize grant program.	Interim Administrator Jeffery and Engineer Sobiech have begun preliminary conversations regarding how this might be applied to the District's existing facilities.	
University of Minnesota	Review and monitor progress on University of Minnesota grant.  Support Dr John Gulliver and Dr Ray Newman research and coordinatewith local partners.  Keep the manager abreast to progress inthe research.  Identify next management steps.	Along with completing an additional year of monitoring on the iron filing ponds, the U of MN has a new project funded by the Local Road Research Board to study wetlands (historic/converted to pond) and they will be conducting in situ monitoring and laboratory studies with sediment cores on a pond in Shorewood and Chanhassen.	Stormwater ponds partners: Bloomington, Chanhassen, Eden Prairie, Minnetonka, Shorewood, U of MN,

Watershed Plan	Review and identify needs for amendments.	No changes	
Wetland Conservation Act (WCA)	Administer WCA within the Cities of Shorewood and Deephaven. Represent the District on Technical Evaluation Panel throughout the District.	No WCA applications have been received in Deephaven. No WCA applications have been received in Shorewood.	City of Shorewood City of Deephaven City of Chanhassen City of Eden Prairie MCWD BWSR DNR ACOE
Wetland Management	Assess known existing wetlands, identify previously unknown wetlands, identify wetlands for potential restoration/rehabilitation and wetlands requiring additional protection.	Staff Jeffery, Staff Dickhausen and staff Nicklay continue updating the MNRAM Access database.  Staff Dickhausen and Interim Administrator Jeffery are continuing to develop biological assessment metrics of wetlands with Barr Engineering staff to supplement District MNRAM assessments.  Staff Dickhausen with minor help from Interim Administrator Jeffery submitted WCA and ACOE permit applications along with delineation reports for District projects and secured permissions.	City of ChanhassenCity of Eden Prairie Hennepin County Carver County MNDNR BWSR USFWS
Hennepin County Chloride Initiative	Phase 1: Develop a plan to target commercial and association-based sources or chloride pollution - businesses, malls, HOAs, property management companies and the private applicators that they hire. We will hire a consultant to facilitate focus groups with private applicators, as well as those that execute contracts with private applicators. These focus groups will help identify needs and barriers for our target audience. The	The HCCI education subgroup will continue discussion of the property manager communication plan at the Aug 31 meeting.	

	consultant will compile information into a plan for implementation.		
Lower Minnesota Chloride Cost-Share Program Bluff Creek One	The Lower Minnesota River Watersheds are coming together to offer cost-share grants.	Chloride Reduction cost-share grant remains open and is posted on District website and advertised through Fortin Consulting and the MPCA.	LMRWD, RBWMO, NMCWD
Water			
Bluff Creek Tributary Restoration	Implement and finalize restoration. Monitor Project.	Staff Maxwell assessed and photographed the site and observed good vegetation growth.	City of Chanhassen
Wetland Restoration at Pioneer and 101	Remove 3 properties from flood zone, restore a minimum 7 acres and as many as 16 acres of wetlands, connect public with resources, reduction of volume, rate, pollution loads to Bluff Creek.	The City of Chanhassen approved the District's delineation and WCA Joint Application for noloss activities at the Pioneer Trail wetland restoration site.  Interim Administrator Jeffery is working with Carver County Recorder and Counselor Welch to address 0.08' discrepancy in property description for the most westerly property.	City of Chanhassen MN DNR Carver County
Riley Creek One Water			
Lake Riley Alum	Continuing to monitor the Lake.	Coring will occur in the fall of 2021 to assess the effectiveness of the alum application. Summer monitoring will continue.	

Lake Susan Improvement Phase 2	Complete final site stabilization and spring start up. Finalize and implement E and O for the project. Monitor project.	There have been issues with the priming of the iron sand filter system which has led to gaps where the system is not online. District Administrator Jeffery and Engineer Sobiech are working with the Contractor (Peterson) to address this issue moving forward. An Enviro DIY station has been placed in the unit to better assess when the unit is running.	City of Chanhassen Clean Water Legacy Amendment
Lake Susan Spent Lime	2021 startup and monitoring.	The unit was turned on in May and an Enviro DIY unit was placed to monitor water levels.  Samples are being collected at least once a week. The unit appears to be working well with removals over 50%.	City of Chanhassen
Lower Riley Creek Stabilization	Coordinate agreement and acquire easements if needed for the restoration of Lower Riley Creek reach D3 and E. Implement Project. Continue Public Engagement for project and develop signage of restoration.	Interim Administrator Jeffery, Water Resources Coordinator Maxwell, and staff from Eden Prairie will be walking the corridor in August prior to handing over maintenance responsibilities.	City of Eden Prairie Lower MN River Watershed District
Rice Marsh Lake Alum Treatment	Continuing to monitor the Lake.	No new updates.	City of Eden Prairie City of Chanhassen
Rice Marsh Lake Watershed Load Project 1	Conduct feasibility. Develop cooperative agreement with City of Chanhassen.	The Chanhassen City Council approved the Cooperative agreement with the District. Final plans are completed, and Interim Administrator Jeffery and Engineer Sobiech are requesting to go out for bids.	City of Chanhassen
Upper Riley Creek	Work with city to develop scope of work(in addition to stabilizing the creek can we mitigate climate change).  Conduct feasibility.  Develop cooperative agreement with the City of Chanhassen.  Order project and begin design.	Interim Administrator Jeffery is working with Counselor Welch to develop the term sheet and subsequent cooperative agreement with Chanhassen.	City of Chanhassen

Middle Riley Creek	Work with Bearpath HOA/Golf Course to develop scope of work (in addition to stabilizing the creek can we mitigate climate change and provide for an improved recreational experience). Draft feasibility report. Develop cooperative agreement with Bearpath.	Administrator Jeffery have been working with legal counsel and maintenance staff for Bearpath Golf Course to finalize cooperative agreement and property license.  Interim Administrator Jeffery is meeting with the owner of Bearpath Golf Course and Country Club to identify educational opportunities.  The City of Eden Prairie noticed the application for the project's site wetland delineation.	Bearpath Neighborhood Association. City of Eden Prairie Dept. of Natural Resources
St Hubert Water Quality Project		The rain garden and tree trench have been installed on the site. Prairie restoration is beginning.  Interim Administrator Jeffery and Staff Mahon are working with the school to develop curriculum.  Engineer Sobiech and Interim Administrator Jeffery are working to develop soil sampling protocol based upon Cornell University guidance.	CCSWCD Metropolitan Council City of Chanhassen
Purgatory Creek One Water			
PCRA Berm		Wenck/Stantec is to prepare a quote for construction administration so Interim Administrator Jeffery and Eden Prairie staff can meet to discuss cost sharing.	City of Eden Prairie MN DNR
Duck Lake Water Quality Project	Work with the City to implementneighborhood BMP. Identify neighborhood BMP to helpimprove water resources to DuckLake. Implement neighborhood BMPs.	No Change	City of Eden Prairie

Lotus Lake – Internal Load Control	Continuing monitoring the lake. Plan second alum dose application.	In 2021, staff added an additional phosphorus monitoring location on Lotus Lake in the east bay. This will allow staff to better assess the alum treatment effectiveness across Lotus Lake and better apply alum in the second application.	
Scenic Heights	Continue implementing restorationeffort. Work with the City of Minnetonka and Minnetonka School District on Public Engagement for project as well as signage.	No change	Minnetonka Public School District City of Minnetonka Hennepin County
Silver Lake Restoration	Order project.  Design Project.  Work with the City of Chanhassen forDesign, cooperative agreement and Implementation.	Molnau Trucking LLC will begin work in August.	City of Chanhassen
Professional Development	<ul> <li>Interim Administrator Jeffery has begun annual reviews with the staff and will be looking to identify educational and other professional development opportunities.</li> </ul>		



#### Memorandum

To: Riley-Purgatory-Bluff Creek Watershed District Board of Managers and District Administrator

**From:** Barr Engineering Co.

Subject: Engineer's Report Summarizing July 2021 Activities for August 4, 2021, Board Meeting

**Date:** July 29, 2021

The purpose of this memorandum is to provide the Riley-Purgatory-Bluff Creek Watershed District (RPBCWD) Board of Managers and the District Administrator with a summary of the activities performed by Barr Engineering Co., serving in the role of District Engineer, during July 2021.

#### **General Services**

- a. Participated in a July 13<sup>th</sup> meeting with Interim Administrator Jeffery and staff Bakkum to discuss 2022 activities and continue developing the 2022 budget and levy estimates, including back-up breakout summaries.
- b. Populated 2022 budget spreadsheet with back-up breakout summaries for most line items in the 2022 draft budget, including descriptions, costs, and timelines.
- c. Continued working with Counsel Smith and Interim Administrator Jeffery to revise the draft cooperative agreement with Bearpath Golf and Country Club and HOA access license for the Middle Riley Creek project, including suggested text additions/revisions and virtual meetings on July 9<sup>th</sup> & 20<sup>th</sup>.
- d. Participated in a July 16<sup>th</sup> pre-bid meeting at Bearpath Golf and Country Club to discuss the project with potential bidders.
- e. Met virtually with Bearpath Golf and Country Club on July 19<sup>th</sup> to discuss potential education materials and buffer signage for the Middle Riley Creek project.
- f. Participated in a July 26<sup>th</sup> pre-bid meeting at Pioneer Wetland site to discuss the project with potential bidders.
- g. Participated in a July 28<sup>th</sup> meeting with President Ward, interim Administrator Jeffery, and Counsel Smith to discuss upcoming August 4<sup>th</sup> Agenda.
- h. Participated July 7<sup>th</sup> workshop on the draft 2022 budget.
- i. Participated in the July 7<sup>th</sup> regular Board of Managers meeting.
- j. Prepared Engineer's Report for engineering services performed during July 2021.
- k. Miscellaneous discussions and coordination with Interim Administrator Jeffery about the 2022 budget process, upcoming budget workshop, regulatory program, and upcoming Board meeting agenda.

To: Riley-Purgatory-Bluff Creek Watershed District Board of Managers and District Administrator

From: Barr Engineering Co.

Subject: Engineer's Report Summarizing July 2021 Activities for August 4, 2021, Board Meeting

**Date:** July 29, 2021

Page: 2

#### **Permitting Program**

a. Permit 2020-029: CorTrust Bank – This project proposes reconstruction of the CorTrust bank building parking lot constructed in the 1990s located in Minnetonka, MN. The project will restore the parking lot to the intended grade and improve storm sewer drainage to an existing storm water pond on the east side of the site. The proposed project triggers RPBCWD's floodplain Management and Drainage Alterations, erosion prevention and sediment control, wetland and creek buffers, and storm water management rules. Participated in a July 14<sup>th</sup> virtual meeting with the applicant to discuss potential avenues forward given the Board's denial of floodplain variance, approval of buffer variance, and conditional approval of the permit in July 2020. Discussed the potential for the applicant to discuss the project with the Board at a work session.

- b. Permit 2020-060: Christian Brothers Automotive— This project proposed construction of an auto care center and associated parking areas on Crossroads Boulevard in Chanhassen, MN. A subsurface stormwater management facility, iron enhanced sand filter, hydrodynamic separator, Bayfilter filtration device, and rainwater harvest and reuse are proposed to provide volume control, water quality, and rate control. The project triggers the erosion prevention and sediment control rule and the stormwater management rule. Informed the applicant of the Board's conditional approval and worked with the applicant on the draft maintenance declaration.
- c. Permit 2021-011: Flying Cloud Commons— RPBCWD permit 2021-066 (Castle Ridge Redevelopment) authorized the demolition of an existing apartment building and assisted living facility to construct a new senior living facility (Phase 1) and five-story apartment (Phase 2) on the 19.5-acre site located near the intersection of Flying Cloud Drive and Prairie Center Drive. Flying Cloud Commons is Phase 3 of the 19.5-acre Castle Ridge Redevelopment project, thus the proposed work under permit application 2021-011 will be analyzed as part of a common scheme of development with for purposes of determining stormwater-management requirements. A combination of proposed infiltration basin and two underground infiltration systems to provide storm water quantity, volume, and quality control. The proposed project triggers RPBCWD's erosion prevention and sediment control, wetland and creek buffers, and stormwater management rules. Reviewed the revised submittal materials and provided comments on July 15th. Participated in a conference call on July 22nd to discuss the implications of the common scheme of develop and slow infiltration challenges discovered during Phase 1 construction activities.
- d. Permit 2021-012: Noble Hill— The applicant is planning a low-density residential development consisting of 50 single-family homes on a 32-acre site in Eden Prairie, Minnesota. The site contains large varying slopes including steep slopes within a high-risk erosion area as delineated by the District and most of the site discharges to a wetland which abuts Riley Creek on the western border of the site. The proposed development of 50 single-family homes will include construction of associated streets, underground utilities, and stormwater features. Three infiltration basins and one sediment basin are proposed to provide stormwater quantity, volume, and quality control. The proposed project triggers RPBCWD's erosion prevention and sediment control, wetland and creek buffers, and stormwater management rules. Responded to questions from developer's consultants (Braun Intertec and Alliant) about stability scope of work and interior flows/erosion mitigation measures.

From: Barr Engineering Co.

Subject: Engineer's Report Summarizing July 2021 Activities for August 4, 2021, Board Meeting

Date: July 29, 2021

Page: 3

Received developer's stability analysis on July 22<sup>nd</sup>, reviewed materials, meet with developer's consultants on July 28<sup>th</sup> & 29<sup>th</sup>, developed a memorandum to the Board summarizing Barr's review and revised the permit report for the Board's further consideration.

- e. Permit 2021-015: Groveland Street Reconstruction— The City of Minnetonka is proposing a linear reconstruction project within the Groveland Neighborhood of Minnetonka, MN. The portions of Groveland School Road and Lowell Street within RPBCWD will construct 34,700 square feet (SF) of reconstructed impervious area and 1,400 SF of new impervious area. The proposed project triggers RPBCWD's erosion prevention and sediment control, and stormwater management rules. Notified applicant of RPBCWD's conditional approval.
- f. Permit 2021-017: Middle Riley Creek Stabilization— The project will involve the stabilization of two segments or Riley Creek upstream of Lake Riley; a southern reach between the Hole #16 fairway and green, approximately 580 feet in length feet and a northern reach west of the Hole #13 tee box, a length of approximately 390 feet. To accommodate the creek stabilization, Bearpath Country Club will elevate hole #13 tee boxes, moving them to the east, and remove a portion of the existing impervious trail and improve hole #12 green area. The project includes realigning the existing creek channel, grading to reconnect the creek with its floodplain, installation of rock riffles, cross vanes, and J-hook vanes within the channel at key locations to provide grade control and reduce the potential of further erosion. The proposed project triggers RPBCWD's floodplain management, erosion prevention and sediment control, wetland and creek buffers, shoreline and streambank stabilization, waterbody crossings, and variance rules. Reviewed application materials, drafted permit report and variance summaries and addressed legal counsel review comments on the draft permit report. Revised permit report to include additional educational information to offset buffer sign variance for consideration at the August 4th Board of Managers meeting.
- g. Permit 2021-030 Johnson Ridge (Bennett Development)- The project proposes to develop a 2.1-acre site into 6 single family home lots in Eden Prairie, MN. The proposed project triggers RPBCWD's erosion prevention and sediment control, and stormwater management rules. The applicant is proposing three infiltration basins to provide water quality treatment, rate control, and volume abstraction. Worked with Interim Administrator Jeffry to extend the permit review timeline 60 days. Reviewed submittal materials and provided review comments to the applicant on June 29th. Reviewed Revised submittal received on July 6th and provided comments on July 12th. Participated in a July 28th call with the developer's engineer to discuss the application of the low floor criteria to existing structures adjacent to the proposed stormwater facilities. Developed permit report for consideration at the August 4th Board of Managers meeting.
- h. Permit 2021-038 Burger King- The project proposes to reconstruct a Burger King at the intersection of Eden Prairie Road and Highway 5. The proposed project triggers RPBCWD's erosion prevention and sediment control and stormwater management rules. Provided applicant MNRAM information developed by RPBCWD for the downstream wetlands.
- i. Permit 2021-046: Crossroads at Chanhassen: The project proposes construction of a retail building and associated onsite parking areas at 8971 Crossroads Boulevard in Chanhassen. The proposed project triggers RPBCWD's erosion prevention and sediment control and stormwater management rules. The permit fee was received by RPBCWD on June 24<sup>th</sup> and review comments were sent to the applicant on July 8<sup>th</sup>. The original submittal was

From: Barr Engineering Co.

Subject: Engineer's Report Summarizing July 2021 Activities for August 4, 2021, Board Meeting

Date: July 29, 2021

Page: 4

considered incomplete because the following were not included in the submittals: stormwater models in native electronic format, erosion control details, snowmelt modeling stormwater BMP details, and the engineer's opinion of probable cost.

- j. Permit 2021-048: Vogel Shoreline: The project proposes stabilization of 103 feet of shoreline and the installation of a sand blanket along Lake Riley at 9641 Meadowlark Lane in Chanhassen. The proposed project triggers RPBCWD's floodplain management, erosion prevention and sediment control, wetland and creek buffers, and shoreline streambank stabilization rules. The permit fee for this application was received on June 30<sup>th</sup> and review comments were sent to the applicant on July 5<sup>th</sup>. The submittal is considered incomplete because the following were not included in the submittals: erosion intensity worksheet, cut/fill estimates below the 100-year floodplain, wetland delineation data, and sand blanket details. Discussed the review comments with the applicant designer on July 22<sup>nd</sup>.
- k. *Permit 2021-049: Foxford Shoreline:* The project proposes maintenance of stabilization measures along of 300 feet of shoreline and the installation of a sand blanket along Lake Riley at 9500 Foxford Road in Chanhassen. The proposed project triggers RPBCWD's floodplain management, erosion prevention and sediment control, and shoreline streambank stabilization rules. Review comments were sent to the applicant on July 5<sup>th</sup>. The submittal is considered incomplete because the following were not included in the submittals: information to determine cut/fill estimates below the 100-year floodplain and sand blanket details. Discussed the review comments with the applicant designer on July 22<sup>nd</sup>.
- I. Permit 2021-051: Eagle Bluff: The project proposes a lot split and construction of a single-family home resulting in 0.47 acres of land-disturbing activity and an increase in imperviousness of the site of 54%. The project proposes construction of an infiltration basin to provide stormwater quantity, volume, and rate quality control. The proposed project triggers RPBCWD's erosion prevention and sediment control, wetland and creek buffer, and stormwater management rules. The application was considered incomplete because the permit fee had not been received by the District, no soil borings were included in the submittal, and evaluation of the wetland protection criteria in the stormwater rule was incomplete. The permit fee was received on July 21st. The original submittal was considered incomplete. Discussed review comments and potential design revisions needed to fully address review comments.
- m. *Permit 2021-054: Morimoto City Homes:* The project proposes to develop a 2.8-acre site into 4 new townhome buildings and associated parking along Hennepin Town Road just south of Anderson Lakes Parkway in Eden Prairie, MN. This is a duplicate submittal with application 2021-028. Because the fee was provided in association with permit 2021-054, this permit number will be used for the Morimoto City Home application. The proposed project triggers RPBCWD's erosion prevention and sediment control, wetland buffers, and stormwater management rules. Participated in a June 1<sup>st</sup> virtual meeting with the applicant engineer to answer questions about review comments. Discussed the application of the wetland protection criteria to this project with Interim Administrator Jeffery and Counsel Welch. Reviewed revised submittal and provided comments on July 7<sup>th</sup>. Participated in virtual meetings on July 12<sup>th</sup> and July 22<sup>nd</sup> with the applicant's engineer to discuss review comments with a focus on the wetland protection criteria in the stormwater rule.

From: Barr Engineering Co.

Subject: Engineer's Report Summarizing July 2021 Activities for August 4, 2021, Board Meeting

**Date:** July 29, 2021

Page: 5

n. Permit 2021-055: Prop Inc: The project proposes to reconstruct the entire parking lot resulting in 0.7 acres of fully redeveloped impervious area. The project proposes construction of an infiltration basin to provide stormwater quantity, volume, and rate quality control. The proposed project triggers RPBCWD's erosion prevention and sediment control and stormwater management rules. Reviewed submittal materials and provided review comments to the applicant on June 29<sup>th</sup>. The original submittal was considered incomplete. Discussed review comments and potential design revisions needed to fully address review comments. Reviewed revised submittal received on July 21<sup>st</sup> and developed permit report for consideration at the August 4<sup>th</sup> Board of Managers meeting.

- o. Permit 2021-057 Rice Marsh Lake Water Quality Project- The project proposes the construction of an underground stormwater treatment filtration system and a rainwater garden, as well as restoration with amended soils and native vegetation. The proposed project triggers RPBCWD's erosion prevention and sediment control rule. Because the land-disturbing activities do not involve the creation of new impervious surface or grading that materially alters stormwater flow at a site boundary (Subsection 2.2e) and the reconstruction of existing impervious trail is bordered downgradient by a pervious surface (Subsection 2.2d), the project is exempt from the requirements set forth by RPBCWD's Stormwater Management rule (Rule J, Subsection 2.1b) for all disturbed land-surface. Draft a review report for Interim Administrator Jeffery's consideration.
- p. Permit 2021-061: Goddard School Addition: The project proposes to construct of new sidewalk, parking lot, play areas, retaining walls, and an underground stormwater management. The proposed project triggers RPBCWD's erosion prevention and sediment control and stormwater management rules. Reviewed July 19th submittal materials and provided review comments to the applicant. The original submittal was considered incomplete because stormwater models were not provided in native electronic format and geotechnical report does not contain infiltration testing information.
- q. Miscellaneous preapplication calls from applicant with questions about rule applicability and criteria.
- r. Miscellaneous conversations with Interim Administrator Jeffery about rules, permit database status, which permits will be reviewed by staff versus Barr, and rule application.

#### **Wetland Management Program Assistance**

- a. Assisted incorporating Rapid Floristic Quality Assessment (FQA) methodology with full vegetation list in District's MNRAM assessments:
- Participated in virtual meetings with staff Dickhausen discussing FQA spreadsheet and MNRAM and data management.
- c. Reviewed MNRAM database and District geodatabase to identify wetland polygon numbers used to link data.

#### Data Management/Sampling/Equipment Assistance

a. Prepared, loaded, and verified RMB laboratory (RMB) reports.

From: Barr Engineering Co.

Subject: Engineer's Report Summarizing July 2021 Activities for August 4, 2021, Board Meeting

**Date:** July 29, 2021

Page: 6

- b. Prepared field data collected with the Survey123 mobile application for the Lakes monitoring program.
- c. Worked with RMB labs to correct electronic data deliverables (EDD).
- d. Submitted relevant 2020 creek and lake data to the MPCA in the agencies data specific format.

#### **Task Order 6: WOMP Station Monitoring**

### Purgatory Creek Monitoring Station at Pioneer Trail

- a. Download and review data.
- b. File management lab sheets.

#### Purgatory Creek Monitoring Station at Valley View Rd

- a. Download and review data.
- b. Storm event sampling.
- c. File management lab sheets.
- d. Review and approve MCES lab invoice from gtr.1.

#### Task Order 24B: Silver Lake Water Quality Improvement Project

- a. Conduct a preconstruction meeting on July 19th.
- b. Coordination with contractor (Molnau) regarding submittals, including review of two submittal received to date.
- c. Contractor anticipates starting construction August 9th or 16th.

#### Task Order 25: Duck Lake Watershed Rainwater Gardens

- Inspected work completed by the contractor for year-one establishment activities and warrantied plant replacements. The raingarden inlets were clean, and plantings were growing well.
- b. Communicated with the contractor regarding the contractual requirements for year-two establishment activities and property owner training.



Raingarden at 17309 Duck Lake Trail



Raingarden at 17040 South Shore Lane

From: Barr Engineering Co.

Subject: Engineer's Report Summarizing July 2021 Activities for August 4, 2021, Board Meeting

**Date:** July 29, 2021

Page: 7

#### Task Order 28B: Rice Marsh Lake (RM\_12a) Water Quality Improvement Project

a. Finalized the project specifications in response to District legal counsel comments and submitted the Ad for Bid for publishing on July 8, 2021, and the bid package was uploaded to QuestCDN on July 9, 2021.

- b. Conducted bid opening on July 29<sup>th</sup> and developed summary memo for the Board's consideration to award the project at the August 4<sup>th</sup> meeting.
- c. Met virtually with Interim Administrator Jeffery and Counsel Welsh on July 28<sup>th</sup> to review and discuss potential enhancements to the cooperative agreement with the City of Chanhassen.

d.

- e. Coordinating with the City of Chanhassen's street improvement project involving work along Dakota Lane. The city's work will occur before the construction of the District's project.
- f. Received authorization from Interim Administrator Jeffery to further assist the city with the review of shop drawings of project elements the City is responsible for constructing

#### Task Order 29B: Middle Riley Creek (Reach R3) Stabilization Project Design

- a. Finalized construction drawing in response to revised construction access.
- b. Finalized the project specifications in response to District legal counsel comments and submitted the Ad for Bid for publishing on July 8, 2021 and the bid package was uploaded to QuestCDN on July 8, 2021.
- c. A pre-bid meeting was held on site July 16<sup>th</sup>, 2021. Attendees included prospective bidders from 11 companies (Veit, RES Great Lakes, Sunram Construction, Inc., Urban Companies, MNL, Native Resource Preservation, Rachel Contracting, Kevitt Companies, Lametti & Sons, Prairie Restoration, Inc.), representatives from Bearpath.
- d. Conducted bid opening on July 28<sup>th</sup> and developed summary memo for the Board's consideration to award the project at the August 4<sup>th</sup> meeting.
- e. Received the State Historical Preservation Office (SHPO) review and analyzed the areas listed near the project sites. It appeared that there are no archeological sites in the vicinity of the proposed project areas.
- f. Responded to permitting comments from the USACE, including providing the SHPO data review.
- g. Golf Course construction is slated for September 2021, with the goal of finishing the north area stream work by September 24, 2021 the south area stream work by November 15, 2021, and the tee areas by October 1st, 2021, with final completion no later than May 15, 2022.

#### Task Order 30B: Pioneer Trail Wetland Restoration Project

a. Finalized the project specifications in response to District legal counsel comments and submitted the Ad for Bid for publishing on July 8, 2021 and the bid package was uploaded to QuestCDN on July 8, 2021.

From: Barr Engineering Co.

Subject: Engineer's Report Summarizing July 2021 Activities for August 4, 2021, Board Meeting

**Date:** July 29, 2021

Page: 8

b. A pre-bid meeting was held on site July 26<sup>th</sup>. Attendees included prospective bidders from 9 companies (RES Great Lakes, Davey Resource Group, Veit & Company, Nature Resource Preservation, Prairie Restoration, Minnesota Native Landscapes, Sunram Construction Inc, G F Jedlicki Inc, and Urban Companies).

- c. Conducted bid opening on July 29<sup>th</sup> and developed summary memo for the Board's consideration to award the project at the August 4<sup>th</sup> meeting.
- d. Barr has expended 92% the authorized engineering budget during the design, permitting and bidding phase of the project and will be requesting additional funding for the construction administration services. With the project requiring extensive vegetation management and monitoring, the construction documents require the contractor to provide three year of vegetation establishment, thus resulting in additional engineering/landscape architect support that was not included in the original authorization. In addition, Barr staff provided additional support to RPBCWD staff during the wetland permitting process, including but not limited to providing a template wetland delineation report and reviewing the staff developed wetland delineation report. the project was anticipated. The project timeline to start construction was also extended from 2020 to 2021.

#### Task Order 032A: Upper Riley Creek Ecological Enhancement Plan

a. This project is complete and finished \$5,484 below the authorized budget.

#### Task Order 033: Wetland Assessment - Phase 1

- a. Continued drafting methodologies to support the framework including Floristic Quality Assessment methodologies.
- b. Performed GIS analysis to identify scoring for the primary, secondary, and ancillary wetland habitats for four wildlife guilds (forest, shrub, open water, and shallow marsh) in the surrounding Mitchell Lake area for wetland restoration prioritization
- c. Reviewed of Wisconsin Wetlands By Design to potentially incorporate fish, reptile, and amphibian habitat into the model
- d. Review P8 modeling conducted for the Mitchell Lake area and how to incorporate results into the framework. Continued drafting Phase 1 report to define ecosystem services and describe methodology for assessing each service.

#### Task Order 035: Eden Prairie Stormwater Model Update and Flood-Risk Area Prioritization

- a. Submitted updated watershed divides to City of Eden Prairie for review. City staff will review the divides and verify that the level of detail is consistent with divides the City has developed for their water quality model and that there is adequate resolution in locations that will be used for model validation. The City's review of divides will continue through mid-August.
- b. Staff continued adding resolution to the storm sewer system in the model. Additional details for the storm sewer system and overland flow paths are required to connect the updated subwatershed divides to the existing model. Staff are using the City of Eden Prairie's GIS

From: Barr Engineering Co.

Subject: Engineer's Report Summarizing July 2021 Activities for August 4, 2021, Board Meeting

**Date:** July 29, 2021

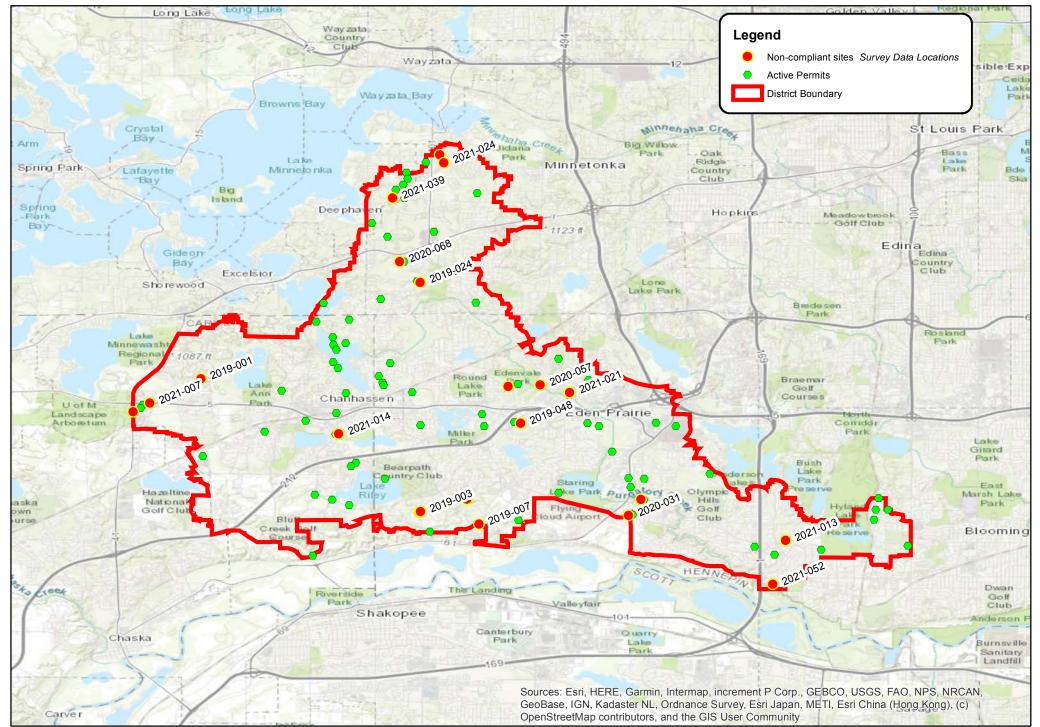
Page: 9

files to populate model input parameters such as pipe inverts, shape, and length. Staff will work on adding resolution and updating model parameters with available information through the end of August.

- c. At the end of August, staff will prepare a data request for Eden Prairie. The data request will include locations of pipes, manholes, or pond outlet structures where information is missing or wasn't included in the City's GIS files. Locations will be reviewed with City staff to determine if as-built drawings are available or if survey data needs to be collected. If survey information is needed, it is anticipated that survey would be complete in September and October.
- d. The schedule for this task order extends through 2022. In 2021 work will focus on updating the District's stormwater models for Riley Creek and Purgatory Creek to include additional detail within Eden Prairie. Currently staff are working on adding resolution to the storm sewer system. This task will continue through the summer. This fall work will shift to calculating hydrologic parameters, available floodplain storage volume, and debugging the updated models. In 2022, work will include model validation, simulation of design events, inundation mapping, identification and prioritization of flood prone areas, and documentation.

#### Task Order 036A: Bluff Creek Reach 5 Concept Design

- Reviewed data provided by the District related to water quality. This data along with samples
  collected and tested for phosphorus levels will help define an estimate of phosphorus loading.
- b. Defined a variety of concept ideas based on information collected during the site visit in June. These are being compiled into the feasibility assessment report.
- c. Began developing feasibility assessment report.





	Inspection								
Permit #	Date	Precip Perimeter Contro	Permiter Control Notes	Inlet Protection	Inlet Protection Notes	Entrance	Stabilized Entrance Notes	Tracking	Tracking Notes
					Missing catch basin protection, spoke with city				
2021-035	7/2/2021	1 0 Compliant		Non Compliant	water engineer Patrick who will direct crew to insta	all N/Δ		Compliant	
2019-048	7/2/2021		Silt fence repairs needed, see photos	Compliant	water engineer rather who will alleet erew to made	Compliant		Non Compliant	Tracking on parking lot and road
	., _,								
2019-043	7/2/2021	1 0 Non_Compliant	See photos, missing or damage in several locations	Compliant		Non_Compliant	Lot 6 no stabilized entrance	Non_Compliant	Sediment on Valley Rd at lot 6
					1 removed and none replaced, 1 missing protection	า	Equipment entering Dell Dr between lots 1 and 2		
2019-003	7/7/2021	1 0.71 Non_Compliant	Missing or damaged in places	Non_Compliant	for curb cut	Non_Compliant	with no stabilized entrance	Non_Compliant	Heavy tracking. See photos.
2021-007	7/8/2021		Silt fence needs repairs at TH 41 and MN 5	Compliant		Compliant		Compliant	
2021-007	7/8/2021	1 0 Non_Compliant	Silt fence breached in area of Century Blvd	Compliant		Compliant		Compliant	
			Silt fence needs repairs in two locations near						
2019-001	7/8/2021		wetlands, see photos	Compliant		Compliant		Compliant	
2020-008	7/8/2021		Catchbasin silt fence	Non_Compliant	Unprotected inlet	Non_Compliant	Allowing tracking	Non_Compliant	Tracking on street
2020-057	7/8/2021	<del></del>	Bio roll on west side filled with sediment	Compliant		Compliant		Non_Compliant	Sediment on paved trail
2020-068	7/9/2021		Breach near catch basin	Non_Compliant	Unprotected catch basins in parking lot	Non_Compliant	Not present	Non_Compliant	Sediment in upper parking lot staging area
2021-052	7/15/2021	<del>-</del> -	Silt fence not dug in, concrete debris on fence	N/A		Non_Compliant	None present	Non_Compliant	Sediment accumulation on street
2021-013 2020-031	7/15/2021 7/16/2021		Dirt piled on biolog	Compliant		N/A		Non_Compliant	Tracking on street
2020-031	7/10/2021	1 0.33 Non_Compliant	Perimeter controls missing or damaged multiple	Non_Compliant		Non_Compliant		Non_Compliant	
2019-007	7/16/2021	1 0.33 Non Compliant	places, see photos	Compliant		Compliant		Compliant	
2019-007	7/10/2021		All curb controls need maintenance	Compliant		Non Compliant	Not enough/wrong type of rock	Non Compliant	Accumulation of sediment on Stirrup Ln
2013 013	7,20,2023	1 0 Hon_compliant	7 iii curb controls need maintenance	compliant		Non_compliant	Entrance at 18134 Dell Dr needs maintenance,	rton_compliant	recumulation of Scamient on Startup En
2019-003	7/20/2021	1 0 Non Compliant	Bioroll at curb needs maintenance	Non Compliant	1 silt bag out on curb	Non Compliant	allows tracking	Non Compliant	Sediment on street
2019-024	7/20/2021		Silt fence still down in several locations	Compliant		Non Compliant	Mostly dirt	Non Compliant	Sediment in basin
2021-039	7/21/2021		Down in two locations, see photos	Compliant		Compliant	,	Compliant	
				·	Bioroll moved from storm drain next to school	·		•	
2021-015	7/26/2021	1 0.14 Compliant		Non_Compliant	parking lot	Compliant		Compliant	
2021-024	7/26/2021	1 0.14 Non_Compliant	Silt fence needs repair/emptying, see photo	Compliant		Compliant		Compliant	
2021-014	7/26/2021	1 0.14 Non_Compliant	Bioroll not installed in several areas	Compliant		Compliant		Compliant	
					Catchbasins not protected at Fairway Woods				
2021-021	7/29/2021	1 0.1 Non_Compliant	Unprotected stockpiles	Non_Compliant	entrance	Compliant		Non_Compliant	Accumulation on street at Fairway Woods entrance
								_	
	Inspection								
Permit #	Date	Precip Stabilization	Stabilization Notes		t Concrete Washout Notes	Dewatering	Dewatering Notes		
2021-035	7/2/2021	·		N/A		N/A			
2019-048 2019-043	7/2/2021			N/A		N/A N/A			
2019-043	7/2/2021 7/7/2021	,	Empty lots loss than 75% yearstated	N/A Compliant		N/A N/A			
2019-003	7/7/2021		Empty lots less than75% vegetated	N/A		N/A			
2021-007	7/8/2021			N/A		Compliant			
2019-001	7/8/2021	· · · · · · · · · · · · · · · · · · ·		Compliant		Compliant			
2020-008	7/8/2021		Erosion channel at catchbasin	N/A		N/A		_	
2020-057	7/8/2021		Erosion occuring on west slope of regional trail	N/A		N/A			
	, , , , ,			,		,			
2020-068	7/9/2021	1 0 Non_Compliant	Unprotected stockpiles on pavement in staging are	3					
2024 052	7/45/2024				0 1 1 1	21/2			

N/A

N/A

N/A

Non\_Compliant without filtration

Muddy water being pumped into storm drain

Non\_Compliant Concrete washout on ground

Non\_Compliant Concrete washout on ground

Washout waste in catch basin at entrance to fairway

N/A

N/A

N/A

Non\_Compliant woods

Unstabilized soils in areas without active work,

2021-052

2021-013

2020-031

2019-007

2019-043

2019-003

2019-024

2021-039

2021-015

2021-024

2021-014

2021-021

7/15/2021

7/15/2021

7/16/2021

7/16/2021

7/20/2021

7/20/2021

7/20/2021

7/21/2021

7/26/2021

7/26/2021

7/26/2021

7/29/2021

0.33 Compliant

0 Compliant

0 Compliant

0 Compliant

0.14 Compliant

0.14 Compliant

0.14 Compliant

0.1 Compliant

0 Non\_Compliant

0.33 Non\_Compliant

0.33 Non\_Compliant erosion channels present

0 Non\_Compliant Bare soil on some inactive lots



18681 Lake Drive East Chanhassen, MN 55317 952-607-6512 www.rpbcwd.org

### Riley Purgatory Bluff Creek Watershed District Permit Application Review

**Permit No: 2021-030** 

Considered at Board of Managers Meeting: August 4, 2021

Received complete: May 6, 2021

**Applicant:** Harold Worrell, Laketown Builders **Representative:** Sathre-Bergquist, Inc, Bob Molstad

**Project:** Johnson Ridge - The project proposes the redevelopment of an existing single-family home

parcel into 6 lot, residential subdivision. Stormwater management facilities include three

infiltration basins to provide volume control, water quality, and rate control.

**Location:** 9995 Bennett Place, Eden Prairie, Minnesota 55347

**Reviewer:** Leslie DellAngelo, PE; and Scott Sobiech, PE; Barr Engineering Co.

<b>Proposed Board Action</b>						
	e permit report that follows and t	seconded adoption of the following the presentation of the matter at the August 4,				
• •	Resolved that the application for Permit 2021-030 is approved, subject to the conditions and stipulations set forth in the Recommendations section of the attached report;					
Resolved that on determination by the RPBCWD administrator that the conditions of approval of the permit have been affirmatively resolved, the RPBCWD president or administrator is authorized and directed to sign and deliver Permit 2021-030 to the applicant on behalf of RPBCWD.						
Upon vote, the resolution	ons were adopted, [VOTE	TALLY].				

#### **Applicable Rule Conformance Summary**

Rule	Issue		Conforms to RBPCWD Rules?	Comments
С	<b>Erosion Contro</b>	l Plan	See comment.	See rule-specific permit condition C1.
J	Stormwater	Rate	Yes	
	Management	Volume	See Comment	See stipulation 3
		Water Quality	Yes	
		Low Floor Elev.	See Comment	See rule-specific permit condition J1
		Maintenance	See Comment	See rule-specific permit condition J2
		Chloride Management	Yes	
		Wetland Protection	Yes	
L	Permit Fee Dep	oosit	Yes	\$3,000 deposit fee received May 6, 2021.
M	Financial Assur	ance	See Comment	The financial assurance is calculated at \$45,623.

#### **Background**

The project proposes the redevelopment of an existing 2.1-acre single-family home parcel into a residential subdivision with six lots. Stormwater management facilities include three infiltration basins to provide volume control, water quality, and rate control. The project site information is summarized in Table 1.

**Table 1. Project site information** 

Site Information	Project Area
Total Site Area (acres)	2.1
Existing Site Impervious Area (acres)	0.23
Disturbed Impervious Area (acres)	0.23 (100%)
Post Construction Site Impervious (acres)	0.88
Addition (increase) in Site Impervious Area (acres)	0.65 (>100%)
Total Disturbed Area (acres)	2.1

#### Exhibits:

- 1. Permit application received on April 21, 2021 with associated permit fee received on May 6, 2021 (RPBCWD extended the permit review period 60 days on June 24, 2021)
- 2. Project Narrative received April 21, 2021
- 3. Project Plan set dated April 19, 2021 (revised July 6, 2021)
- 4. Revised grading plan dated July 28, 2021
- 5. Stormwater Report memo dated April 19, 2021 (revised July 1, 2021)
- 6. Existing and Proposed HydroCAD Models received July 6, 2021
- 7. Review Comments dated June 29, 2021
- 8. Review Comment Applicant Responses dated July 2, 2021
- 9. Reponses to Review Comment Applicant Responses dated July 8, 2021
- 10. Geotechnical Evaluation Report dated June 18, 2021
- 11. Specifications dated March 22, 2021
- 12. Cost estimate received July 6, 2021
- 13. Certificate of Survey 9928 and 9920 Lawson Lane received July 28, 2021
- 14. Appendix J1 analysis received July 28, 2021
- 15. Bennett Place Roadway boring dated May 6, 1987 and received July 29, 2021

#### **Rule Specific Permit Conditions**

#### **Rule C: Erosion Prevention and Sediment Control**

Because the project will involve 2.1 acres of land-disturbing activities, the project must conform to the erosion prevention and sediment control requirements established in Rule C.

The erosion control plan prepared by Sathre-Bergquist, Inc includes installation of perimeter control (silt fence or sediment control logs), a stabilized rock construction entrance, inlet protection, daily inspection, staging areas, placement of a minimum of 6 inches of topsoil (at 5% organic matter), decompaction of areas compacted during construction, and retention of native topsoil onsite to the greatest extent possible. To conform to RPBCWD Rule C requirements, the following revisions are needed:

C1. The Applicant must provide the name, address and phone number of the individual who will remain liable to the District for performance under this rule and maintenance of erosion and sediment-control measures from the time the permitted activities commence until vegetative cover is established.

#### **Rule J: Stormwater Management**

Because the project will involve 2.1 acres of land-disturbing activity, the project must meet the criteria of RPBCWD's Stormwater Management rule (Rule J, Subsection 2.1). The criteria listed in Subsection 3.1 will apply to the entire site because the project will disturb more than 50% of the existing impervious surface on the parcel (Rule J, Subsection 2.3).

The applicant is proposing construction of three infiltration basins to provide the rate control, volume abstraction and water quality management. Pretreatment for runoff entering the infiltration basins is being provided by vegetative buffers and a catchbasin/manhole with sump.

#### Rate Control

In order to meet the rate control criteria listed in Subsection 3.1.a, the 2-, 10-, and 100-year post development peak runoff rates must be equal to or less than the existing discharge rates at all locations where stormwater leaves the site. The applicant used a HydroCAD hydrologic model to simulate runoff rates for pre- and post-development conditions for the 2-, 10-, and 100-year frequency storm events using a nested rainfall distribution, and a 100-year frequency, 10-day snowmelt event. The existing and proposed 2-, 10-, and 100-year frequency discharges from the site are summarized in Table 2 below. The proposed project is in conformance with RPBCWD Rule J, Subsection 3.1.a.

**Table 2. Existing and Proposed Peak Runoff Rates** 

Modeled Discharge	2-Year D (cf	_	10-Y Dischar			Year ge (cfs)		Day nelt (cfs)
Location	Ex	Prop	Ex	Prop	Ex	Prop	Ex	Prop
Northeast	1.8	0.9	2.5	2.1	3.7	3.7	0.8	0.7
Southeast	0.1	0.0	0.2	0.0	0.3	0.1	0.1	0.0
Southwest	0.8	0.6	1.1	1.1	2.0	2.0	0.2	0.2

#### **Volume Abstraction**

Subsection 3.1.b of Rule J requires the abstraction onsite of 1.1 inches of runoff from the regulated impervious surface of the site. An abstraction volume of 3,514 cubic feet is required from the 0.88 acres (38,333 square feet) of regulated impervious area. Pretreatment of runoff entering the infiltration basins is provided with vegetative buffers and a catch basin with sump to conform to Rule J, Subsection 3.1.b.1.

Four soil borings, six test pits and three double-ring infiltrometer test performed by Haugo GeoTechnical Services, LLC show that soils in the project area are primarily silty sand and poorly graded sand. Because groundwater was not observed at the soil borings or test pits performed at the proposed stormwater management facilities, groundwater is at least as deep as the bottom of the respective subsurface investigation. The subsurface investigation information summarized Table 3 shows that groundwater is at least 3 feet below the bottom of all but one of the proposed infiltration basins (Rule J, Subsection 3.1.b.2.a).

**Table 3. Groundwater Separation Analysis** 

Proposed BMP	Nearest Subsurface Investigation	Boring is within footprint?	Groundwater Elevation (feet)	BMP Bottom Elevation (feet)	Separation (feet)
Infiltration Basin 1	SB-1003	Yes	No groundwater observed at boring bottom (el 826.1)	834.0	7.9
Infiltration Basin 2	SB-1000	Yes	No groundwater observed at boring bottom (el 837.6)	844.5	6.9
Infiltration Basin 3	TP-3	No	No groundwater observed at test pit bottom (el 864.6)	857	unknown

Double-ring infiltrometer testing conducted by Haugo GeoTechnical Services, LLC measured an infiltration rate of 4.27 inches per hour (in/hr) at the proposed bottom of Infiltration Basin 1 and 2.0 in/hr at the proposed bottom of Infiltration Basin 2. The engineer concurs with the applicant's design infiltration rates of 1.6 in/hr for Infiltration Basin 1 and 1.08 in/hr for Infiltration Basin 2 based on the in-situ infiltration testing and soils at each location. Based on the soils present at Infiltration Basin 3 the engineer concurs with the applicant's use of a design infiltration rate of 1.0 in/hr. The proposed stormwater facilities provide adequate surface areas (920 SF for Basin 1, 490 SF for Basin 2, 200 SF for Basin 3) to drawdown the abstraction volumes within the required 48-hour period, thus conforming with Rule J, Subsection 3.1.b.3.

Because of existing tree and brush cover at the location of proposed Infiltration Basin 3, subsurface investigation and infiltration testing was not performed at that BMP locations and it is unclear if the soils have adequate infiltration capacity. Per Rule J, Subsection 3.1.b.2.c measured infiltration capacity of the soils at the bottom of the infiltration systems must be provided. The applicant must submit documentation verifying the infiltration capacity of the soils and that the volume control capacity is calculated using the measured infiltration rate. In addition, subsurface soil investigation is needed to verify adequate separation to groundwater (Rule J subsection 3.1.b.2). If infiltration capacity is less than needed to conform with the

volume abstraction requirement in subsection 3.1b or there is inadequate separation to groundwater, design modifications to achieve compliance with RPBCWD requirements will need to be submitted (in the form of an application for a permit modification or new permit).

The table below summarizes the volume abstraction for the site, assuming infiltration capacity of infiltration basin 3. With the conditions noted above regarding verification of subsurface conditions, the engineer concurs with the submitted information and finds that the proposed project will conform with Rule J, Subsection 3.1.b.

**Table 4. Volume Abstraction Summary** 

Required	Required Abstraction	Provided Abstraction Depth (inches)	Provided Abstraction	
Abstraction Depth	Volume		Volume	
(inches)	(cubic feet)		(cubic feet)	
1.1	3,514	1.35	4,339	

#### Water Quality Management

Subsection 3.1.c of Rule J requires the Applicant to provide volume abstraction in accordance with 3.1b or least 60 percent annual removal efficiency for total phosphorus (TP), and at least 90 percent annual removal efficiency for total suspended solids (TSS) from site runoff, and no net increase in TSS or TP loading leaving the site from existing conditions. Because the infiltration basins proposed by the applicant provides more volume abstraction than is required by 3.1b and the engineer concurs with the modeling, the engineer finds that the proposed project is in conformance with Rule J, Subsection 3.1.c.

#### Low floor Elevation

All new buildings must be constructed such that the lowest floor is at least two feet above the 100-year high-water elevation or one foot above the emergency overflow of a stormwater-management facility according to Rule J, Subsection 3.6a. In addition, a stormwater-management facility must be constructed at an elevation that ensures that no adjacent habitable building will be brought into noncompliance with this requirement according to Rule J, Subsection 3.6b. The low floor elevation of the proposed subdivision is summarized below and shows proposed project is in conformance with Rule J, Subsection 3.6a.

**Table 5. Low Floor Summary** 

Lot Riparian to Stormwater Facility	Low Floor Elevation of Building (feet)	Adjacent Infiltration Basin	100-year Event Flood Elevation of Adjacent Stormwater Facility (feet)	Freeboard to 100- year Event (feet)	Provided Distance Between Building and Adjacent Stormwater Feature (feet)	Required Separation to Groundwater based on Appendix J, Plot 6 (feet)	Provided Separation to Groundwater (feet)
Lot 1	843.7	1	838.5	5.2	NA	NA	NA
11180 Jackson Dr	816 <sup>1</sup>	1	838.5	-22.5	105	0.31	Unknown
Lot 6	856.6	2	848.8	7.8	NA	NA	NA
9928 Lawson La	851.7	2	848.8	2.9	NA	NA	NA
Lot 4	862.1	3	858.5	3.6	NA	NA	NA
11068 Jackson Dr	821 <sup>1</sup>	3	858.5	-37.5	104	0.11	Unknown

<sup>&</sup>lt;sup>1</sup>Estimated using topography and approximate basement depths from Google Street View.

Infiltration Basins 1 and 3 will be constructed adjacent to 11180 Jackson Drive and 11068 Jackson Drive, respectively. While the existing structures on these adjacent parcels are approximately 100 feet from the proposed infiltration basin, the structures are at significantly lower elevations than the proposed flood elevations in the basins. The applicant submitted an analysis using appendix J1 to determine the allowable separation to groundwater. Because appendix J1 requires information about the groundwater elevation adjacent to the existing structures as well as the low floor elevations the applicant provided a soil boring collected in 1987 along Bennett Place. No groundwater was observed in the15-foot deep boring suggesting groundwater is at elevation 821 or lower. Because this elevation is likely above the low floor at 11180 Jackson Drive based on the best available topography data, additional subsurface investigation is needed. Because the current seasonally high groundwater level and the low floor elevations at 11180 Jackson Drive and 11068 Jackson Drive are unknown, the following revisions are needed to conform to RPBCWD Rule J, subsection 3.6.b requirements,:

J1. The applicant must submit supporting documentation demonstrating there is adequate separation to groundwater to achieve the low floor criteria for the adjacent structures at 11180 Jackson Drive and 11068 Jackson Drive. This will require the determination of the low floor elevations and additional subsurface investigation along Jackson Drive to determine the groundwater elevation and complete the Appendix J1 analysis. If inadequate separation is provided to conform with the low floor requirement in subsection 3.6b, design modifications to achieve compliance with RPBCWD requirements will need to be submitted (in the form of an application for a permit modification or new permit).

#### Maintenance

Subsection 3.7 of Rule J requires the submission of maintenance plan. All stormwater management structures and facilities must be designed for maintenance access and properly maintained in perpetuity to assure that they continue to function as designed. While the applicant provided a draft post construction operation and maintenance plan for review, the following revisions are needed:

J2. Permit applicant must provide a maintenance and inspection declaration. A maintenance declaration template is available on the permits page of the RPBCWD website. (http://www.rpbcwd.org/permits/). A draft declaration must be provided for District review prior to recording.

#### **Chloride Management**

Subsection 3.8 of Rule J requires the submission of chloride management plan that designates the individual authorized to implement the chloride management plan and the MPCA-certified salt applicator engaged in implementing the plan. The RPBCWD chloride-management plan requirement applies to the streets and common areas of the project site, but not the individual single-family homes. Because the streets within the proposed residential development will be dedicated to the city as public right of way and therefore maintained by Eden Prairie and the city has provided its chloride management plan and its designated state-certified chloride applicator is Eden Prairie's Streets Division Manager Larry Doig, the proposed development conforms with Rule J, subsection 3.8.

#### **Wetland Protection**

Because runoff from this site is directly tributary to Purgatory Creek or an off-site, downstream stormwater pond, the proposed project does not trigger analysis under Rule J, subsection 3.10.

#### Rule L: Permit Fee

The RPBCWD permit fee schedule requires permit applicants to submit a permit-fee deposit of \$3,000 to be held in escrow and applied to reimburse RPBCWD for the permit-application processing fee and permit review and inspection-related costs. A permit fee deposit of \$3,000 was received on behalf of Laketown Builders on May 6, 2021.

#### **Rule M: Financial Assurance**

#### Rule C:

Perimeter Control: 1,250 L.F. x \$2.50/L.F. =	\$3,125
Restoration: 2.0 acres x \$2,500/acre =	\$5,000
Inlet Protection: 6 x \$100/each =	\$600
Construction Entrance: 1 x \$250/each =	\$250

#### Rule J:

Stormwater facilities: 125% of Engineer's Opinion of Cost (1.25\*\$26,000) = ......\$32,500

Contingency (10%)	<u>\$4,148</u>
Total Financial Assurance	\$45,623

#### **Applicable General Requirements:**

- 1. The RPBCWD Administrator and Engineer shall be notified at least three days prior to commencement of work.
- 2. Construction shall be consistent with the plans and specifications approved by the District as a part of the permitting process. The date of the approved plans and specifications is listed on the permit.
- 3. Construction must be consistent with the plans, specifications, and models that were submitted by the applicant that were the basis of permit approval. The date(s) of the approved plans, specifications, and modeling are listed on the permit. The grant of the permit does not in any way relieve the permittee, its engineer, or other professional consultants of responsibility for the permitted work.
- 4. The grant of the permit does not relieve the permittee of any responsibility to obtain approval of any other regulatory body with authority.
- 5. The issuance of this permit does not convey any rights to either real or personal property, or any exclusive privileges, nor does it authorize any injury to private property or any invasion of personal rights, nor any infringement of federal, state, or local laws or regulations.
- 6. In all cases where the doing by the permittee of anything authorized by this permit involves the taking, using or damaging of any property, rights or interests of any other person or persons, or of any publicly owned lands or improvements or interests, the permittee, before proceeding therewith, must acquire all necessary property rights and interest.
- 7. RPBCWD's determination to issue this permit was made in reliance on the information provided by the applicant. Any substantive change in the work affecting the nature and extent of applicability of RPBCWD regulatory requirements or substantive changes in the methods or means of compliance with RPBCWD regulatory requirements must be the subject of an application for a permit modification to the RPBCWD.
- 8. If the conditions herein are met and the permit is issued by RPBCWD, the applicant, by accepting the permit, grants access to the site of the work at all reasonable times during and after construction to authorized representatives of the RPBCWD for inspection of the work.

#### **Findings**

- 1. The proposed project includes the information necessary, plan sheets and erosion control plan for review.
- 2. The proposed project will conform to Rules C and J if the Rule Specific Permit Conditions listed above are met.

#### **Recommendation:**

Approval of the permit contingent upon:

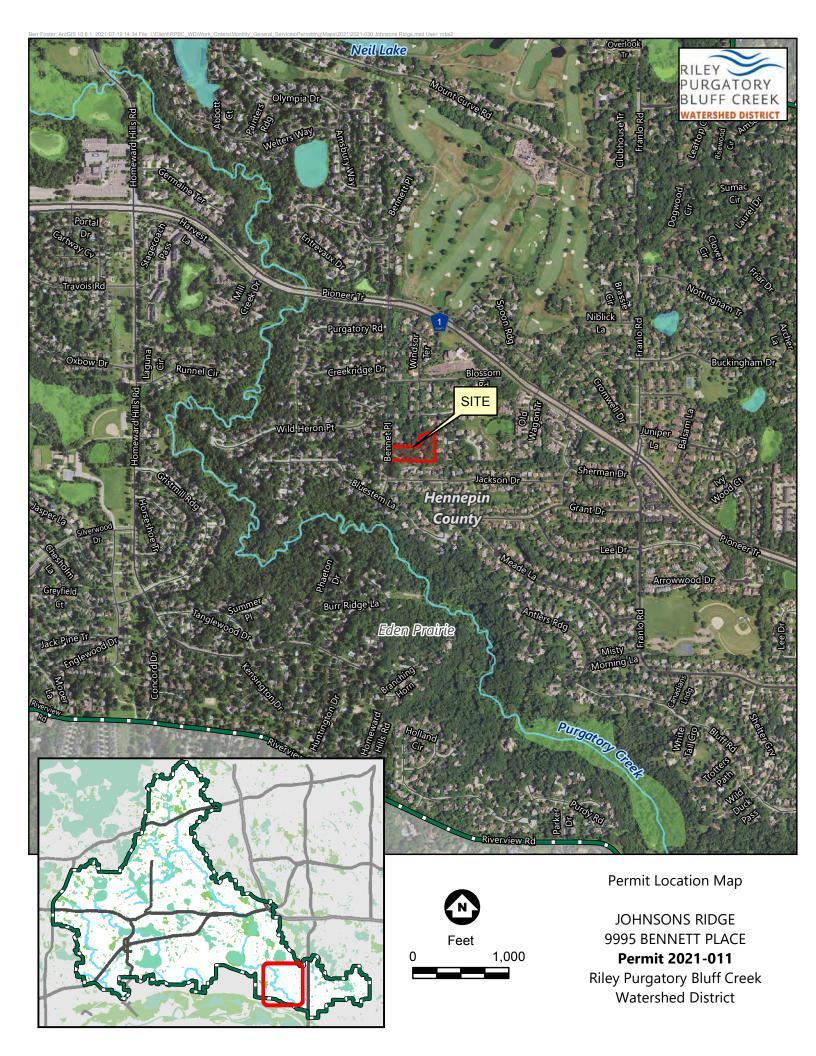
1. Continued compliance with General Requirements.

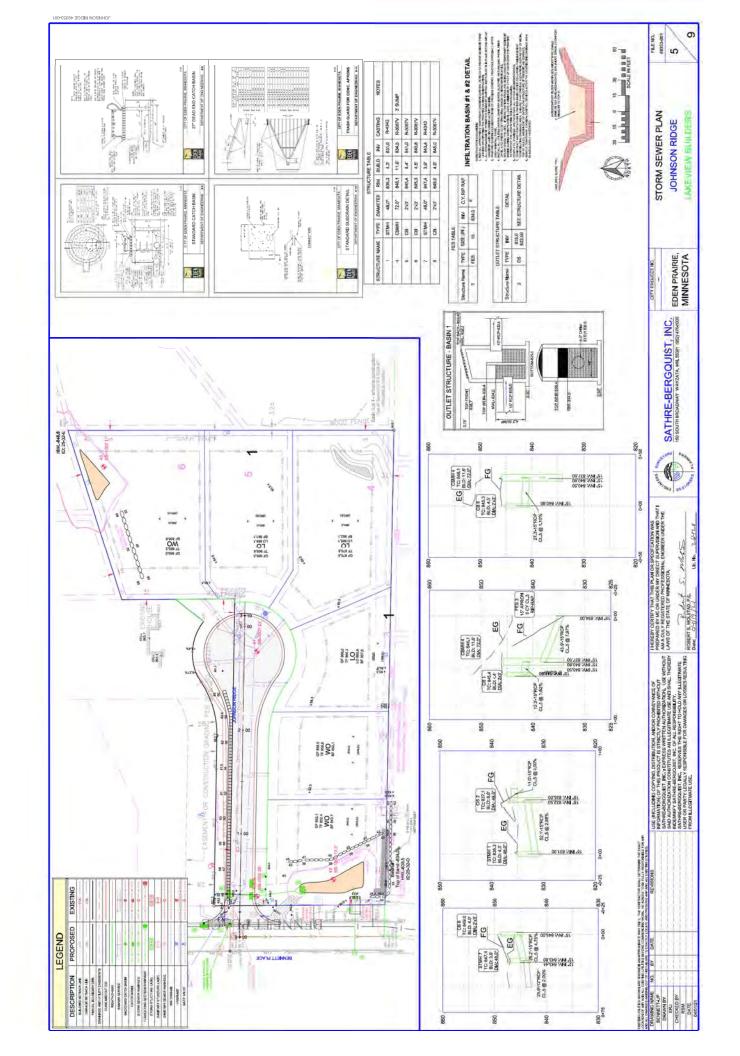
- 2. Financial Assurance in the amount of \$45,623.
- 3. Permit applicant must provide the name and contact information of the general contractor responsible for erosion and sediment control at the site. RPBCWD must be notified if the responsible party changes during the permit term.
- 4. The applicant must submit supporting documentation demonstrating there is adequate separation to groundwater to achieve the low floor criteria for the adjacent structures at 11180 Jackson Drive and 11068 Jackson Drive using Appendix J1. This will require the determination of the low floor elevations and additional subsurface investigation along Jackson Drive to determine the groundwater elevation. If inadequate separation to groundwater is provided to conform with the low floor requirement in subsection 3.6b, design modifications to achieve compliance with RPBCWD requirements will need to be submitted (in the form of an application for a permit modification or new permit).
- 5. Receipt in recordation a maintenance declaration for the stormwater management facilities. A draft must be approved by the District prior to recordation.

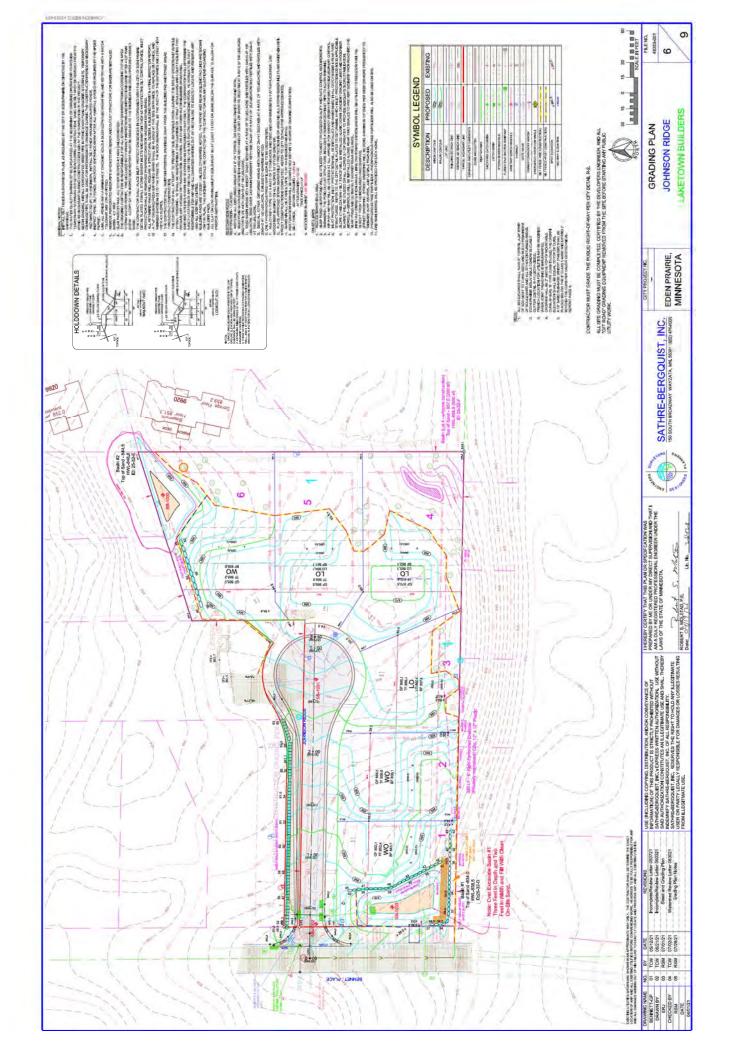
By accepting the permit, when issued, the applicant agrees to the following stipulations:

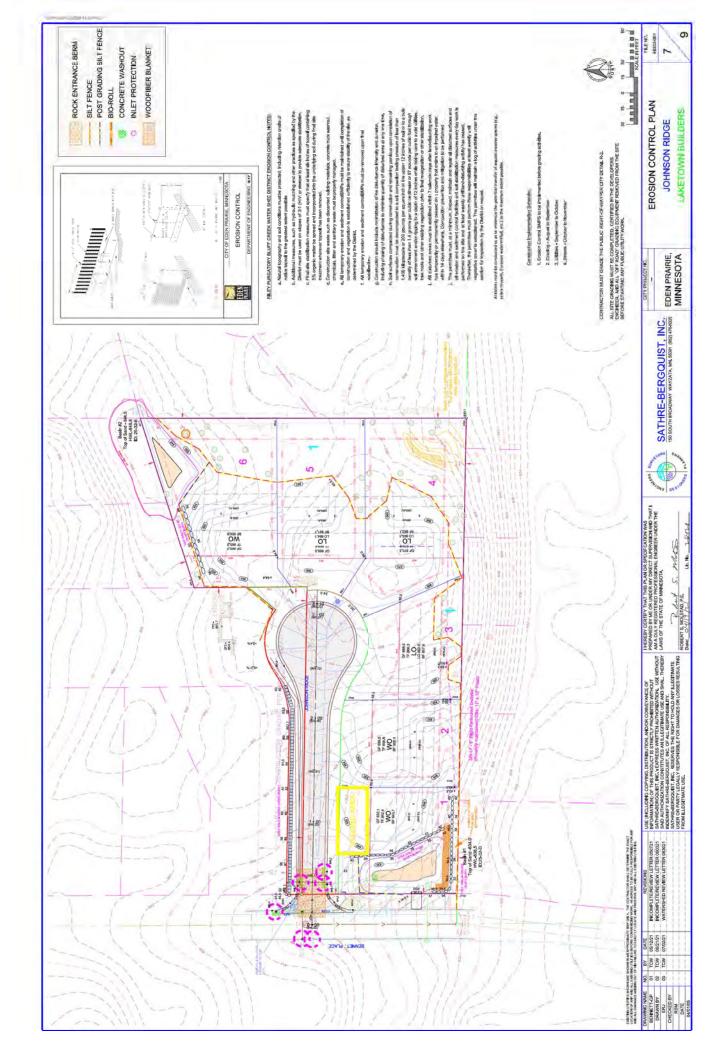
- 1. Per Rule J Subsection 5.6, upon completion of the site work, the permittee must submit as-built drawings demonstrating that at the time of final stabilization the stormwater management facilities conform to design specifications and functions as intended and approved by the District. Asbuilt/record drawings must be signed by a professional engineer licensed in Minnesota and include, but not limited to:
  - a) the surveyed bottom elevations, water levels, and general topography of all facilities;
  - b) the size, type, and surveyed invert elevations of all stormwater facility inlets and outlets;
  - c) the surveyed elevations of all emergency overflows including stormwater facility, street, and other;
  - d) other important features to show that the project was constructed as approved by the Managers and protects the public health, welfare, and safety.
- 2. Providing the following additional close-out materials:
  - a) Documentation that constructed infiltration facilities perform as designed. This may include infiltration testing, flood testing, or other with prior approval from RPBCWD
  - b) Documentation that disturbed pervious areas remaining pervious have been decompacted per Rule C Subsection 3.2c criteria
- 3. Per Rule J, Subsection 3.1.b.ii measured infiltration capacity of the soils at the bottom of the infiltration basin 3 must be provided. The applicant must submit documentation verifying the infiltration capacity of the soils and that the volume control capacity is calculated using the measured infiltration rate. In addition, subsurface soil investigation is needed to verify adequate separation to groundwater (Rule J subsection 3.1.b.2). If infiltration capacity is less than needed to conform with the volume abstraction requirement in subsection 3.1b or there is inadequate separation to groundwater, design modifications to achieve compliance with RPBCWD requirements will need to be submitted (in the form of an application for a permit modification or new permit).

4. The work on the Johnson Ridge parcel under the terms of permit 2021-030, if issued, must have an impervious surface area and configuration materially consistent with the approved plans. Design that differs materially from the approved plans (e.g., in terms of total impervious area) will need to be the subject of a request for a permit modification or new permit, which will be subject to review for compliance with all applicable regulatory requirements.









### Riley Purgatory Bluff Creek Watershed District Permit Application Review

**Permit No: 2021-055** 

Considered at Board of Managers Meeting: August 4, 2021

Received complete: June 29, 2021

**Applicant:** Prop Inc., Janet Palmer **Consultant:** HTPO, Aaron Carrel

**Project:** Prop Inc Parking Lot Reconstruction – The project proposes to reconstruct the parking

lot at the Prop Inc facility in Eden Prairie, MN. Stormwater management facilities include infiltration basin to provide volume control, water quality, and rate control.

**Location:** 14700 Martin Drive, Eden Prairie, MN **Reviewer:** Scott Sobiech P.E., Barr Engineering

7 1 0 1 0
Board Action
Manager moved and Manager seconded adoption of the following resolutions based on the permit report that follows and the presentation of the matter at the August 4, 2021 meeting of the managers:
Resolved that the application for Permit 2021-055 is approved, subject to the conditions and stipulations set forth in the Recommendations section of the attached report.
Resolved that on determination by the RPBCWD administrator that the conditions of approval have
been affirmatively resolved, the RPBCWD president or administrator is authorized and directed to sign
and deliver Permit 2021-055 to the applicant on behalf of RPBCWD.
Upon roll call vote, the resolutions were adopted,

#### **Applicable Rule Conformance Summary**

Rule	ls	sue	Conforms to RBPCWD Rules?	Comments
С	<b>Erosion Control</b>	Plan	See Comment.	See Rule Specific Permit Condition C1
D	Wetland and Cr	eek Buffers	Yes.	
J	Stormwater	Rate	Yes	
	Management	Volume	See Comment	See stipulation #4.
		Water Quality	Yes	
		Low Floor Elev.	Yes	
		Maintenance	See Comment	See Rule Specific Permit Condition J1
		Chloride Management	See Comment	See Stipulation #3
L	Permit Fee Deposit		Yes	\$3,000 received July 14, 2021
M	Financial Assurances		See Comment	The financial assurance is calculated at \$22,454

#### Background

The applicant proposes to reconstruct the entire parking lot resulting in 0.7 acres of fully redeveloped impervious area. The applicant proposes construction of an infiltration basin to provide stormwater quantity, volume, and rate quality control. Surface runoff from the reconstructed parking lot drains via overland flow to an off-site, downgradient wetland that is more than 80 feet from the parcel line, such that even the maximum buffer would not reach the applicant's parcel. As such Rule D does not impose any buffer requirements for this project. However, the treated runoff leaving the site from the stormwater management system is conveyed via storm sewer to the off-site wetland, thus requiring conformance with the wetland protection criteria in Rule J, subsection 3.10.

Project Site Information	
Total Site Area (acres)	1.58
Existing Impervious (acres)	0.7
Disturbed Impervious Area (acres)	0.5 (71.9%)
Proposed Impervious Area (acres)	0.70
Additional Impervious Area (acres)	-0.01 (-1.4 % decrease)
Regulated Impervious Area(acres)	0.70
Total Disturbed Area (acres)	0.72

The following materials were reviewed in support of the permit request:

- 1. Permit Application received June 29, 2021
- 2. Stormwater Management narrative received June 29, 2021 (revised June 21, 2021)
- 3. Project Plan Set (7 sheets) dated June 25, 2021 (revised June 21, 2021)
- 4. Geotechnical Evaluation Report by Braun Intertec dated December 28, 2020
- 5. Electronic HydroCAD models received on June 29, 2021 (revised June 21, 2021)
- 6. Electronic P8 models received on June 29, 2021 (revised June 21, 2021)
- 7. Double Ring Infiltrometer Testing Results dated May 20, 2021
- 8. Draft maintenance declaration received June 29, 2021.
- 9. Opinion of Probable Costs for stormwater received on July 22, 2021

#### **Rule Specific Permit Conditions**

#### **Rule C: Erosion Prevention and Sediment Control**

Because the project will involve 0.72 acres of land-disturbing activity, the project must conform to the requirements in the RPBCWD Erosion Prevention and Sediment Control rule (Rule C, Subsection 2.1). The erosion and sediment control plan prepared by HTPO includes installation of silt fence, inlet protection for storm sewer catch basins, a stabilized rock construction entrance, decompaction of areas

compacted during construction, six inches of topsoil, and retention of native topsoil onsite. To conform to RPBCWD Rule C requirements, the following revisions are needed:

C1. The Applicant must provide the name and contact information of the individual responsible for erosion prevention and sediment control at the site. RPBCWD must be notified if the responsible person changes during the permit term.

#### **Rule J: Stormwater Management**

Because the project will involve 0.72 acres of land-disturbing activity, the project must meet the criteria of RPBCWD's Stormwater Management rule (Rule J, Subsection 2.1). The criteria listed in Subsection 3.1 apply to entire site because the project will disturb 71.9 percent of the existing impervious surface on the parcel (Rule J, Subsection 2.3).

The applicant proposes construction of an infiltration basin to provide stormwater quantity, volume and rate quality control. Pretreatment of runoff will be provided by a grass filter strip between the parking lot and infiltration basin.

#### Rate Control

In order to meet the rate control criteria listed in Subsection 3.1.a, the 2-, 10-, and 100-year post development peak runoff rates must be equal to or less than the existing discharge rates at all locations where stormwater leaves the site. The Applicant used a HydroCAD hydrologic model to simulate runoff rates for pre- and post-development conditions for the 2-, 10-, and 100-year frequency storm events using a nested rainfall distribution, and a 100-year frequency, 10-day snowmelt event. The existing and proposed 2-, 10-, and 100-year frequency discharges from the site are summarized in the table below.

Modeled Discharge Location	Location 2-Year D			10-Year Discharge (cfs)		100-Year Discharge (cfs)		10-Day Snowmelt (cfs)	
	Ex	Prop	Ex	Prop	Ex	Prop	Ex	Prop	
North	3.4	1.4	6.0	4.7	11.3	9.8	0.3	0.3	

The proposed stormwater management plan will provide rate control in compliance with the RPBCWD requirements for the 2-, 10-, and 100-year events. Thus, the proposed project meets the rate control requirements in Rule J, Subsection 3.1a.

#### **Volume Abstraction**

Subsection 3.1.b of Rule J requires the abstraction onsite of 1.1 inches of runoff from the new and disturbed impervious surface of the parcel. An abstraction volume of 2,789 cubic feet is required from the 0.70 acres of regulated impervious area for volume retention. The Applicant proposes an infiltration basin to provide volume abstraction. Pretreatment is provided a grass filter strip between the parking lot and infiltration basin (Rule J, Subsection 3.1.b.1).

Four soil borings were collected within the existing parking lot footprint and show surface soils at the site are silty sand and clayey sand soils. One double ring infiltrometer test was performed by Braun Intertec at the proposed location of the infiltration basin. The observed infiltration rate was measured as 0.18 inches per hour (in/hr). The engineer concurs with the applicants use of design infiltration rate of 0.18 in/hr beneath the infiltration basin based on rate measured at the site. With this infiltration rate, the infiltration BMP will drawdown within the required 48 hours.

The table below summarizes the volume abstraction for the site. The proposed project is in conformance with Rule J, Subsection 3.1.b.

Required Abstraction Depth (inches)	Required Abstraction Volume (cubic feet)	Provided Abstraction Depth (inches)	Provided Abstraction Volume (cubic feet)
1.1	2,789	1.2	3,082

While four soil borings were completed to identify the soils under the existing parking lot, a soil boring was not performed at the site of the infiltration basin. Because no soil boring or test pit was performed at the infiltration basin site, additional soil investigation will be needed to verify adequate separation to groundwater (Rule J subsection 3.1.b.2).

#### Water Quality Management

Subsection 3.1.c of Rule J requires the Applicant provide volume abstraction in accordance with 3.1b or least 60 percent annual removal efficiency for total phosphorus (TP), and at least 90 percent annual removal efficiency for total suspended solids (TSS) from site runoff, and no net increase in TSS or TP loading leaving the site from existing conditions. Because the BMP proposed by the applicant provides abstraction meeting 3.1b and the engineer concurs with the modeling, the engineer finds that the proposed project is in conformance with Rule J, Subsection 3.1.c.

#### **Low floor Elevation**

All new buildings must be constructed such that the lowest floor is at least two feet above the 100-year high-water elevation or one foot above the emergency overflow of a stormwater-management facility according to Rule J, Subsection 3.6a. In addition, a stormwater-management facility must be constructed at an elevation that ensures that no adjacent habitable building will be brought into noncompliance with this requirement according to Rule J, Subsection 3.6b.

The low floor elevation of the existing buildings as well as the 100-year flood elevation and emergency overflow of the proposed infiltration basin are summarized below. Because the low floor elevations of the existing structures are more than one foot above the proposed emergency overflow of the proposed infiltration basin, the proposed project is in conformance with Rule J, Subsection 3.6.

Structure Location	Low Floor Elevation of Existing Building (feet)	100-year Event Flood Elevation of Stormwater Facility (feet)	Emergency Overflow Elevation (EOF) (feet)	Freeboard to 100-year (feet)	Freeboard to Emergency Overflow (feet)
Prop Inc.	854.64	851.17	850.7	3.47	3.94
14740 Martin Dr	855.4	851.17	850.7	4.23	4.7
7701 Commerce Way	852.9	851.17	850.7	1.73	2.2

#### Maintenance

Subsection 3.7 of Rule J requires the submission of a maintenance plan. All stormwater management structures and facilities must be designed for maintenance access and properly maintained in perpetuity to assure that they continue to function as designed. The Applicant provided a draft maintenance and inspection declaration for review. To conform to the RPBCWD Rule J the following revisions are needed:

J1. Permit applicant must provide a revised maintenance and inspection declaration as required by Rule J, Subsection 3.7. The declaration must also include an Exhibit A, a scaled site plan, showing the infiltration basin and grass filter strip requiring maintenance. In addition, the exhibit must show a cross section of the proposed BMP with elevations listed. A revised draft declaration must be provided for District approval prior to recordation as a condition of issuance of the permit.

#### **Chloride Management**

Subsection 3.8 of Rule J requires the submission of chloride management plan that designates the individual authorized to implement the chloride management plan and the MPCA-certified salt applicator engaged in implementing the plan. To close out the permit and release the \$5,000 in financial assurance held for the purpose of chloride management, the permit applicant must provide a chloride management plan that designates the individual authorized to implement the chloride management plan and the MPCA-certified salt applicator engaged in implementing the plan at the site.

#### **Wetland Protection**

Because runoff from this site is directly tributary to a downstream, off-site medium value wetland, the project must comply with the wetland protection criteria in Rule J, Subsection 3.10

In accordance with Rule J, subsection 3.10a, there is no proposed activity subject to Rule J that will alter the site in a manner that increases the bounce in water level, duration of inundation, or change the runout elevation in the subwatershed for the wetland receiving runoff from the land disturbing activities. Because the applicant's HydroCAD model results demonstrate, and the engineer concurs, that the proposed flow rate and volumes flowing towards the off-site wetland are less than the under existing conditions, the bounce and inundation will not increase, thus the project meets the Bounce and Inundation criterion.

Rule J, Subsection 3.10b requires that treatment of runoff to medium value wetlands archive 90 percent total suspended solids removal and 60 percent total phosphorus removal. The applicant submitted P8 models to estimate the TP and TSS removals. The results of this modeling are summarized in tables below showing the annual TSS and TP removal requirements are achieved and that there is no net increase in TSS and TP leaving the site. The engineer concurs with the modeling and finds that the proposed project is in conformance with Rule J, Subsection 3.10b.

#### **Annual TSS and TP removal summary**

Pollutant of Interest	Regulated Site Loading (lbs/yr)	Required Load Removal (lbs/yr)	Provided Load Reduction (lbs/yr)
Total Suspended Solids (TSS)	504	454 (90%)	485 (96.2%)
Total Phosphorus (TP)	1.6	0.96 (60%)	1.5 (92.8)%

#### Summary of net change in TSS and TP leaving the site

Pollutant of Interest	Existing Site Loading (lbs/yr)	Proposed Site Load after Treatment (lbs/yr)	Change (lbs/yr)
Total Suspended Solids (TSS)	108	19	-161
Total Phosphorus (TP)	1.1	0.1	-1.0

#### **Rule L: Permit Fee Deposit:**

The RPBCWD permit fee schedule adopted in February 2020 requires permit applicants to deposit \$3,000 to be held in escrow and applied to cover the \$10 permit-processing fee and reimburse RPBCWD for permit review and inspection-related costs and when a permit application is approved, the deposit must be replenished to the applicable deposit amount by the applicant before the permit will be issued to cover actual costs incurred to monitor compliance with permit conditions and the RPBCWD Rules. A permit fee deposit of \$3,000 was received on July 14, 2020.

#### Rule M: Financial Assurance:

Rules C: Silt fence and silt dikes: 350 L.F. x \$2.50/L.F. =	\$875
Inlet protection: 1 x \$100 =	\$100
Rock Entrance: 1 x \$250 =	\$250
Restoration: 0.7 acres x \$2,500/acre =	\$1,750
Rules J: Stormwater Management Facility: \$9,950 x 125% of engineer's opinion of cost=	\$12,438
Chloride Management Plan:	\$5,000
Contingency (10%)	\$2,041
Total Financial Assurance	\$22,454

#### **Applicable General Requirements:**

- The RPBCWD Administrator and Engineer shall be notified at least three days prior to commencement of work.
- 2. Construction shall be consistent with the plans and specifications approved by the District as a part of the permitting process. The date of the approved plans and specifications is listed on the permit.
- 3. Construction must be consistent with the plans, specifications, and models that were submitted by the applicant that were the basis of permit approval. The date(s) of the approved plans, specifications, and modeling are listed on the permit. The grant of the permit does not in any way relieve the permittee, its engineer, or other professional consultants of responsibility for the permitted work.
- 4. The grant of the permit does not relieve the permittee of any responsibility to obtain approval of any other regulatory body with authority.
- 5. The issuance of this permit does not convey any rights to either real or personal property, or any exclusive privileges, nor does it authorize any injury to private property or any invasion of personal rights, nor any infringement of federal, state, or local laws or regulations.
- 6. In all cases where the doing by the permittee of anything authorized by this permit involves the taking, using or damaging of any property, rights or interests of any other person or persons, or of any publicly owned lands or improvements or interests, the permittee, before proceeding therewith, must acquire all necessary property rights and interest.
- 7. RPBCWD's determination to issue this permit was made in reliance on the information provided by the applicant. Any substantive change in the work affecting the nature and extent of applicability of RPBCWD regulatory requirements or substantive changes in the methods or means of compliance with RPBCWD regulatory requirements must be the subject of an application for a permit modification to the RPBCWD.
- 8. If the conditions herein are met and the permit is issued by RPBCWD, the applicant, by accepting the permit, grants access to the site of the work at all reasonable times during and after construction to authorized representatives of the RPBCWD for inspection of the work.

#### **Findings**

- 1. The proposed project includes the information necessary, plan sheets and erosion control plan for review.
- 2. The proposed project will conform to Rules C and J if the Rule Specific Permit Conditions listed above are met.

#### **Recommendation:**

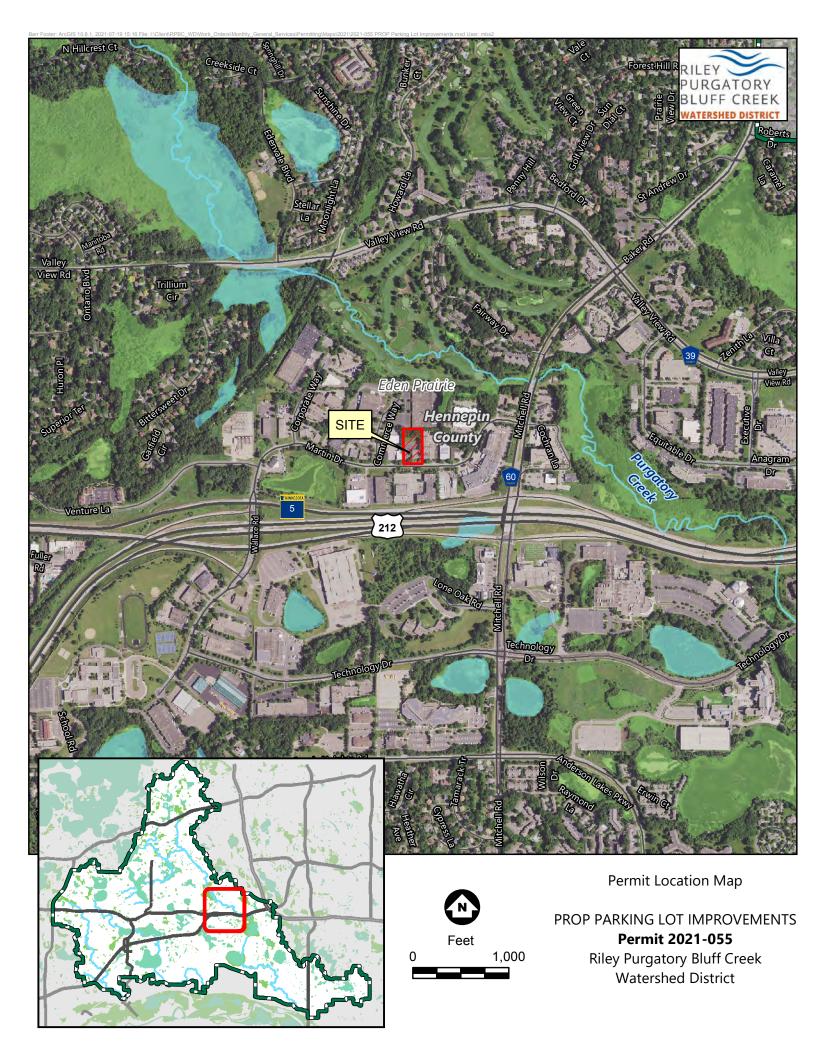
Approval, contingent upon:

1. Continued compliance with General Requirements

- 2. Financial Assurance in the amount of \$22,454.
- Receipt in recordation a maintenance declaration for the stormwater management facility.
   Drafts of all documents to be recorded must be approved by the District prior to recordation.

By accepting the permit, when issued, the applicant agrees to the following stipulations:

- 1. Per Rule J Subsection 4.5, upon completion of the site work, the permittee must submit as-built drawings demonstrating that at the time of final stabilization, the pretreatment grass filter strips and infiltration basin conform to design specifications and function as intended and approved by the District. As-built/record drawings must be signed by a professional engineer licensed in Minnesota and include, but not limited to:
  - a. the surveyed bottom elevations, water levels, and general topography of all facilities;
  - b. the size, type, and surveyed invert elevations of all stormwater facility inlets and outlets;
  - c. the surveyed elevations of all emergency overflows including stormwater facility, street, and other;
  - d. other important features to show that the project was constructed as approved by the Managers and protects the public health, welfare, and safety.
- 2. Providing the following additional close-out materials:
  - a. Documentation that constructed infiltration facility perform as designed. This may include infiltration testing, flood testing, or other with prior approval from RPBCWD.
  - b. Documentation that disturbed pervious areas remaining pervious have been decompacted per Rule C.2c criteria.
- 3. To close out the permit and release the \$5,000 in financial assurance held for the purpose of the chloride management, the permit applicant must provide a signed chloride management plan that designates the individual authorized to implement the chloride management plan and the MPCA-certified salt applicator engaged in implementing the plan at the site.
- 4. Per Rule J, Subsection 3.1.b.2 soils information is needed to demonstrate minimum of three feet vertical separation between the bottom of the infiltration basin and seasonally high groundwater. In addition, soils data must show the soils present within 5 feet of the bottom of the infiltration basin. If groundwater condition is less than needed to conform with the separation requirements, reanalysis and design modifications to achieve compliance with RPBCWD requirements will need to be submitted (in the form of an application for a permit modification).



# EXISTING LEGEND

1. HENNEPIN COUNTY COORDINATE SYSTEM, (NAVD83-86 ADJ).

HORIZONTAL:

### VERTICAL:

ELEVATIONS ARE BASED ON MI/DOT GEODETIC STATION DISCOZO71 Q BM1. WHICH HAS AN ELEVATION OF 847.22 FEET (NAVD88).

BENCHMARKS:

# 1 ON MARTIN DRIVE SOUTH SIDE OF MARTIN DRIVE NEAR SOUTHEAST CORNER OF SITE, WHICH HAS AN ELEVATION OF 859.28

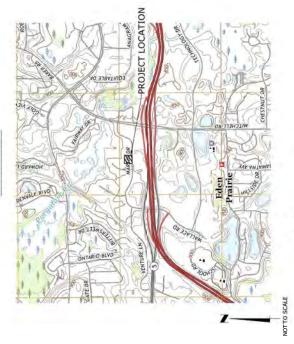


# P.R.O.P PARKING LOT CONSTRUCTION PLANS FOR:

**IMPROVEMENTS** 

14700 MARTIN DRIVE, EDEN PRAIRIE, MN

## LOCATION MAP



打了 Engineering・Surveying ラ の Landscape Architecture

HANSEN THORP PELLINEN OLSON, Inc. 7510 Mark Place Drive - Eden Praise, MN 55344 952-829-7000 - 952-829-7000 fixx PROJECT NO. 20-030.2

DATE: 7-21-2021 mo

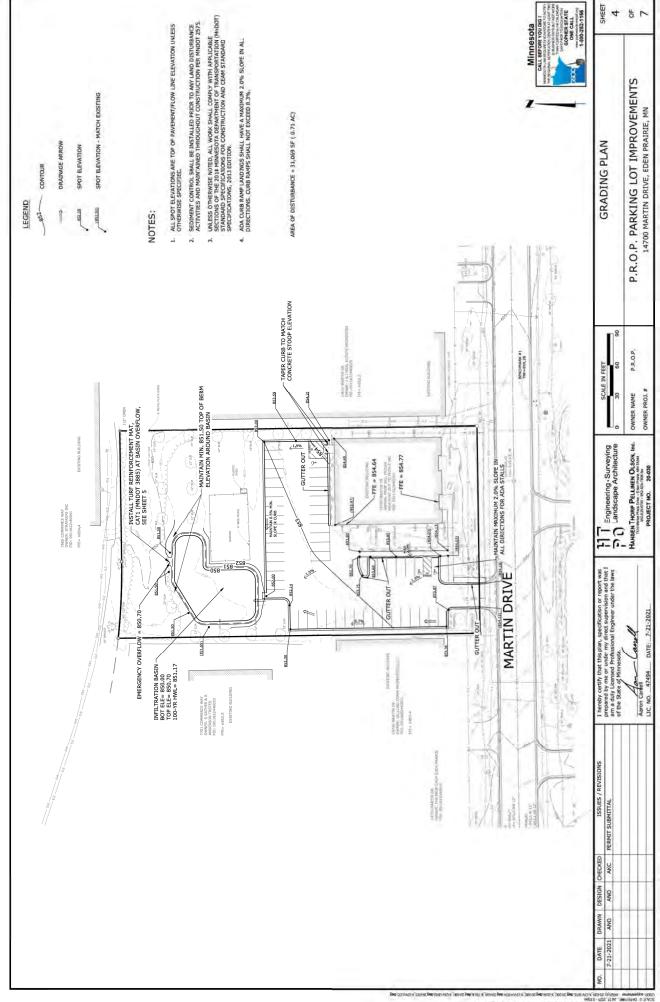
### SHEET INDEX

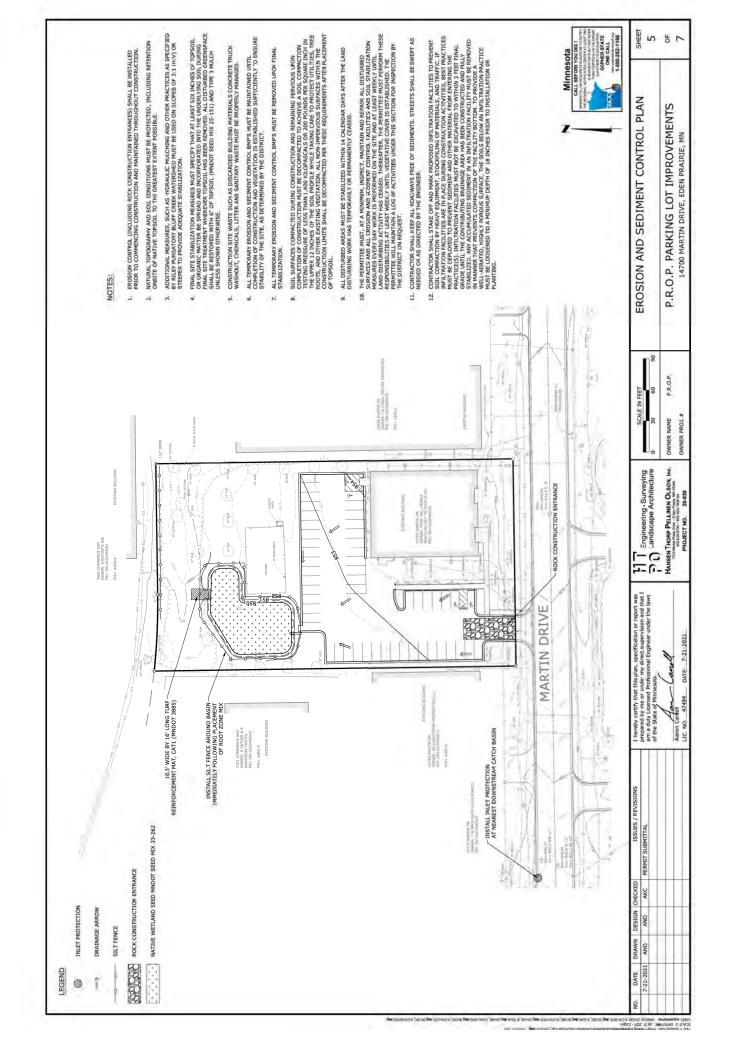
COVER SHEET
STRENGAL PLAN
STITE PAN
GRADING PLAN
EROSING PLAN
GROSING NANO SEDIMENT CONTROL PLAN
DETAILS


# GENERAL NOTES

- UNLESS OTHERWISE NOTED, ALL WORK SHALL COMPLY WITH APPLICABLE SECTIONS OF THE 2018 MINNESOTA DEPARTMENT OF TRANSPORTATION (MIDDY) STANDARD SPECIFICATIONS FOR CONSTRUCTION AND CEAN STANDARD SPECIFICATIONS, 3013 EDITION.
- CONTRACTORS SAIL DETERMINE (CACADO, ENEXTEND FORLE, AND PRIVATE UTILITIES PRODO TO CONSTRUCTION AND SHALL BE RESPONSIBLE FOR PRESENVING THESE ANY REPAIRS NEEDSSANY DUE TO CONTRACTORS OF DESERVINGS SHALL BE FALS AT CONTRACTORS SEPONS DIGGING CALL, COPIES STATE ONE CLAL, (65) 1-545-0002.
- THE SUBSURFACE UTILITY INFORMATION IN THE PLAN IS UTILITY QUALITY LEVEL OF 115 UTILITY QUALITY LEVEL WAS DEFERBANIED ACCORDING TO THE GALOELING FOR THE STANDARD GALOBLING FOR THE COLLECTION AND BEPICTION OF EXISTING SUBSURFACE UTILITY DATA.\*
  - CONTRACTOR SHALL FIELD VERIFY SITE CONDITIONS PRIOR TO CONSTRUCTION AND SHALL NOTIFY THE ENGINEER IMMEDIATELY OF ANY DISCREPANCIES.
    - CONTRACTOR SHALL BE RESPONSIBLE FOR PROVIDING SAFETY MEASURES TO SAFEGUARD VEHICLES AND PEDESTRIAN TRAFFIC.
- CONTRACTOR SHALL KEEP ALL ROADWAYS FREE OF SEDIMENTS. STREETS SHALL BE SWEPT AS NEEDED OR AS DIRECTED BY THE ENGINEER.
- INSTALL EROSION AND SEDIMENT CONTROL MEASURES BEFORE ANY LAND DISTURBING ACTIVITIES TAKE PLACE AS SHOWN ON THE PLANS OR AS DIRECTED
- RESTORE ALL DISTURBED AREAS, INCLUDING PAVEMENT, TO EXISTING CONDITIONS OR BETTER.
- ALL SIGNS, FENCING, ETC. DISTURBED BY THE WORK SHALL BE SALVAGED AND REINSTALLED BY THE CONTRACTOR TO EXISTING CONDITION OR BETTER.
  - 10, NO WORK SHALL OCCUR WITHOUT FIRST OBTAINING THE NECESSARY PERMITS FROM THE CITY, ALL PERMITS SHALL BE OBTAINED BY THE CONTRACTOR.
- 11. CONTRACTOR SHALL COORDINATE PHASING OF CONSTRUCTION WITH OWNER

SHEET 4 6







# TASK ORDER No. 28C: Construction Management for Rice Marsh Lake - Subwatershed RM\_12a Water Quality Treatment Project Pursuant to Agreement for Engineering Services Riley Purgatory Bluff Creek Watershed District and BARR Engineering Company. July 28, 2021

This Task Order is issued pursuant to Section 1 of the above-cited engineering services agreement between the Riley Purgatory Bluff Creek Watershed District (District) and BARR Engineering Company (Engineer) and incorporated as a part thereof.

### 1. <u>Description of Services:</u>

Barr will complete construction administration for a manufactured treatment device (MTD) (e.g., the Kraken Filter or similar) designed to treat an inflow of up to 6 cfs in the Rice Marsh Lake watershed (subwatershed RM\_12a). The services outlined in this Task Order 28C include construction observation and administration, preparation of a maintenance plan, development of record drawings, and development of a final construction memorandum.

The final design for the proposed water quality system was developed in 2021 as part of TO28B and includes modification of the existing storm sewer to divert low flows to the underground MTD. Treated water will re-enter the existing storm sewer discharging to the RM\_12 pond. Disturbed soils will be rehabilitated within the construction extents and re-planted with pollinator vegetation. A curb cut will be constructed along Dakota Lane to direct runoff to a rain garden and into the amended soil areas. The project is designed to restore soil health and reduce the total suspended solids and phosphorous loading to Rice Marsh Lake.

The following design constraints will be implements as part of the construction process:

- Installation of permanent BMPs and modifications to the storm sewer system will remain on city of Chanhassen property or within the City right-of-way and/or storm sewer easement
- Project construction will be in coordination with the City street project on Dakota Lane
- Impacts to existing upland vegetation and tree removals will be minimized

### 2. Scope of Services:

Engineer's services under this task order shall include the tasks associated with completing construction. Individual tasks are described below. It is anticipated that the construction phase will extend for a period of about four months during the fall of 2021, with active construction ongoing for approximately four weeks. Services provided as part of the construction administration and support include the following:

### Task 1. Construction Administration and Observation

Barr will provide construction planning and coordination with District, selected contractor, and City of Chanhassen. Barr will act as general liaison between contractor and District during the construction process, providing construction observation to confirm that all work adheres to the approved plans. Barr will coordinate work with the city of Chanhassen's street project along Dakota Lane occurring during the summer/fall of 2021. Barr will schedule site visits by design team

members, review work progress, and document quality and compliance through ground photos and field notes during construction. Barr will review pay requests, requests for information (RFIs), and change orders (COs). A Barr engineering representative will be onsite to observe the construction during key times. This consists of on-site support and observation during the anticipated four weeks of active construction to observe and document contractor's work, attend site meetings, and coordinate engineering issues with the contractor, owner, and engineer. We have allocated 2 hours per visit for one Barr staff to visit the site an average of three times per week during the active construction period. The construction observation budget assumes a total of 70 hours of time to complete the various aspects of this task. In addition, we have allotted up to 40 hours for office support to process RFIs, COs, requests for payment.

Upon completion of the project construction, Barr will develop record drawings to document the construction. Record Drawings will include updating the Construction Drawing set with information from the post construction survey to be completed by the contractor including locations and elevations of structures.

### Task 2. Maintenance Plan

Barr will develop a post-construction maintenance plan for the project. Barr will develop a maintenance plan in the form of a technical memorandum for the constructed BMP and amended soil areas. The maintenance plan will include product manuals from the MTD manufacturer.

### **Task 3. Final Construction Summary**

The construction summary will compile such items as formal approved technical submittals, responses to requests for information from the contractor, maintenance information, construction photos, field notes, pay applications, change orders (if applicable), and record construction drawings. We have assumed that one draft will be provided to the District Administrator for review and comment. Comments on the draft memorandum will be incorporated into the final construction memorandum.

### Task 4. Vegetation Establishment Monitoring

Barr will provide monitoring of vegetation establishment after substantial completion of the project. Barr will act as general liaison between contractor and District to confirm that all work adheres to the approved vegetation plans. Barr will schedule site visits by design team members, review establishment progress, and document quality and compliance through ground photos and field notes. The three-year vegetation establishment period will require on-going site visits and submittals reviews over the three-year duration. We have allocated 3 hours per visit for one Barr staff to visit the site twice per year during the three-year vegetation establishment period. Fifty (50) hours are allotted to complete the various aspects of this task.

### Task 5. Project Management

Barr will provide updates to the project team to document construction progress and coordinate tasks. Barr will provide monthly progress reports and budget status updates as part of the monthly invoicing process. Barr will solicit District feedback on an ongoing basis to ensure clear and timely communication.

### **Assumptions**

Barr has made several assumptions scope of work items in this agreement. Assumptions relating to individual work tasks are listed above in the task detailed descriptions. However, additional assumptions that do not correspond with a single work task are listed below:

- Post-construction survey will be completed by the selected contractor or RPBCWD staff.
- Meetings with the City and other stakeholders will last approximately 1 hour and will be held virtually or at the District's office.
- The project site is free from contamination.
- The proposed budget includes costs for mileage reimbursement for site visits and site observation.
- Construction contractor will be responsible for all construction staking and surveying.
- Contractor will be responsible for obtaining permits not identified in task order TO28B.
- There are no utility relocations necessary to construct the BMP and the existing sanitary sewer line does not inhibit the proposed configuration.
- No design modification will be needed after the project is released for bidding.

### 3. <u>Deliverables</u>:

The following deliverables will be prepared:

- Reviewed and redlined construction documents such as shop drawings, RFIs, etc. completed by the end of construction
- Pay applications from contractor
- Change orders (if necessary), up to two
- Record Construction drawings based on Contractor provided information
- Maintenance plan
- Final construction summary
- Documentation of vegetation establishment over the three-year period in the form of field notes and ground photos

### 4. Budget:

Services under this Task Order will be compensated for in accordance with the engineering services agreement and will not exceed \$37,500, without written authorization by the RPBCWD Administrator. Barr understands the importance of working as efficiently as possible while providing the services needed for design and construction. Therefore, we will look for cost saving during the entire construction process. The following table provides a breakdown of the anticipated cost for major tasks associated with scope of services describe above.

Subtask	Anticipated Budget
Construction Administration and Observation	\$19,300
Maintenance Plan	\$4,000
Final Construction Summary	\$3,000
Vegetation Establishment Monitoring	\$7,500
Project Management	\$3,700
Task Order 28C Total Budget	\$37,500

### 5. <u>Tentative Schedule</u>

The following proposed schedule has been developed assuming authorization in August of 2021:

- Contract award, review of submittals September 2021
- Construction substantial completion June 2022
- Record drawings July 2022
- Final construction summary December 2022
- Maintenance plan December 2022
- Construction final completion October 2024

**IN WITNESS WHEREOF**, intending to be legally bound, the parties hereto execute and deliver this Agreement.

CONSULTANT	RILEY PURGATORY BLUFF CREEK WATERSHED DISTRICT
Ву	Ву
Its <u>Vice President</u>	Its <u>President</u>
Date:	Date:
	APPROVED AS TO FORM & EXECUTION



### **Memorandum**

SRF No. 13385.00

**To:** Terry Jeffrey, Interim Administrator

Riley Purgatory Bluff Creek Watershed District

From: Leah Gifford, PE

SRF Consulting Group, Inc.

**Date:** April 28, 2021

**Subject:** St. Hubert School Water Quality and Landscaping Project:

Scope of Work for Water Reuse, Education and Outreach, and Out of Scope final

Design Tasks

### **Purpose**

The purpose of this memorandum is to define the Scope of Work for the budget adjustments for water reuse design, education and outreach and Out of Scope final design tasks for the St. Hubert School Water Quality and Landscaping Project. The contract was originally executed in April 2020 and these requests were individually approved by the Administrator during the course of the project. The ultimate project will consist of a new tree trench, rain garden, native plant restoration, two outdoor classrooms, playground surface design, parking lot reconfiguration, and drainage and gully repair and will be constructed in the summer of 2021.

### **Out of Scope Tasks**

Below is a summary of the tasks that we consider out of scope from the initial contract agreement and the estimated cost to complete these tasks.

Water Reuse Task	Hours	Average Cost Rate		Task Status
Feasibility, Preliminary Design and Final Design of Water Reuse system	83	\$120/hr	\$9,960	COMPLETE
Mileage and Expenses			\$ 39	COMPLETE
Total	83		\$9,999	

Education and Outreach Task	Hours	Average Rate	Cost	Task Status
Tree and planting coordination with RPBCWD, SWCD and School	18	\$135/hr	\$2,430	60% COMPLETE
Educational Graphics	54	\$93/hr	\$5,022	NOT STARTED
Mileage and Expenses			\$ 48	NOT USED
Total	72		\$7,500	

Assumptions:

<sup>-</sup>Educational Graphic budget was included in the initial scope. \$5,020 was transferred from the original scope to cover the additional coordination that has been required by the school and WD project management.

Final Design Tasks	Hours	Average Cost Rate		Task Status
Eight (8) Additional Meetings (Virtual Meetings, assumes 1.5 hours for meeting and prep, followup, 2 people)	24	\$135/hr	\$ 3,240	COMPLETE
Assistance with Cooperative Agreement, Figures, Memos to Board, work plan	20	\$135/hr	\$ 2,700	COMPLETE
Combining Projects into one plan, estimate, and specification manual (due to Construction Schedule change)	20	\$110/hr	\$ 2,200	COMPLETE
Cost Estimation for separated pay areas and by payer	16	\$110/hr	\$1,760	COMPLETE
Total	80		\$9,900	

### **Conclusion**

In summary, SRF has requested funds not to exceed \$27,399, which includes both time and expenses, to account for additional scope items outlined above.

<sup>-</sup>Tree and planting coordination is during design and construction window, thru October 2021.



250 Marquette Avenue South Suite 250 Minneapolis, MN 55401 612-344-1400

www.smithpartners.com

### **MEMORANDUM**

To: Riley-Purgatory-Bluff Creek Watershed District Board of Managers

From: Michael Welch

RE: SRF contract authorization – St. Hubert's project

Date: **July 29, 2021** 

At the May 10 continued meeting of the managers, the board authorized an amendment of the contract with SRF Consulting for design, engineering and contract management for the St. Hubert's project. The motion authorized additional work at a cost not to exceed \$18,399. Inadvertently, the motion was based on a misunderstanding as to the total of requested additional work, which amounted to \$27,399.

To remedy the miscommunication, staff and counsel are requesting that the board consider authorizing as additional \$9,000 to cover the attached scopes of work. Because the contract for the full amount of the work has already been executed by all parties (and counsel for form and execution), the proposed action is a ratification of the already executed contract.

The total contract amount for SRF's work on the St. Hubert project would be, with this ratification, \$118,299.

### Recommendation

Ratify the execution of the agreement with SRF Consulting by the administrator, on advice of counsel, for not to exceed \$27,399.

c/Terry Jeffery, interim administrator

# April 28, 2021, Memo to Terry Jeffery, Interim Administrator from Leah Gifford, SRF Consulting





### **Memorandum**

SRF No. 13385.00

**To:** Terry Jeffrey, Interim Administrator

Riley Purgatory Bluff Creek Watershed District

From: Leah Gifford, PE

SRF Consulting Group, Inc.

**Date:** April 28, 2021

**Subject:** St. Hubert School Water Quality and Landscaping Project:

Scope of Work for Water Reuse, Education and Outreach, and Out of Scope final

Design Tasks

### **Purpose**

The purpose of this memorandum is to define the Scope of Work for the budget adjustments for water reuse design, education and outreach and Out of Scope final design tasks for the St. Hubert School Water Quality and Landscaping Project. The contract was originally executed in April 2020 and these requests were individually approved by the Administrator during the course of the project. The ultimate project will consist of a new tree trench, rain garden, native plant restoration, two outdoor classrooms, playground surface design, parking lot reconfiguration, and drainage and gully repair and will be constructed in the summer of 2021.

### **Out of Scope Tasks**

Below is a summary of the tasks that we consider out of scope from the initial contract agreement and the estimated cost to complete these tasks.

Water Reuse Task	Hours	Average Cost Rate		Task Status
Feasibility, Preliminary Design and Final Design of Water Reuse system	83	\$120/hr	\$9,960	COMPLETE
Mileage and Expenses			\$ 39	COMPLETE
Total	83		\$9,999	

Education and Outreach Task	Hours	Average Rate	Cost	Task Status
Tree and planting coordination with RPBCWD, SWCD and School	18	\$135/hr	\$2,430	60% COMPLETE
Educational Graphics	54	\$93/hr	\$5,022	NOT STARTED
Mileage and Expenses			\$ 48	NOT USED
Total	72		\$7,500	

Assumptions:

<sup>-</sup>Educational Graphic budget was included in the initial scope. \$5,020 was transferred from the original scope to cover the additional coordination that has been required by the school and WD project management.

Final Design Tasks	Hours	Average Cost Rate		Task Status
Eight (8) Additional Meetings (Virtual Meetings, assumes 1.5 hours for meeting and prep, followup, 2 people)	24	\$135/hr	\$ 3,240	COMPLETE
Assistance with Cooperative Agreement, Figures, Memos to Board, work plan	20	\$135/hr	\$ 2,700	COMPLETE
Combining Projects into one plan, estimate, and specification manual (due to Construction Schedule change)	20	\$110/hr	\$ 2,200	COMPLETE
Cost Estimation for separated pay areas and by payer	16	\$110/hr	\$1,760	COMPLETE
Total	80		\$9,900	

### **Conclusion**

In summary, SRF has requested funds not to exceed \$27,399, which includes both time and expenses, to account for additional scope items outlined above.

<sup>-</sup>Tree and planting coordination is during design and construction window, thru October 2021.



July 28, 2021

Terry Jeffery Interim District Administrator Riley Purgatory Bluff Creek Watershed District 18681 Lake Drive E. Chanhassen, Minnesota 55317

Dear Terry:

Enclosed please find the checks and Treasurer's Report for Riley Purgatory Bluff Creek Watershed District for the one month and six months ending June 30, 2021.

Please examine these statements and if you have any questions or need additional copies, please call me.

Sincerely,

REDPATH AND COMPANY, LTD.

Went Albs Mark C. Gibbs, CPA

Enclosure



To The Board of Managers Riley Purgatory Bluff Creek Watershed District Chanhassen, Minnesota

### **Accountant's Opinion**

The Riley Purgatory Bluff Creek Watershed District is responsible for the accompanying June 30, 2021 Treasurer's Report in the prescribed form. We have performed a compilation engagement in accordance with the Statements on Standards for Accounting and Review promulgated by the Accounting and Review Services Committee of AICPA. We did not audit or review the Treasurer's Report nor were we required to perform any procedures to verify the accuracy or completeness of the information provided by the Riley Purgatory Bluff Creek Watershed District. Accordingly, we do not express an opinion, a conclusion, nor provide any form of assurance on the Treasurer's Report.

### **Reporting Process**

The Treasurer's Report is presented in a prescribed form mandated by the Board of Managers and is not intended to be a presentation in accordance with accounting principles generally accepted in the United States of America. The reason the Board of Managers mandates a prescribed form instead of GAAP (Generally Accepted Accounting Principles) is this format gives the Board of Managers the financial information they need to make informed decisions as to the finances of the watershed.

GAAP basis reports would require certain reporting formats, adjustments to accrual basis and supplementary schedules to give the Board of Managers information they need, making GAAP reporting on a monthly basis extremely cost prohibitive. An independent auditing firm is retained each year to perform a full audit and issue an audited GAAP basis report. This annual report is submitted to the Minnesota State Auditor, as required by Statute, and to the Board of Water and Soil Resources.

The Treasurer's Report is presented on a modified accrual basis of accounting. Expenditures are accounted for when incurred. For example, payments listed on the Cash Disbursements report are included as expenses in the Treasurer's Report even though the actual payment is made subsequently. Revenues are accounted for on a cash basis and only reflected in the month received.

REDPATH AND COMPANY, LTD.

St. Paul, Minnesota

July 28, 2021

### RILEY PURGATORY BLUFF CREEK WATERSHED DISTRICT

### **Treasurers Report**

### June 30, 2021

### **REPORT INDEX**

Page #	Report Name
1	Cash Disbursements
2	Fund Performance Analysis – Table 1
3	Multi-Year Project Performance Analysis – Table 2
4	Balance Sheet
5	VISA Activity

### RILEY PURGATORY BLUFF CREEK WATERSHED DISTRICT Cash Disbursements

### June 30, 2021

### **Accounts Payable:**

Check #	Payee	Amount
5635	Abdo, Eick & Meyers, LLC	\$2,400.00
5636	Barr Engineering	89,057.99
5637	B9 Polar Waters, LLC	14,914.72
5638	MN Board of Water & Soil Resources	40.00
5639	CenturyLink	294.93
5640	City of Chanhassen	23.88
5641	Coverall of the Twin Cities, Inc.	316.76
5642	Fortin Consulting, Inc.	4,975.00
5643	Dean C. Hansen	1,400.00
5644	HealthPartners	11,581.37
5645	Amy Herbert	735.00
5646	Iron Mountain	188.05
5647	Larry Koch	808.06
5648	Metro Sales, Inc.	285.94
5649	Pax Christi Catholic Community	9,166.95
5650	Principal Life Insurance Company	465.06
5651	Purchase Power	34.65
5652	Redpath & Company	2,228.09
5653	RMB Environmental Laboratories, Inc.	2,562.00
5654	RMB Environmental Laboratories, Inc.	1,989.00
5655	RMB Environmental Laboratories, Inc.	1,102.00
5656	Smith Partners	20,496.51
5657	Southwest News Media	1,056.42
5658	SRF Consulting Group, Inc.	2,721.81
5659	Stantec Consulting Service	3,072.00
5660	Joseph Suek	290.00
5661	Xcel Energy	682.16
	Total Accounts Payable:	\$172,888.35
Payroll Disbursements:		
	Payroll Processing Fee	268.05
	Employee Salaries	41,873.17
	Employer Payroll Taxes	3,292.96
	Employer Benefits (H.S.A. Match)	600.00
	Employee Benefit Deductions	(516.04)
	Staff Expense Reimbursements	569.01
	PERA Match	2,163.38
	<b>Total Payroll Disbursements:</b>	\$48,250.53
	VISA - 6/17/21	1,618.45
	Permit Fee Refund - Joseph Suek - Ck. #5660	(290.00)
TOTAL DIODUDGENESS	TC.	0000 1/8 22
TOTAL DISBURSEMEN	15:	\$222,467.33

#### Memos

The 2021 mileage rate is .56 per mile. The 2020 rate was .575 Old National VISA will be paid on-line.

### RILEY PURGATORY BLUFF CREEK WATERSHED DISTRICT Fund Performance Analysis - Table 1 June 30, 2021

	2021 Budget	Fund Transfers	2021 Budget	Current Month	Year-to-Date	Year-to Date Percent of Budget
REVENUES	2022 200800					
Plan Implementation Levy	\$3,575,000.00	-	\$3,575,000.00	-	-	0.00%
Permit Fees	25,000.00	-	25,000.00	6,210.00	36,550.95	146.20%
Grant Income	272,580.00	-	272,580.00	-	31,933.00	11.72%
Investment Income	30,000.00	-	30,000.00	(21.55)	328.55	1.10%
Miscellaneous Income	-	-	-	3.85	6.84	
Past Levies	3,204,427.00	-	3,204,427.00	-	-	0.00%
Partner Funds	451,000.00	-	451,000.00		2,000.00	0.44%
TOTAL REVENUE	\$7,558,007.00	-	\$7,558,007.00	\$6,192.30	\$70,819.34	0.94%
EXPENDITURES						
Administration						
Audit	\$15,000.00	-	\$15,000.00	\$2,400.00	\$14,400.00	96.00%
Accounting (and Audit)	\$31,000.00		31,000.00	2,496.14	19,366.34	62.47%
Advisory Committees	7,000.00	-	7,000.00	-	-	0.00%
Insurance and bonds	18,000.00	-	18,000.00	-	414.00	2.30%
Engineering Services	112,000.00	-	112,000.00	10,615.06	66,783.56	59.63%
Legal Services	84,000.00	-	84,000.00	4,453.33	43,697.42	52.02%
Manager Per Diem/Expense	30,000.00	-	30,000.00	875.00	9,543.88	31.81%
Dues and Publications	16,000.00	-	16,000.00		9,006.00	56.29%
Office Cost	190,000.00	-	190,000.00	19,401.64	69,588.72	36.63%
Permit Review and Inspection	140,000.00	-	140,000.00	27,475.44	94,668.55	67.62%
Permit and Grant Database	-	-		-	10,750.00	
Professional Services	10,000.00	-	10,000.00	-	12,335.50	123.36%
Recording Services	15,000.00	-	15,000.00	735.00	7,500.00	50.00%
Staff Cost	802,054.00	-	802,054.00	38,678.57	247,176.87	30.82%
Subtotal  Programs and Projects	\$1,470,054.00	-	\$1,470,054.00	\$107,130.18	\$605,230.84	41.17%
District Wide						
10-year Management Plan	\$10,000.00	-	\$10,000.00	\$1,075.57	\$4,349.07	43.49%
AIS Inspection and early response	85,000.00	-	85,000.00	5.36	14,018.04	16.49%
Cost-Share/Stewardship Grant	346,735.00	-	346,735.00	14,924.45	52,604.94	15.17%
Data Collection and Monitoring	193,000.00	-	193,000.00	23,678.22	137,913.95	71.46%
Community Resiliency	111,058.00	-	111,058.00	-	7,596.50	6.84%
Education and Outreach	100,834.00	-	100,834.00	2,916.65	14,896.98	14.77%
Plant Restoration - U of M	61,613.00	-	61,613.00	-	9,474.60	15.38%
Repair and Maintenance Fund *	212,540.00	-	212,540.00	-	170.00	0.08%
Wetland Management*	111,248.00	-	111,248.00	24,464.42	94,714.83	85.14%
Groundwater Conservation*	229,444.00	-	229,444.00	-	450.00	0.20%
Lake Vegetation Implementation	83,083.00	-	83,083.00	3,072.00	12,828.38	15.44%
Opportunity Project*	317,480.00	-	317,480.00	-	-	0.00%
Stormwater Ponds - U of M	67,164.00	-	67,164.00	-	36,719.00	54.67%
Hennepin County Chloride Initiative	92,971.00	-	92,971.00	4,975.00	4,975.00	5.35%
Lower Minnesota Chloride Cost-Share	217,209.00	-	217,209.00	-	-	0.00%
Subtotal	\$2,239,379.00	-	\$2,239,379.00	\$75,111.67	\$390,711.29	17.45%
Bluff Creek	ć7 2F1 00		ć7 2F1 00			0.000/
Bluff Creek Tributary*	\$7,251.00	-	\$7,251.00	2 205 40	-	0.00%
Wetland Restoration at Pioneer	\$665,285.00		665,285.00	3,395.10	63,662.55	9.57%
Bluff Creek B5 by Galpin	140,000.00		140,000.00	ć2 20F 10	- -	0.00%
Subtotal Riley Creek	\$812,536.00	-	812,536.00	\$3,395.10	\$63,662.55	7.84%
Lake Riley - Alum Treatment*	\$62,885.00	_	\$62,885.00	_	_	0.00%
Rice Marsh Lake in-lake phosphorus load	45,636.00	-	45,636.00	1,458.08	4,158.78	9.11%
Rice Marsh Lake Water Quality Improvement Phase 1	634,147.00	_	634,147.00	22,696.50	56,271.80	8.87%
Riley Creek Restoration (Reach E and D3)	107,047.00	_	107,047.00	2,189.70	9,234.69	8.63%
Upper Riley Creek Stabilization	902,025.00	_	902,025.00	475.00	27,441.06	3.04%
Middle Riley Creek	192,363.00	-	192,363.00	5,233.50	72,456.50	37.67%
Lake Ann Wetland Restoration	50,000.00	_	50,000.00	5,233.30	72,430.30	0.00%
St. Hubert Water Quality Project	147,063.00	_	147,063.00	4,001.60	78,054.91	53.08%
Subtotal	\$2,141,166.00	\$0.00	2,141,166.00	\$36,054.38	\$247,617.74	11.56%
Purgatory Creek		-				
Purgatory Creek Rec Area- Berm/retention area - feasibility/design	\$34,899.00	-	\$34,899.00	-	\$4,634.75	13.28%
Lotus Lake in-lake phosphorus load control	79,225.00	-	79,225.00	-	-	0.00%
Silver Lake Restoration - Feasibility Phase 1	207,208.00	-	207,208.00	776.00	38,830.00	18.74%
Scenic Heights	92,040.00	-	92,040.00	-	2,983.00	3.24%
Hyland Lake in-lake phosphorus load control	20,000.00	-	20,000.00	-	-	0.00%
Duck Lake watershed load	32,120.00	-	32,120.00	-	4,376.00	13.62%
Lotus Lake Kerber Pond	14,380.00		14,380.00		-	0.00%
Duck lake Partnership	235,000.00	-	235,000.00	-	-	0.00%
Subtotal	\$714,872.00	\$0.00	\$714,872.00	\$776.00	\$50,823.75	7.11%
Reserve	\$180,000.00	\$0.00	180,000.00	-	-	0.00%
TOTAL EXPENDITURE	\$7,558,007.00	\$0.00	\$7,558,007.00	\$222,467.33	\$1,358,046.17	17.97%
EXCESS REVENUES OVER (UNDER) EXPENDITURES	\$0.00	\$0.00	\$0.00	(\$216,275.03)	(\$1,287,226.83)	

<sup>\*</sup>Denotes Multi-Year Project - See Table 2 for details

### RILEY PURGATORY BLUFF CREEK WATERSHED DISTRICT Muti-Year Project Performance Analysis - Table 2 June 30, 2021

	Total			Current	Costs	Costs	<b>Total Costs</b>	District's Share	District's Share	
	Lifetime Budget	District funds	Partner Fund	Grants	Year Budget	Month End	Year-to-Date	to Date	<b>Current Year</b>	<b>Future Years</b>
Programs and Projects										
District Wide										
Community Resiliency	\$148,000.00	\$98,000.00	-	50,000.00	\$111,058.00	-	\$7,596.50	\$69,537.57	\$75,000.00	60,000.00
Repair and Maintenance Fund	277,005.00	277,005.00	-	-	212,540.00	-	170.00	89,635.08	-	20,000.00
Wetland Management	200,000.00	200,000.00	-	-	111,248.00	24,464.42	94,714.83	208,466.71	-	70,000.00
Groundwater Conservation	180,000.00	180,000.00	-	-	229,444.00	-	450.00	1,005.85	50,000.00	79,000.00
Opportunity Project*	300,000.00	300,000.00	-	-	317,480.00	-	=	26,165.29	50,000.00	70,000.00
Stormwater Ponds - U of M	106,092.00	64,092.00	42,000.00	-	67,164.00	-	36,719.00	95,646.97	20,000.00	-
Hennepin County Chloride Initiative	120,800.00	19,000.00	-	101,800.00	92,971.00	4,975.00	4,975.00	32,804.77	-	-
Lower Minnesota Chloride Cost-Share	217,209.00	20,000.00	-	197,209.00	217,209.00	-	-	-	-	-
Subtotal	\$1,549,106.00	\$1,158,097.00	\$42,000.00	\$349,009.00	\$1,359,114.00	\$29,439.42	\$144,625.33	\$523,262.24	195,000.00	299,000.00
Bluff Creek										
Bluff Creek Tributary*	\$436,750.00	\$386,750.00	\$50,000.00	-	\$7,251.00	-	-	\$391,498.69		
Wetland Restoration at Pioneer	857,820.00	450,000.00	-	407,820.00	665,285.00	3,395.10	63,662.55	706,199.71	450,000.00	-
Bluff Creek B5 by Galpin	614,000.00	614,000.00			140,000.00	-	-	-	140,000.00	614,000.00
Subtotal	\$1,908,570.00	\$1,450,750.00	\$50,000.00	\$407,820.00	\$812,536.00	3,395.10	\$63,662.55	\$1,097,698.40	\$590,000.00	614,000.00
Riley Creek										
Lake Riley - Alum Treatment 1st dose *	\$560,000.00	\$560,000.00	-	-	\$62,885.00	-	-	\$512,114.57	-	-
Rice Marsh Lake in-lake phosphorus load	150,000.00	150,000.00	-	-	45,636.00	1,458.08	4,158.78	108,523.43	-	170,000.00
Rice Marsh WQ 1	300,000.00	300,000.00	-	-	634,147.00	22,696.50	56,271.80	72,124.30	350,000.00	-
Riley Creek Restoration (Reach E and D3) *	2,168,148.00	1,615,000.00	553,148.00	-	107,046.00	2,189.70	9,234.69	2,237,091.72	40,000.00	-
Upper Riley Creek Stabilization	950,000.00	950,000.00			902,025.00	475.00	27,441.06	75,415.58	100,000.00	-
Middle Riley Creek	45,000.00		45,000.00		192,363.00	5,233.50	72,456.50	72,456.50	-	-
St Hubert	178,865.00		65,000.00	113,865.00	147,063.00	4,001.60	78,054.91	78,054.91	100,000.00	-
Subtotal	\$4,352,013.00	\$3,575,000.00	\$663,148.00	\$113,865.00	\$2,091,165.00	\$36,054.38	\$247,617.74	\$3,155,781.01	\$590,000.00	170,000.00
Purgatory Creek										
Purgatory Creek Rec Area- Berm/retention area - feasibility/design	\$50,000.00	\$50,000.00	-	-	\$34,899.00	-	\$4,634.75	\$19,736.03	-	-
Lotus Lake in-lake phosphorus load control	345,000.00	345,000.00	-	-	79,225.00	-	-	265,773.75	-	345,000.00
Silver Lake Restoration Project WQ1	268,013.00	268,013.00	-	-	207,208.00	776.00	38,830.00	99,635.19	-	-
Scenic Heights	260,000.00	165,000.00	45,000.00	50,000.00	92,040.00	-	2,983.00	210,942.75	-	-
Hyland Lake Internal Load	150,000.00	130,000.00	20,000.00	-	20,000.00	-	-	128,612.41	20,000.00	150,000.00
Duck Lake watershed load	220,000.00	220,000.00	-	-	32,120.00	-	4,376.00	192,255.01	-	-
Subtotal	\$1,293,013.00	\$1,178,013.00	\$65,000.00	\$50,000.00	\$465,492.00	\$776.00	\$50,823.75	\$916,955.14	\$20,000.00	495,000.00
				-						
Total Multi-Year Project Costs	\$9,102,702.00	\$7,361,860.00	\$820,148.00	\$920,694.00	\$4,728,307.00	\$69,664.90	\$506,729.37	\$5,693,696.79	\$1,395,000.00	\$1,578,000.00

### Riley Purgatory Bluff Creek Watershed District Balance Sheet As of June 30, 2021

### **ASSETS**

### **Current Assets**

General Checking-Old National	\$1,608,895.05
Checking-Old National/BMW	23,256.03
Investments-Standing Cash	3,287,085.21
Investments-Wells Fargo	747,184.26
Accrued Investment Interest	7.50
Due From Other Governments	143,280.00
Taxes Receivable-Delinquent	34,792.36
Pre-Paid Expense	31,914.23
Security Deposits	7,244.00

Total Current Assets: \$5,883,658.64

### LIABILITIES AND CAPITAL

### **Current Liabilities**

Accounts Payable	\$319,347.11
Retainage Payable	27,616.74
Withholding Taxes	564.11
Permits & Sureties Payable	679,189.25
Deferred Revenue	34,792.36
Unearned Revenue	183,153.00

Total Current Liabilities: \$1,244,662.57

Capital

Fund Balance-General \$5,926,222.90

Net Income (1,287,226.83)

Total Capital \$4,638,996.07

Total Liabilities & Capital \$5,883,658.64

## RILEY PURGTORY BLUFF CREEK WATERSHED DISTRICT OLD NATIONAL BANK VISA ACTIVITY June 30, 2021

DATE	PURCHASED FROM	AMOUNT	DESCRIPTION	ACCOUNT #	RECEIPT
05/07/21	Verizon Wireless	1,295.73 Telecommunications		10-00-4240	Y
05/12/21	Microsoft	295.70	Monthly Software Subscription	10-00-4203	Y
05/13/21	Kai Sushi Grill Chanhassen	27.02	Meeting Supplies	10-00-4205	N
06/16/21	SP*Stormtech Burnaby BC	315.00	Team Gear	10-00-4321	Y
06/16/21	Foreign Transaction Fee	6.30	Transaction Fee	10-00-4910	Y
06/21/21	Menards Eden Prairie		Warehouse Equipment	10-00-4635	Y
06/21/21	Verizon Wireless	455.05	Telecommunications	10-00-4240	Y
06/25/21	Randys Sanitation	103.18	Monthly Trash & Recycling	10-00-4220	Y
06/28/21	Kowalski's Market		Office Cost	10-00-4205	Y
06/28/21	General Delivery Service		Courier Service	10-00-4280	Y
07/03/21	Intuit	35.00	Monthly Accounting Software	10-00-4203	Y
07/08/21	Zapier Com/Charge Zapier	239.88	Annual Software Subscription	10-00-4203	Y
07/09/21	Forestry Suppliers, Inc.		Office Supplies	10-00-4200	Y
07/10/21	Microsoft		Monthly Software Subscription	10-00-4203	Y
07/10/21	Microsoft		Monthly Software Subscription	10-00-4203	Y
07/14/21	Kowalski's Market		Office Cost	10-00-4205	Y
07/16/21	Amzn Mktp	68.00	Office Equipment	10-00-4635	Y
		\$3,517.29			
06/22/21	Northern Tool Equipment		Field Supplies	20-02-4201	Y
06/22/21	Holiday Stations	25.83	Vehicle Fuel	20-05-4322	Y
06/23/21	Speedway	14.69	Vehicle Fuel	20-05-4322	Y
06/23/21	USPS		Postage	20-08-4280	Y
06/23/21	Holiday Stations		Vehicle Fuel	20-05-4322	Y
06/23/21	Amzn Mktp.		Field Supplies	20-05-4201	Y
06/25/21	Sigma Aldrich US		Field Supplies	20-05-4201	Y
06/28/21	Hach Company		Field Supplies-Chemical	20-05-4201	Y
07/02/21	Hach Company		Field Supplies-Chemical	20-05-4201	Y
07/02/21	Speedway		Vehicle Fuel	20-05-4322	Y
07/07/21	Speedway	0.55	Vehicle Fuel	20-05-4322	Y
07/07/21	The Home Depot		Field Equipment	20-05-4635	Y
07/12/21	Facebook		Event Cost	20-08-4345	Y
07/09/21	Holiday Stations		Vehicle Fuel	20-05-4322	N
07/14/21	Onxmaps.com		DC Software	20-05-4203	Y
07/14/21	Amzn Mktp.		Office Supplies	20-13-4200	Y
07/15/21	Vanillagift.com	55.90	Event Cost	20-08-4345	Y
		01 730 /3	District Wide Tetal		
		\$1,528.63	District-Wide Total		
		\$5,045.92	GRAND TOTAL		



18681 Lake Drive East Chanhassen, MN 55317 952-607-6512 www.rpbcwd.org

### Riley Purgatory Bluff Creek Watershed District Permit Application Review

**Permit No: 2021-012** 

Considered at Board of Managers Meeting: August 4, 2021

Received complete: April 13, 2021

**Applicant:** Dean Lotter, Pulte Homes

Consultant: Mark Rausch, Alliant Engineering

**Project:** Noble Hills: proposed redevelopment of an existing single-family home site for 50 single-

family residential lots. The construction will also disturb the turn lanes and the city trail along Spring Road. Proposed stormwater features include three infiltration basins and one

sediment basin.

**Location:** 9955 Spring Road, Eden Prairie, MN 55347

**Reviewer:** Scott Sobiech, P.E., Barr Engineering

Proposed Board Action							
	ed on the permit report t	that follows an	seconded adoption of the did the presentation of the				
• •	Resolved that the application for Permit 2021-012 is approved, subject to the conditions and stipulations set forth in the Recommendations section of the attached report;						
	esolved, the RPBCWD pro	esident or adm	hat the conditions of approval ninistrator is authorized and behalf of RPBCWD.				
Upon vote, the resolution	ns were adopted,	[VOTE TALLY].					

### **Applicable Rule Conformance Summary**

Rule	Issue		Conforms to RBPCWD Rules?	Comments
С	<b>Erosion Contro</b>	l Plan	See comment.	See rule-specific permit condition C1-C4.
D	Wetland and C	reek Buffers	See comment.	See rule-specific permit condition D1-D2.
J	Stormwater	Rate	Yes.	
	Management	Volume	See comment.	See stipulations 1.
		Water Quality	Yes.	
		Low Floor Elev.	Yes.	
		Maintenance	See comment.	See rule-specific permit condition J1.
		Chloride Management	Yes	
		Wetland Protection	Yes.	
L	Permit Fee		Yes.	\$3,000 received March 22, 2021
M	Financial Assurance		See comment.	The financial assurance is calculated at \$150,030

### **Background**

At the June 2, 2021 meeting the Riley Purgatory Black Creek Watershed District (RPBCWD) considered permit number 2021-015 for the Noble Hills development in Eden Prairie. During the discussion of the permit, the managers expressed the following concerns and need for additional information to make informed decisions to protect the water resources on the site (Riley Creek and an exceptional value wetland):

- Stability of the steep slopes during construction and following fall project build out,
- The effects of land disturbing activities, stormwater management, and vegetation removal/restoration on erosion potential along the proposed slopes,
- The potential for groundwater seeps or springs along the steep slopes on the site,
- The potential for stormwater pollutants such as chloride to migrate toward the water resources.

As a result, the board extended the permit review timeline by 60 days consistent with Minnesota Statutes section 15.99 to allow time for additional information to be provided and considered by the board.

The applicant is planning a low-density residential redevelopment consisting of 50 single-family homes on a 32-acre site in Eden Prairie, Minnesota. The existing site is used as a single-family residence and

tree farm. The existing imperviousness on the site is comprised of a residential structure, driveway and outbuildings. The site features significant varying slopes, and steep slopes constituting a high-risk erosion area as delineated by the District, and most of the site discharges to a wetland which abuts Riley Creek on the western border of the site. The proposed redevelopment into 50 single-family homes will include construction of associated streets, underground utilities, and stormwater features. Three infiltration basins and one sediment basin are proposed to provide stormwater quantity, volume and quality control.

The water resources are within the project site or downgradient of the proposed activities are summarized in the following table. The table also provides a brief explanation of how each resource is implicated in the permit application review process.

### Water resource impacted by project

Water Resource	Projected resource impacts			
Wetland 1	A Wetland Conservation Act (WCA) protected wetland abuts Riley Creek, is downgradient from proposed land-disturbing activities.			
Riley Creek	Creek is downgradient from land-disturbing activities. I			
High Risk Erosion Area Watercourses	One watercourse on the property within a high risk erosion area.			

The project site information is summarized below:

Project Site Information	Area (acres)
Total Site Area	31.98
Existing Site Impervious	0.44
Disturbed Site Impervious Area	0.44 (100%)
Proposed Site Impervious Area	6.49 (>100% increase)
Change in Site Impervious Area	6.05 (>100% increase)
Total Disturbed Area	21.56

The following materials were reviewed in support of the permit request:

- 1. Application received March 15, 2021 (Incomplete notice was sent on March 29, 2021; materials submitted to complete application on April 13, 2021)
- Construction Plan Sheets (37 sheets) dated February 19,2021 (revised April 13, 2021, April 23, 2021, and May 20, 2021), updated Wetland Management Plan sheet (sheet 27) dated May 4, 2021

- 3. Noble Hill Final Plat and Land Alteration Planset, prepared by Alliant Engineering, dated July 21, 2021
- 4. Stormwater Management Study dated March 15, 2021 (Revise April 13, 2021, April 23, 2021, and May 20, 2021)
- 5. Geotechnical Evaluation Report by Braun Intertec dated March 5, 2020
- 6. Wetland Delineation Report received March 15, 2021
- 7. Double Ring Infiltrometer test dated April 6, 2021
- 8. Electronic HydroCAD models received on March 15, 2021 (revise April 13, 2021 and April 23, 2021)
- 9. Electronic MIDS models received on March 15, 2021 (revised April 13, 2021 and April 23, 2021)
- 10. Engineers' opinion of probable cost received April 13, 2021
- 11. Response to RPBCWD review comments received April 13, 2021
- 12. Response to RPBCWD review comments received April 23, 2021
- 13. Noble Hill Development / Standal Property Field Review Observations of Riley Purgatory Bluff Creek Watershed Possible Mapped Stream Locations memo dated May 3, 2021.
- 14. Noble Hill Final Plat and Land Alteration plan set (40 sheets) dated May 20, 2021
- 15. Geotechnical Evaluation, Noble Hill Development Stability and Seepage Analyses prepared by Braun Intertec, dated July 22, 2021
- 16. Noble Hill Additional Hydrologic/Hydraulic Analysis prepared by Alliant Engineering, Inc., dated July 22, 2021.
- 17. HydroCAD models on the interior drainage system received July 22, 2021

### **Rule A: Procedural Requirements**

Because the proposed project includes undertaking an activity for which a RPBCWD permit is required, the applicant must obtain the required permit prior to commencing the activity that is regulated by the District and must conform to the RPBCWD's Procedural Requirements (Rule A).

Rule A, Subsection 2.3 requires that an application be authorized by all property owners must be submitted to the District to obtain a permit. Because the construction of the proposed turn lanes on City of Eden Prairie right of way is part of the project, the applicant provided documentation demonstrating that the necessary land-use rights have been obtained for the proposed activities.

#### Rule C: Erosion and Sediment Control

Because the project will involve 21.56 acres of land-disturbing activity, the project must conform to the requirements in the RPBCWD Erosion and Sediment Control rule (Rule C, Subsection 2.1). The erosion control plan prepared by Alliant Engineering, Inc. includes installation of silt fence and bio-rolls, inlet protection to protect storm sewer catch basins, a rock construction entrance, decompaction of areas compacted during construction, rip-rap at outfalls into infiltration basins, stabilization of steep slopes, and retention of native topsoil onsite. The Erosion and Sediment Control plan sheet indicates that Chad

Onsgard, Pulte Homes (952-229-0723) is responsible for erosion prevention and sediment control for the site.

Alliant Engineering provided HydroCAD model of the interior surface flow conditions of the site in response to concerns raise by the Board at the June 2, 2021 RPBCWD Board meeting. Their analysis considered full project build-out, an interim condition with sparse vegetation, and conditions with reduce catch basin/out capacity in efforts to enhance the proposed designs resiliency to erosion. The analysis simulated the following events: 1-year (2.50"), 2-year (2.87"), 10-year (4.27"), 100-year (7.41"), 500-year (10.40"), projected 10-year mid-21st century (6.6") and the projected 100-year mid-21st century (10.2") rainfall events. As a result of their analysis the applicant is proposing to incorporate the following erosion control measure during construction:

- Adding biorolls along the emergency overflow (EOF) path to further attenuate the potential for erosion.
- Post grading silt fence on the slope above and below the proposed retaining wall,
- Silt fence J-hooks to prevent gully erosion along silt fence perimeter,
- On grade piping of skimmers to the lower sediment basin to allow for no overland flow on steep slopes of skimming discharge,
- Adding flocculant to interim sedimentation basins in the event the sediment is not settling out sufficiently.

Barr's review of Braun Intertec's Stability and Seepage Analysis and Alliant Engineering's Additional Hydrologic/Hydraulic Analysis is presented in the attached Technical Memorandum - Review of Noble Hills Stability and Interior Hydrology Analyses. While Barr concurs with the general findings of analyses prepared by the applicant's consultants, Barr's comments about the analysis methods and design must be addressed to increase the level of confidence in the modeling results presented in their technical memos and the overall resiliency of the proposed development. Because slope stability and minimizing erosion potential from surface runoff are integral to protecting the on-site exceptional value wetland and Riley Creek, the following revisions are needed to address the comments and conform to RPBCWD Rule C:

- C1. The applicant's proposed measures described above must be incorporated onto the construction drawings.
- C2. The Stability and Seepage Analysis and Alliant Engineering's Additional Hydrologic/Hydraulic Analysis must be updated to address RPBCWD's comments in the Technical Memorandum Review of Noble Hills Stability and Interior Hydrology Analyses and submission for RPBCWD's review and approval.
- C3. Incorporation of seepage relief or other mitigation measures to minimize soil loss at the toe of slopes if analysis shows excessive seepage, exit gradients, or subsequent risk of erosion, including but not limited to where potential seeps develop downslope of infiltration basin 1 or at flared end section outlets.

- C4. Modify the construction drawing to increase the proposed projects robustness against potential erosion during large storm events (greater than the Atlas 14, 100-year, 24-hour event) which could lead to slope stability concerns including:
  - a. Revised grading around low points at Osprey and Madelynn to direct all emergency overflows into turf reinforcement mat (TRM) lined channel from both low points
  - b. Increasing inlet capacity at Osprey and Madelynn low points (e.g. high capacity inlets, more inlets)
  - c. Armoring the entire surface overflow route with TRM or other suitable products between infiltration basins 2 and 3 or demonstrate the 500-year event will not spill over the emergency overflow.
  - d. Stabilizing the transition from channelized flow to native vegetated slope at end of proposed TRM channels, especially if velocities exceed 3 fps, or disperse flow to eliminate concentrated flow routes.
  - e. Incorporate measures to ensure pipe joints are be protected against separation and potential erosion.

### Rule D: Wetland and Creek Buffers

Because Riley Creek and a wetland are downgradient from the proposed land disturbing activities, the project must conform to the requirements in the RPBCWD Wetland and Creek Buffers rule (Rule D, Subsection 3). Because the creek and wetland will not be disturbed by the proposed activities, buffers are needed only along the areas downgradient from the land-disturbing activity. The site also features significant varying slopes, and steep slopes constituting a high-risk erosion area (HREA) as delineated by the District.

The MnRAM analysis submitted with the wetland delineation report indicates the wetland is an exceptional value wetland (Appendix D1). Rule D, Subsection 3.1.b.i requires a wetland buffer with an average of 80 feet from the delineated edge of the wetland, minimum 40 feet. The buffer widths are summarized in the Table 4 below. The property boundary and land-disturbing activities are also located upgradient from Riley Creek, which is along the western portion of the property, requiring a 50-foot average, 30-foot minimum buffer, extending 50 feet from each of the upstream and downstream extent of disturbance (Rule D, subsections 3.1.c and 3.2.b.v). Because the required buffer for the creek overlaps and buffer for the exceptional value wetland, the applicant is providing buffer to whichever requirement extends farther upgradient.

In some areas the base buffer required intersects a steep slope as defined in Rule D, subsection 3.2c. In these areas, the buffer must extend to the top of the slope. Because the property encompasses steep slopes within a high risk erosion area, the project must provide for buffers averaging 50 feet wide with minimum width of 30 feet from the thalweg of any watercourse within the high risk erosion area (Rule D, Subsection 2.1b and 3.2bvi). The RPBCWD HREA maps, based on a desk top analysis, identified nine potential watercourse within the HREA on the site. The applicant conducted a site review on May 1, 2021 to identify the presence or absence of existing watercourse within the HREAs and summarized the finding in a May 3, 2021 memorandum (attached for reference). The RPBCWD engineer

also visited the site on May 3<sup>rd</sup> to review the HREA for existing watercourses and erosion. The engineer concurs with the applicant's assertion that there are no visible signs of existing watercourses in eight of the nine potential areas identified on RPBCWD's HREA maps. Because existing watercourse were not observed in the field, buffering requirements do not apply to those eight areas. The RPBCWD engineer also concurs with the applicant's observation of the presence of an existing drainage way located in the southwest corner of the site (identified as location 9 in the applicant's memo). The applicant's proposed buffer for the watercourse within the HREA conforms to the Rule D, Subsection 3.2.b.vi requirements.

Plan sheets submitted by the applicant show buffer that conforms to Rule D, subsection 3.2b. As shown in the table below, the required buffer width to conform to Rule D, subsection 3.2c, is greater than the required buffer width to conform to Rule D, subsection 3.2.b.i, 3.2.b.v and 3.2.b.vi; the width requirements are met.

Wetland	Ruffer	<b>Analysis</b>	Summary
vvetianu	Dullei	MIIAIVSIS	Julilliaiv

Resource ID	RPBCWD Wetland Value	Required Minimum Width <sup>1</sup> (ft)	Required Average Width <sup>1</sup> (ft)	Provided Minimum Width (ft)	Provided Average Width (ft)
Wetland 1 <sup>2</sup>	Exceptional	40	80	40	80.7
Riley Creek	NA	30	50	75	244
HREA 9 <sup>2</sup>	NA	30	50	50	75

<sup>&</sup>lt;sup>1</sup> Average and minimum required buffer width under Rule D, Subsection 3.1.b

Plan documents show that disturbed areas within the buffer area will be maintained with native vegetation and maintained in a natural state (subsection 3.3). As shown on the Wetland Management Plan (Sheet 27), the buffer markers will be placed per District criteria (subsection 3.4). The following revisions are needed to conform to the RPBCWD Rule D:

- D1. A note must be included on the plan sheet indicating the project will be constructed so as to minimize the potential transfer of aquatic invasive species (e.g., zebra mussels, Eurasian watermilfoil, etc.) to the maximum extent possible conforming to Rule D, Subsection 3.6.
- D2. Buffer areas and maintenance requirements must be documented in a declaration recorded after review and approval by RPBCWD in accordance with Rule D, Subsection 3.5. The maintenance declaration must also include an exhibit clearly showing the buffer area and monument locations.

### **Rule J: Stormwater Management**

Because the project will disturb 21.56 acres of land-surface area, the project must meet the criteria of RPBCWD's Stormwater Management rule (Rule J, Subsection 2.1). The criteria listed in Subsection 3.1

<sup>&</sup>lt;sup>2</sup> The buffers for these resources intersect a steep slope and extend to the top of the slope, see attached Wetland Management Plan (sheet 27) for buffer illustration.

will apply to the entire project site because the project will increase the imperviousness of the entire site by more than 100 percent (Rule J, Subsection 2.3).

The developer is proposing construction of three infiltration basins and one sediment basin to provide rate control, volume abstraction and water quality management on the site.

#### Rate Control

In order to meet the rate control criteria listed in Subsection 3.1.a, the 2-, 10-, and 100-year post development peak runoff rates must be equal to or less than the existing discharge rates at all locations where stormwater leaves the site. The applicant used a HydroCAD hydrologic model to simulate runoff rates for pre- and post-development conditions for the 2-, 10-, and 100-year frequency storm events using a nested rainfall distribution, and a 100-year frequency, 10-day snowmelt event. The existing and proposed 2-, 10-, and 100-year frequency discharges from the disturbed site area are summarized in the table below. The proposed project is in conformance with RPBCWD Rule J, Subsection 3.1.a.

Modeled Discharge Location	2-Year Di (cf		10-Year Discharge (cfs)		100-Year Discharge (cfs)		10-Day Snowmelt (cfs)	
	Ex	Prop	Ex	Prop	Ex	Prop	Ex	Prop
Riley Creek	1.3	0.5	2.0	1.0	10.7	4.3	4.1	0.8
SW	0	0	0	0	0.2	0.2	0.4	0.3
Spring Rd Pond	1.5	1.1	2.3	1.7	5.5	4.8	1.6	1.1

### **Volume Abstraction**

Subsection 3.1.b of Rule J requires the abstraction onsite of 1.1 inches of runoff from all new or disturbed impervious surface of the parcel. An abstraction volume of 25,899 cubic feet is required from the 6.49 acres (282,530 square feet) of new and reconstructed impervious area on the site for abstraction.

Soil borings performed by Braun Intertec on September 9, 2019 show that soils in the project area are primarily silty sand with subsurface soils of mainly poorly graded sand. Braun Intertec conducted a double-ring infiltration test at IB-2 resulting in a measured infiltration rate of 19.2 inches per hour (in/hr). The applicant is proposing 6 inches of compost into the design of infiltration basin IB-2 to reduce the infiltration rate below the maximum allowable rate listed in Rule J, Subsection 3.1.b.4 (8.3 in/hr). The engineer concurs with the applicant's design infiltration rate at IB-2 of 4.0 in/hr, which is significantly lower than the measure rate because of the compost amendments. Because of dense tree cover at IB-1 and the proximity to the existing house at IB-3, infiltration testing was not feasible at IB-1 or IB-3. Based on the soils present at IB-1 and IB-3 the engineer concurs with the applicant's use of a design infiltration rate of 4.0 in/hr and 0.8 in/hr respectively. The engineer concurs that the basins will

drawdown within 48 hours (Rule J, subsection 3.1b.3). The table below summarizes the volume abstraction for the site based on the design infiltration rate.

Volume abstraction summary

Required Abstraction Depth (inches)	Required Abstraction Volume (cubic feet)	Provided Abstraction Depth (inches)	Provided Abstraction Volume (cubic feet)
1.1	25,899	1.5	36,388

Sump manholes with baffles and the sedimentation basin will serve as pretreament for runoff into the infiltration basins (Rule J, Subsection 3.1.b.1). Groundwater was encountered in soil boring ST-4 at the proposed infiltration basin (IB-3) at a depth of 19 feet (elevation 745). Groundwater is not encountered at ST-12 and ST-3, which are located at infiltration basins IB-1 and IB-2. The end of boring elevation for ST-12 and ST-3 are 783 and 778, respectively. The following table demonstrates that the proposed design provided adequate separation between the bottom of the infiltration basins IB-1, IB-2, and IB-3 and the groundwater (Rule J, Subsection 3.1.b.2.a). Because soil boring ST-1 stopped at elevation 793, which is only 2 feet below the bottom of infiltration basin IB-1, additional soil investigation will be needed to verify compliance with Rule J subsection 3.1.b.2.

Infiltration Basin	Bottom Elevation (feet)	Groundwater Elevation (feet)	Separation (feet)
IB-1	795	783¹	12
IB-2	806	778 <sup>1</sup>	28
IB-3	757	745	12

<sup>&</sup>lt;sup>1</sup> No groundwater observed at the bottom of the soil boring

Because of existing site constraints at infiltration basins IB-1 and IB-3, infiltration testing was not taken at those BMP locations and it is unclear if the soils have adequate infiltration capacity. Per Rule J, Subsection 3.1.b.2.c measured infiltration capacity of the soils at the bottom of the infiltration systems must be provided. The applicant must submit documentation verifying the infiltration capacity of the soils and that the volume control capacity is calculated using the measured infiltration rate. If infiltration capacity is less than needed to conform with the volume abstraction requirement in subsection 3.1b, design modifications to achieve compliance with RPBCWD requirements will need to be submitted (in the form of an application for a permit modification or new permit).

In addition, the infiltration testing completed at infiltration basin IB-2 resulted in an infiltration rate of 19.2 in/hr which significantly higher than the allowable rate listed in Rule J, Subsection 3.1.b.4 (8.3 in/hr). The plans include a note requiring infiltration testing to ensure the infiltration rates do not exceed the allowable rate. Because the proposed existing soils have a higher than allowable infiltration capacity, performance monitoring for the site will be required to ensure that the project is able to meet the

RPBCWD abstraction criteria. In accordance with Rule J, Subsection 2.6 performance monitoring, and as a stipulation of issuing a permit for this project, the Applicant must monitor the proposed infiltration basins to determine the ability of the system to achieve the design requirements as presented in the design for two years after final site stabilization.

### Water Quality Management

Subsection 3.1.c of Rule J requires the Applicant provide volume abstraction in accordance with 3.1b or least 60 percent annual removal efficiency for total phosphorus (TP), and at least 90 percent annual removal efficiency for total suspended solids (TSS) from site runoff, and no net increase in TSS or TP loading leaving the site from existing conditions. Because the BMPs proposed by the applicant provide volume abstraction that meets the standard in 3.1b, the engineer finds that the proposed project is in conformance with Rule J, Subsection 3.1.c.

### **Low floor Elevation**

All new buildings must be constructed such that the lowest floor is at least two feet above the 100-year high water elevation or one foot above the emergency overflow of a stormwater-management facility according to Rule J, Subsection 3.6a. In addition, a stormwater-management facility must be constructed at an elevation that ensures that no adjacent habitable building will be brought into noncompliance with this requirement, according to Rule J, Subsection 3.6b. The low floor elevation of the homes and the adjacent stormwater management feature is summarized below and shows proposed project is in conformance with Rule J, Subsection 3.6.

Lot Riparian to Stormwater Facility	Low Floor Elevation of Building (feet)	Adjacent Stormwater Facility	100-year Event Flood Elevation of Adjacent Stormwater Facility (feet)	Freeboard to 100-year Event (feet)
Blk 3, Lot 26	816	Sedimentation Pond	799.44	16.56
Blk 1, Lot 1	800.9	IB-1	799.41	1.49 <sup>1</sup>
Blk 3, Lot 6	853.6	IB-2	809.49	44.11
Blk 3, Lot 7	858.8	IB-2	809.49	49.31
Blk 3, Lot 8	863.5	IB-2	809.49	54.01
Blk 3, Lot 9	860	IB-2	809.49	50.51
Blk 3, Lot 10	854.4	IB-2	809.49	44.91
Blk 3, Lot 11	848.4	IB-2	809.49	38.91
Blk 3, Lot 12	842.4	IB-2	809.49	32.91
Blk 3, Lot 13	826.0	IB-2	809.49	16.51
Blk 3, Lot 14	820	IB-2	809.49	10.51
Blk 3, Lot 15	815.2	IB-2	809.49	5.71
Blk 3, Lot 16	810.2	IB-3	762.7	47.5
Blk 3, Lot 17	806.9	IB-3	762.7	44.2
Blk 3, Lot 18	803.9	IB-3	762.7	41.2
Blk 3, Lot 19	804.4	IB-3	762.7	41.7
15559 Lilac Dr	819 <sup>2</sup>	IB-1	799.41	19.59
15561 Lilac Dr	819²	IB-1	799.41	19.59
15563 Lilac Dr	820 <sup>2</sup>	IB-1	799.41	20.59

Lot Riparian to	Low Floor	Adjacent Stormwater	100-year Event Flood	Freeboard to
Stormwater	Elevation of	Facility	Elevation of Adjacent	100-year
Facility	Building (feet)		Stormwater Facility (feet)	Event (feet)
15565 Lilac Dr	820 <sup>2</sup>	IB-1	799.41	20.59

<sup>&</sup>lt;sup>1</sup>Because the low floor elevation of Block 1, Lot 1 (800.9 ft) is greater than 1-foot above the emergency overflow of the adjacent stormwater management facility, the proposed low floor conforms to Rule J, subsection 3.6a.

### **Maintenance**

Subsection 3.7 of Rule J requires the submission of a maintenance plan. All stormwater management structures and facilities must be designed for maintenance access and properly maintained in perpetuity to assure that they continue to function as designed.

J1. Permit applicant must provide a maintenance and inspection declaration. A maintenance declaration template is available on the permits page of the RPBCWD website. (http://www.rpbcwd.org/permits/). A draft declaration must be provided for District review prior to recording.

### **Chloride Management**

Subsection 3.8 of Rule J requires the submission of chloride management plan that designates the individual authorized to implement the chloride management plan and the MPCA-certified salt applicator engaged in implementing the plan. The RPBCWD chloride-management plan requirement applies to the streets and common areas of the project site, but not the individual single-family homes. Because the streets within the proposed residential development will be dedicated to the city as public right of way and therefore maintained by Eden Prairie and the city has provided its chloride management plan and its designated state-certified chloride applicator is Eden Prairie's Streets Division Manager Larry Doig, the proposed development conforms with Rule J, subsection 3.8.

### **Wetland Protection**

Because the proposed activities discharge to a protected wetland (Wetland 1) on the site and alter the discharge the wetland receives from the site, the proposed activities must conform to RPBCWD wetland protection criteria (Rule J, subsection 3.10). Wetland 1 falls in the exceptional value category. The following table summarizes the allowable change in bounce and inundation duration from Table J1.

Summary of allowable impacts on onsite wetland from Rule J, Table J1

Wetland Value/ Waterbody	Permitted Bounce for, 10-Year Event		Inundation Period for 10-Year Event	Runout Control Elevation
High	Existing	Existing	Existing	No change

Because wetland 1 is on slopes and is not an enclosed natural depression, bounce and inundation periods cannot be estimated. As a surrogate to support compliance with the bounce and inundation criterion the applicant has demonstrated, and the engineer concurs, that the proposed flow rate and

<sup>&</sup>lt;sup>2</sup>The low floor of the existing structures adjacent to IB-1 were estimated by subtracting 10 feet from the lowest adjacent grade taken from available topographic information.

volumes flowing towards wetland 1 are slightly less than the existing flows. The reduction in the 10-year runoff volume reaching the wetland is roughly 784 cubic feet. Distributing this volume over the wetland area results an immaterial change in depth. Therefore, the project is in conformance with Rule J, subsection 3.10a.

Rule J, subsection 3.10b requires discharge from regulated disturbed areas be treated to meet at least 75 percent annual removal efficiency for phosphorus and 90 percent annual removal efficiency for total suspended solids prior to discharge to an exceptional value wetland. As summarized in the water quality analysis in table below, the portion of the site runoff tributary to Wetland 1 will be treated by two infiltration basins to provide 98% TSS and 98% TP removal prior to discharging to the wetland in accordance with Rule J, subsection 3.10b.

Annual TSS and TP removal prior to discharging to Wetland 1

Pollutant of Interest	Regulated Site Loading (lbs/yr)	Required Load Removal (lbs/yr)	Provided Load Reduction (lbs/yr)
Total Suspended Solids (TSS)	2,142	1,923 (90%)	2,106 (98%)
Total Phosphorus (TP)	11.8	8.8 (75%)	11.6 (98%)

### **Rule L: Permit Fee Deposit:**

The RPBCWD permit fee schedule adopted in February 2020 requires permit applicants to deposit \$3,000 to be held in escrow and applied to cover the \$10 permit-processing fee and reimburse RPBCWD for permit review and inspection-related costs and when a permit application is approved, the deposit must be replenished to the applicable deposit amount by the applicant before the permit will be issued to cover actual costs incurred to monitor compliance with permit conditions and the RPBCWD Rules. A permit fee deposit of \$3,000 was received on March 22, 2021.

### **Rule M: Financial Assurance:**

Rules C: Silt fence and bio-logs:8,720 L.F. x \$2.50/L.F. =
Inlet protection: 34 x \$100 =\$3,400
Rock Entrance: 1.0 x \$900 =\$900
Restoration: 21.56 acres x \$2,500/acre =\$53,900
Rules J: Stormwater Management Facilities: \$45,112 x 125% of engineer's opinion of cost=\$56,390
Contingency (10%)
Total Financial Assurance\$150,030

### **Applicable General Requirements:**

1. The RPBCWD Administrator and Engineer shall be notified at least three days prior to commencement of work.

- 2. Construction must be consistent with the plans, specifications, and models that were submitted by the applicant that were the basis of permit approval. The date(s) of the approved plans, specifications, and modeling are listed above and on the permit. The granting of the permit does not in any way relieve the permittee, its engineer, or other professional consultants of responsibility for the permitted work.
- 3. The grant of the permit does not relieve the permittee of any responsibility to obtain approval of any other regulatory body with authority.
- 4. The issuance of this permit does not convey any rights to either real or personal property, or any exclusive privileges, nor does it authorize any injury to private property or any invasion of personal rights, nor any infringement of federal, state, or local laws or regulations.
- 5. In all cases where the doing by the permittee of anything authorized by this permit involves the taking, using or damaging of any property, rights or interests of any other person or persons, or of any publicly owned lands or improvements or interests, the permittee, before proceeding therewith, must acquire all necessary property rights and interest.
- 6. RPBCWD's determination to issue this permit was made in reliance on the information provided by the applicant. Any substantive change in the work affecting the nature and extent of applicability of RPBCWD regulatory requirements or substantive changes in the methods or means of compliance with RPBCWD regulatory requirements must be the subject of an application for a permit modification to the RPBCWD.
- 7. If the conditions herein are met and the permit is issued by RPBCWD, the applicant, by accepting the permit, grants access to the site of the work at all reasonable times during and after construction to authorized representatives of the RPBCWD for inspection of the work.

### **Findings**

- 1. The proposed project includes the information necessary, plan sheets and erosion control plan for review.
- 2. The proposed project will conform to Rules C, D and J if the Rule Specific Permit Conditions listed above are met.

### **Recommendation:**

Approval of the permit issuance contingent upon:

- 1. Continued compliance with General Requirements.
- 2. Financial Assurance in the amount of \$150,030.
- 3. The applicant providing documentation demonstrating that the necessary land-use rights have been obtained for the proposed activities within right of way.
- 4. Revision of Braun Intertec's Stability and Seepage Analysis and Alliant Engineering's Additional Hydrologic/Hydraulic Analysis to address RPCWD's comments and submission for RPBCWD's review and concurrence.

- 5. Incorporation of seepage relief or other mitigation measures to minimize soil loss at the toe of slopes if analysis shows excessive seepage, exit gradients, or subsequent risk of erosion, including but not limited to where potential seeps develop downslope of infiltration basin 1 or at flared end section outlets.
- 6. Submission to RPBCWD of updated drawings that:
  - a. Incorporate the applicant's proposed additional erosion control measures described in the Rule C analysis.
  - b. Revise grading around low points at Osprey and Madelynn to direct all emergency overflows into turf reinforcement mat (TRM) lined channel from both low points
  - c. Increase inlet capacity at Osprey and Madelynn low points (e.g. high capacity inlets, more inlets)
  - d. Armor the entire surface overflow route with TRM or other suitable products between infiltration basins2 and 3 or demonstrate the 500-year event will not spill over the emergency overflow.
  - e. Stabilize the transition from channelized flow to native vegetated slope at end of proposed TRM channels, especially if velocities exceed 3 fps, or disperse flow to eliminate concentrated flow routes.
  - f. Incorporate measures to ensure pipe joints are protected against separation subsequent potential erosion.
- 7. Receipt in recordation a maintenance declaration for the stormwater management facilities and buffers. Drafts of any and all documents to be recorded must be approved by the District prior to recordation.

By accepting the permit, when issued, the applicant agrees to the following stipulations:

- 1. Per Rule J, Subsection 3.1.b.ii measured infiltration capacity of the soils at the bottom of the infiltration systems IB-1 and IB-3 must be provided. The applicant must submit documentation verifying the infiltration capacity of the soils and that the volume control capacity is calculated using the measured infiltration rate. If infiltration capacity is less than needed to conform with the volume abstraction requirement in subsection 3.1b, design modifications to achieve compliance with RPBCWD requirements will need to be submitted (in the form of an application for a permit modification or new permit).
- 2. Per Rule J Subsection 4.5, upon completion of the site work, the permittee must submit as-built drawings demonstrating that at the time of final stabilization, all stormwater management facilities conform to design specifications and function as intended and approved by the District. As-built/record drawings must be signed by a professional engineer licensed in Minnesota and include, but not limited to:
  - a) the surveyed bottom elevations, water levels, and general topography of all facilities;
  - b) the size, type, and surveyed invert elevations of all stormwater facility inlets and outlets;
  - c) the surveyed elevations of all emergency overflows including stormwater facility, street, and other;
  - d) other important features to show that the project was constructed as approved by the Managers and protects the public health, welfare, and safety.
  - e) photographic evidence of buffer marker locations indicated by permanent, freestanding markers in accordance with Rule D, Subsection 3.4 criteria.

- 3. Providing the following additional close-out materials:
  - a) Documentation that constructed infiltration and filtration facilities perform as designed.
     This may include infiltration testing, flood testing, or other with prior approval from RPBCWD
  - b) Documentation that disturbed pervious areas remaining pervious have been decompacted per Rule C.2c criteria
- 4. The work on the Noble Hills parcel under the terms of permit 2021-012, if issued, must have an impervious surface area and configuration materially consistent with the approved plans. Design that differs materially from the approved plans (e.g., in terms of total impervious area) will need to be the subject of a request for a permit modification or new permit, which will be subject to review for compliance with all applicable regulatory requirements.
- 5. Because the proposed existing soils have a higher than allowable infiltration capacity, performance monitoring for the site will be required to ensure that the project is able to meet the RPBCWD abstraction criteria has been proposed. In accordance with Rule J, Subsection 2.6 performance monitoring, and as a stipulation of issuing a permit for this project, the Applicant must monitor the proposed infiltration basins to determine the ability of the system to achieve the design requirements as presented in the design for two years after final site stabilization. If it is determined that the system is not performing as designed, property owner will need to submit a revised design and construction plan to demonstrate that the design criteria are achieved.



### **Technical Memorandum**

**To:** Board of Managers and Interim Administrator Jeffery

From: Barr Engineering Co. (Joel Swenson, PE; Jennifer Koehler, PE; and Evan Christianson,

PG)

Subject: Technical Review of Noble Hills Stability and Interior Hydrology Analyses

**Date:** July 30, 2021

**Project**: 23270053.14 PRMT 0267

At the June 2, 2021 meeting the Riley Purgatory Bluff Creek Watershed District (RPBCWD) considered permit number 2021-012 for the Noble Hills development in Eden Prairie. During the discussion of the permit, the managers expressed the following concerns and need for additional information to make informed decisions to protect the water resources on the site (Riley Creek and an exceptional value wetland):

- Stability of the steep slopes,
- The effects of land disturbing activities, stormwater management, and vegetation removal/restoration on erosion potential along the proposed slopes,
- The potential for ground water seeps or springs along the steep slopes on the site,
- The potential for stormwater pollutants such as chloride to migrate toward the water resources.

As a result, the board extended the permit review timeline by 60 days consistent with Minnesota Statutes section 15.99 to allow time for additional information to be provided and considered by the board.

Following the June Board meeting and subsequent meetings with district staff, Barr Engineering Co. (Barr) developed a recommended scope of work to develop information to aid in addressing the managers' concerns. The draft scope was presented to the City of Eden Prairie and the applicant on June 23<sup>rd</sup>. The applicant subsequently worked with their consultants (Braun Intertec and Alliant Engineering) to develop a slope stability analysis and analyze the interior drainage and erosion potential within the proposed Noble Hills development. The purpose of this memo is to summarize Barr's review of the technical information submitted. The assessment consisted of reviewing the following materials:

- 1. Geotechnical Evaluation, Noble Hill Development Stability and Seepage Analyses prepared by Braun Intertec, dated July 22, 2021
- Noble Hill Additional Hydrologic/Hydraulic Analysis prepared by Alliant Engineering, Inc., dated July 22, 2021.
- 3. Noble Hill Final Plat and Land Alteration Plan Set, prepared by Alliant Engineering, dated 7-21-21
- 4. Noble Hill, Eden Prairie, MN, Final Plat and Land Alteration Plan Set, prepared by Alliant Engineering, Inc., dated May 20, 2021.

To: Board of Managers and Interim Administrator Jeffery

From: Barr Engineering Co. (Joel Swenson, PE; Jennifer Koehler, PE; and Evan Christianson, PG)

Subject: Technical Review of Noble Hills Stability and Interior Hydrology Analyses

**Date:** July 30, 2021

Page: 2

- 5. Noble Hill Storm Water Management Study, Eden Prairie, MN, prepared by Alliant Engineering, Inc., dated May 20, 2021.
- 6. Noble Hill Development/Standal Property Memorandum of Field Review Observations of Riley Purgatory Bluff Creek Watershed Possible Mapped Stream Locations, prepared by Alliant Engineering, Inc., dated May 3, 2021.
- 7. Geotechnical Evaluation Report, Standal Property, Spring Road and June Grass Lane, Eden Prairie, MN, prepared by Braun Intertec, dated October 10, 2019 (B1909967).
- 8. Supplemental Soil Borings, the Overlook Residential Development, prepared by Braun Intertec, dated March 5, 2020 (B1909967.00).
- 9. Engineering Evaluation, Noble Hill Residential Development, prepared by Braun Intertec, dated May 26, 2021 (B1909967.01).

### **Summary of Findings**

In general, Barr concurs with the approach and findings presented in Braun Intertec's Stability and Seepage Analysis and Alliant Engineering's Additional Hydrologic/Hydraulic Analysis. Below is a list of key findings from the submitted analyses:

- 1. While no seeps and springs were observed on the property during the applicant's consultant site review, the area has received below normal precipitation which can directly impact the presence/absence of seeps.
- 2. Soil borings show that soils in the project area are primarily silty sand with subsurface soils of mainly poorly graded sand.
- 3. Soil borings and piezometer readings generally place groundwater at or below elevation 745 feet.
- 4. The stability analysis revealed the proposed slopes result in factors of safety (FOS) against slope failure greater than 1.5. Note that a FOS of 1.0 is on the verge of failure and the higher the number, the more stable the slope is estimated to be. Typical design standards would look for FOS of 1.5 or greater in drained, sandy conditions (such as this site).
- 5. The stability of the proposed retaining walls was not reviewed. However, the City of Eden Prairie requires that all retaining walls over 4 feet high be designed and certified by a professional engineer as part of their approval process.
- 6. The interior drainage analysis revealed the potential for runoff to spill over the emergency overflows if catch basins plug or during extremely large storm events (e.g., 500-year event). This has the potential to produce erosive surface flow velocities to exceeding 14 feet per second (fps). To mitigate against the erosive flow velocities, the plans were revised to show Enkamat R45, a permanent turf reinforcing mat (TRM) on the emergency overflow swales between homes, within drainage and utility easements. The TRM is capable of withstanding velocities of 30 fps for 60 minutes when fully-vegetated. In an unvegetated condition the Enkamat R45 (TRM) is capable of withstanding velocities of 16 fps for 60 minutes, thus providing erosion protection prior to vegetation establishment. There is concern about the erosive conditions at the transition from the TRM lined channel to the downstream slope.

To: Board of Managers and Interim Administrator Jeffery

From: Barr Engineering Co. (Joel Swenson, PE; Jennifer Koehler, PE; and Evan Christianson, PG)

Subject: Technical Review of Noble Hills Stability and Interior Hydrology Analyses

Date: July 30, 2021

Page: 3

- 7. The proposed stormwater management system does provide for stormwater pollutant removals of phosphorus and total suspended solids meeting RPBCWD regulatory requirements.
- 8. Chloride use within the development site will be managed by the City of Eden Prairie and only applied in accordance with the approved chloride management plan.

While Barr concurs with the general findings of the analysis, Table 1 and Table 2 summarize several comments that should be addressed to increase the level of certainty in the modeling results presented in the technical memos and the overall resiliency of the proposed development. Barr discussed many of these items with the applicant's consultants during virtual meetings on July 28th and 29th. Based on Barr's professional judgement, it is not anticipated that the revisions required to address Barr's comments would change our assessment of the submittal. Barr understands that the applicant's consultants are working on updating their respective analysis and memos to address these comments.

Table 1 Comments relate to slope seepage and stability analysis

Comment	Likelihood of significantly impacting outcome
Rerun stability analyses with expanded entry limits to verify the minimum factor of safety values were identified. If certain slope stability runs were completed to highlight scenarios, then that should be noted. It is standard practice to analyze and present the lowest	Low
factor of safety for a slope configuration. Please provide results.  Optimized slip surfaces were presented, and several failure surfaces	Low
were concave. Please provide justification for presenting optimized failure surfaces with concave failure geometry.	
Include a list of assumed boundary conditions for seepage models. What is/are the references for these boundary conditions?	Low
Seepage results do not depict head contours, so it is not possible to assess how seepage flows through soil. This is particularly relevant for transient analysis where two constant head water boundaries are incorporated. Please provide head contours.	Low
There is not enough data to support blanket assumption that groundwater levels are steady given that very little precipitation (drought conditions) has occurred over of the course of this study. Please comment.	Low
Reference to groundwater rising near the toe was made in the document. However, there's no mention in the document if any seeps were simulated. Plot and comment on exit gradients and flux due to seepage. Were any critical exit gradients identified from the analysis?	Moderate
What are the stability impacts if segments of the slope are removed due to erosion? How does the factor of safety (slope stability and exit gradients) change?	Moderate-Plans modified to reduce erosion potential
It is not clear which stability case results are from which seepage analysis. Please clarify.	Low
Was slope stability calculated for each time-step of the transient seepage analysis? If so, clarify and explain in the report. If not, provide more discussion of the transient seepage analysis.	Low

To: Board of Managers and Interim Administrator Jeffery

From: Barr Engineering Co. (Joel Swenson, PE; Jennifer Koehler, PE; and Evan Christianson, PG)

**Subject:** Technical Review of Noble Hills Stability and Interior Hydrology Analyses

**Date:** July 30, 2021

Page: 4

Neither of the upgradient borings or piezometers exte	ended to Low
groundwater (ST-12 and ST-14). So, groundwater ele-	vations in the
eastern areas of the site are unknown. Please commer	nt on model
boundary conditions.	

### Table 2 Comments relate to hydrologic/hydraulic analysis

Comment	Likelihood of significantly impacting outcome
Typical retaining wall section with swale does not show TRM along swale and shows channel 0.95 deep. Other TRM swale detail shows swale to be 0.5 feet deep and 6 ft at top width. The plans should be revised to reflect a TRM swale with the modeled dimensions to fully accommodate the 500-year flow depths – if swale will vary in dimension, the plans should have several sections showing swale details.	Low
The HydroCAD model suggest that the catch basins modeled at the low points on Madelynn and Osprey are overestimating the flow area (3.74 SF) available for a R-3067-V grate (2.4 SF) – model should be updated to reflect R-3067-V flow area for each catch basin or design should be modified to provide higher capacity inlets or more inlets (and model updated appropriately.	Low
Emergency overflows (EOF) from street low points on Madelynn and Osprey is provided by an overland swale between homes, within easement, stabilized with permanent turf reinforcement mat (TRM - Enkamat R45). There is concern about erosion potential at the discharge point from TRM channel (due to high velocity and channelized flow onto slope. Outline the plan to stabilize the transition from TRM channel/channelized flow to native vegetation with high velocity (>3 fps) along the retaining wall swale.	Moderate
How is slope downstream of the EOF of each infiltration basin stabilized. There appears to be areas were the riprap transitions to native vegetation at a similar slope. Those transitions and downgradient slopes must be analyzed to ensure these is minimal erosion potential.	Moderate
Confirm construction phasing and that infiltration basins will be fully constructed as part of Phase 1.	Low
To increase system resiliency against catch basin plugging which could results in overflows occurring at additional locations, please verify the anticipated flow direction, rates, and velocities. Under the plugging scenario at both the low points on Madelynn and Osprey, during larger events, the estimate peak runoff elevation appears to reach an elevation where the flow will not only spill into the proposed TRM channel, but may also flow between adjacent homes. What flows/velocities are expected in these areas. May require revising grading to direct all emergency overflows into TRM lined channel, providing higher capacity inlets at the low points to reduce overflows, or require stabilization of additional slopes with TRM.	Low
Complete a model run looking at plugged outlet conditions for infiltration basins. Outline the plan to stabilize the transition from the proposed riprap EOF which currently ends midslope to native vegetation with high velocity (>3 fps).	Moderate

To: Board of Managers and Interim Administrator Jeffery

From: Barr Engineering Co. (Joel Swenson, PE; Jennifer Koehler, PE; and Evan Christianson, PG)

Subject: Technical Review of Noble Hills Stability and Interior Hydrology Analyses

**Date:** July 30, 2021

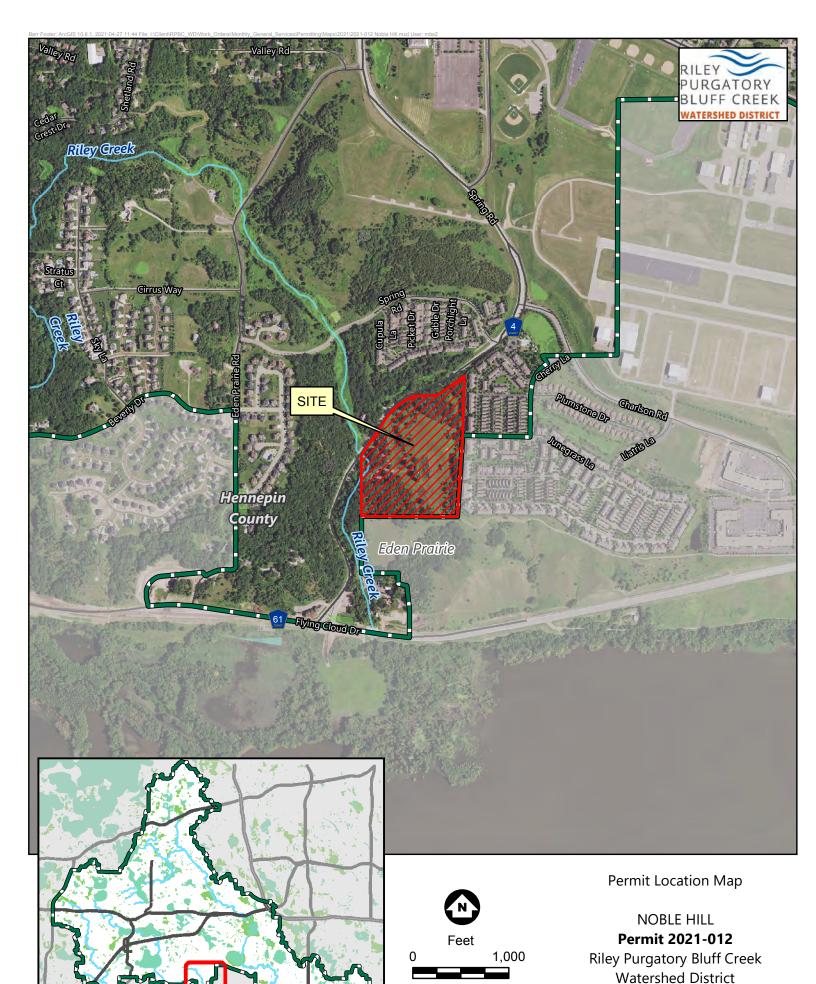
Page: 5

Comment	Likelihood of significantly impacting outcome
Revise design to tie pipe joints on all steeper sections of pipe within slopes downstream of the Madelynn and Osprey low points	Moderate

### Conclusions

Based on the information reviewed and with the understanding that the above comments are being addressed, Barr's professional engineers and geologist reviewing the materials conclude:

- The slope stability factor of safety values are consistent with industry standards.
- Minor design revisions must be considered to minimize soil loss at the toe of slopes where
  modeling indicates potential seeps could develop downslope of infiltration basin 1 or at
  apron/outlets.
- Several minor design revisions must be considered to increase the proposed projects robustness against potential erosion during large storm events (greater than the Atlas 14, 100-year, 24-hour event). The additional measure will help the proposed project be more resilient to interior flows and reduce erosion potential. A couple examples include:
  - Revised grading around low points Osprey and Madelynn to direct all emergency overflows into TRM lined channel from both low points
  - Increasing inlet capacity at Osprey and Madelynn low points (e.g. high capacity inlets, more inlets, etc.)
  - Armoring the entire surface overflow route with TRM between infiltration basins 2 and
     3. or demonstrate the 500-year event will not spill over the emergency overflow.
  - Stabilizing the transition from channelized flow to native vegetated slope at end of proposed TRM channels, especially if velocities exceed 3 fps, or disperse flow to eliminates concentrated flow routes.
  - o Requiring the pipe joints be protected against separation and potential erosion.



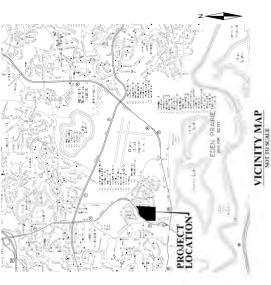
NOBLE HILL







# EDEN PRAIRIE, MINNESOTA NOBLE HILL



SHEET INDEX	
COVER SHEET EXISTING CONDITIONS SURVEY	SURVEY
DETAILS SITE PLAN	
GRADING AND DRAINAGE PLAN	GEPLAN
INFILTRATION BASIN P	INFILTRATION BASIN PLAN AND CROSS SECTION
EROSION CONTROL AND SEDIMENT PLAN	D SEDIMENT PLAN
EROSION CONTROL AN	EROSION CONTROL AND SEDIMENT NOTES AND DETAILS
SANITARY SEWER AND WATERMAIN PLAN	WATERMAIN PLAN
SANITARY SEWER AND	SANITARY SEWER AND WATERMAIN PLAN AND PROFILES
STORM SEWER PLAN	
STREET AND STORM SE	STREET AND STORM SEWER PLAN AND PROFILES
INTERSECTION DETAILS	S
WETLAND MANAGEMENT PLAN	NT PLAN
TREE REPLACEMENT PLAN	AN
TREE PRESERVATION PLAN	LAN
EXISTING TREE INVENTORY	ORY
SPRING BOAD IMPROVEMENTS	MENTS

2-5 6-7 8-10 11-13



## DEVELOPER

PULTE HOMES
7500 FLYING CLOUD DRIVE
SUITE 670
EDEN PRAIRE, MN, 55344
PH: 952-229-0733
CONTACT: PAUL HEUER

### CONSULTANT

ALLIANT ENGINEERING, INC. 733 MARQUETTE AVENUE. SUITE 700 MINNEAPOLIS, MN 55402 PH 612-758-3080 FX: 612-758-3099

### ENGINEER

MARK RAUSCH LICENSE NO. 43480 EM: mrausch@allian-inc

### SURVEYOR

PETER GOERS LICENSE NO. 44110

MARK KRONBECK LICENSE NO. 26222

# LANDSCAPE ARCHITECT












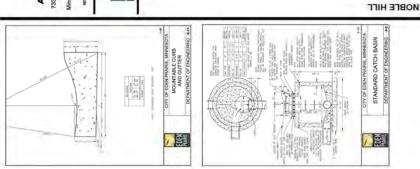


QUALITY ASSURANCE/CON MARK RADSON, PT

9

6 of 41







her up authority in the transmission with the first person of the transmission of the most to the first planes and the most to the first to the firs

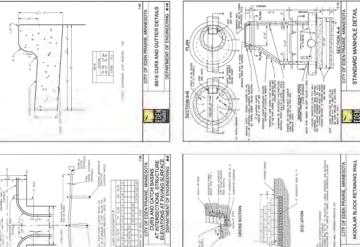
WANTED THE STATE OF THE STATE O

1.5


DEPARTMENT OF ENGINEERING ...

RESIDENTIAL DRIVEWAY ENTRANCE

CITY OF EDEN PRARIE, MINNESOTA



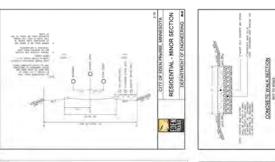





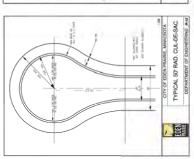
TYPICAL WALKWAY SECTION
DEFARTMENT OF ENGINEERING BIM

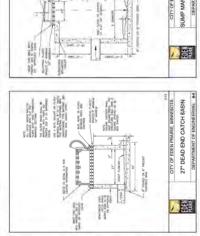
CITY OF EDEN PRURIE, MINNESOTA

BITUMNOUS BIKE/PED SECTION









1 3

SUMP MANHOLE OR CATCH BASIN DEPARTMENT OF ENGINEERING 877

CITY OF EDEN PRAIRIE, MINNESOTA

CLARE CASTINGS SHALL HAR SQUARE RINGS. THE FLAT TOP THALL HARE A SQUARE OFFERED.


COTT.

COTT. SEE THAT THE TOTAL THE

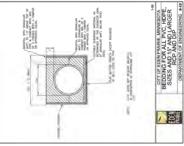
7 of 41

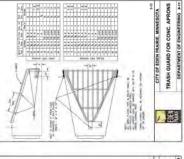
ALLIANT
733 Marquist Avenue
Suite 700
Minnagous, MN 5402
612/763.3000
WWW.alliant-inc.com



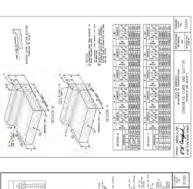





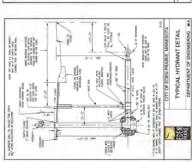


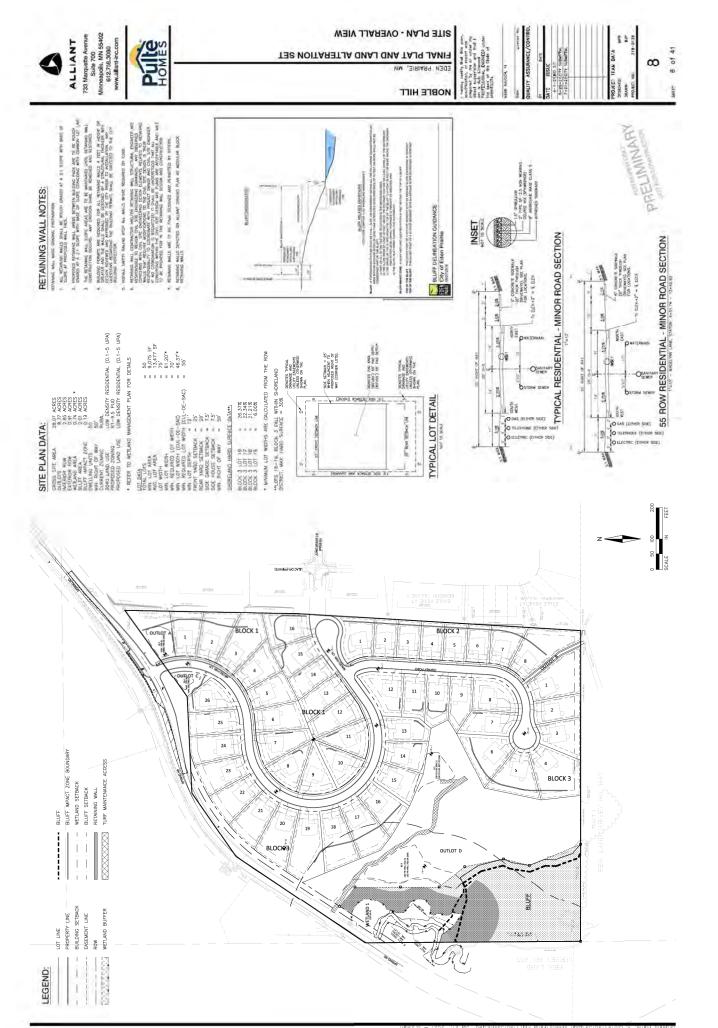






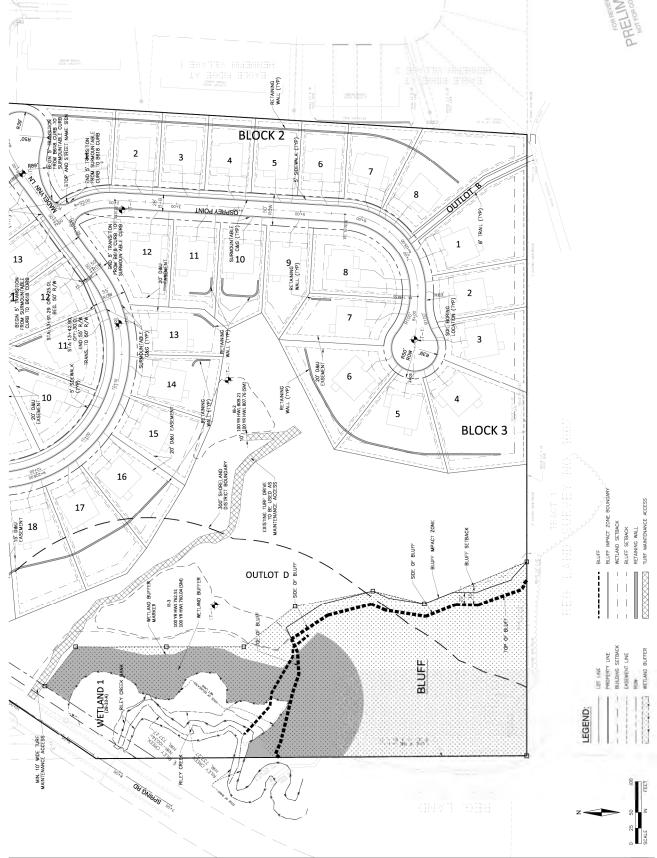






ALLIANT
733 Marqueta Avenue
Surie, 700
Minneapolis, MN 55402
612,758,3000
www.allani-en.com A WHIN - NAJA HTIS 9 of 41 THE PLAT AND LAND ALTERATION SET 6 NOBLE HILL JUNE GRASS LN (PRIVATE) (STAVIRY) RG DAJLI RETAINING WALL TYP) MONUMENT SIGNAGE LOCATION R39, BLOCK 1 16 SOIL BORING LOCATION (TYP) FROM SURMOUNTABLE CURB TO B618 CURB 3 15 NT NNV BOM & D<sub>E</sub> 14 gg 14 1 Series Se 26 NATIBOX CLUSTER (36) 5 13 SIGN C (SEE SPRING ROAD IMPROVEMENTS) SIGN D (SEE SPRING ROAD IMPROVEMENTS) TURN LANES SHOWN ARE CONCEPTUAL. FINAL DESIGN TO BE COORDINATED HENNEPIN COUNTY AND CITY BLOCK THE SHAPE OF SK-6+02.04. 1001-25.04. 1540-30' R/W 20' D&U EASEMENT 25 STAT 3 + 42.90 OFF: 30:01 END 55' R/W 24 STA: 8+51.74 OFF 30.0. BEG. 55 R/W 20' D&U 8 23 9 22 16 21 17 20 18. D&U 19 WETLAND SETBACK - 300' SHORELAND DISTRICT BOUNDARY SIGN A (SEE SPRING ROAD IMPROVEMENTS) BLOCK-3 LEGEND: MIN. 10' WIDE TURE MAINTENANCE ACCESS

ALLIANT
738 Marqueta Averue
Suite 700
Minnagols, MN 5402
612.785.3000
www.allant-inc.com SITE PLAN - VIEW B FINAL PLAT AND LAND ALTERATION SET NOBLE HILL HENNEHM WILLAGE 1 -RETAINING WALL (TYP) FROM SURMOUNTABLE CURB TO B618 CURB BLOCK 2 2 3 5 50' R&W SURMOUNTABLE C&G (TYP) 12 11 13 RETAINING WALL (TYP) 8 13+91.29 OF 25.0L BEG. 50' R/W STA: 13+4290 OFF: 30:00 END 55' R/W SURMOUNTABLE C&G (TYP) 13 P. 850° R.39° (873°) 14 5 BLOCK 3 15 16







ALLIANT

START DE CONSTRUCTION.

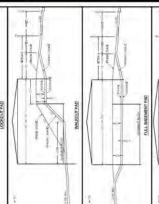
4, AL MANORIBERTS TO CONFORM WITH CITY, AND COUNTY OR STATE CONSTRUCTOR STANDARDS SPECIFICATION, LATEST FORTON

6. CORPORATION TO KEEP & LEBYS OF THE EMERGING CONTROL, PLAN ON SITE. ALL TIMES.

ALT PRESIDE CRADES SHALL SLOPE, ARRY FROM PROPOSED BLACKNOS AT MANNE SHOWS STORY OF STORY 2. THE CONTRACTOR SHALL REEP THE ADACTOR SCHOOLS THELL OF DEBRIS MANAGEMENT OF THE CHAT AND MITTERSTED. OF ADDRESSED WITH THE MEDICAL STATE OF THE CHAT AND MITTERSTED.

GRADING NOTES:





9 PROS TO STANTING CONCESSION, THE CONTRIBUTION SHALL TENTRAL STANDARD TO STANDARD THE CONTRIBUTION OF THE CONTRIBUTION OF THE PROPERTY OF THE CONTRIBUTION OF THE PROPERTY OF 10. INVEDIMENT FOLIAMING ONAUTH OF (3rt OR DISEATEN) SOE SLOPES AND DEMANDE STATES, MOOT FREED HAMPET OF OTHER APPROVED SOIL STANLING KITTOFOL REPORTING THE TOCKNESS SHALL FOR AFFORMED OF TOCKNESS SHALL FOR AFFORMED OF T

STOCKPOLE PERMITTES MAST BE PARTICIPED WITH SLIT FEMOL. CONSTITUTE TO DESTENDED NOT TELLED PROJECT MANAGE FOR SOLUTION REQUIREMENTS AND TELLED REQUIREMENTS. 5. WHICH WADONG ING SHALL III. INCRUED AT ALL CONST

100

12 dates to socialistic solutions interpreted state (same) for ALL Defense included Confed Localization, social models assured to solutions contained to solutions observed the solution reference one of the solutions of the solu 13. TOP ALL RETAINED, MALS 4 FIFT IN HIGHER DR DELETED AND THE WALLS NOT THE OFFICE OF THE PROPERTY WITH DESCRIPTION OF A PROPERTY OF THE OFFICE OFFICE OF THE OFFICE OFFICE OF THE OFFICE OF THE OFFICE OFFI

11. THE EXPONE CONTRACTOR MOST LOCATES DEMACHMENT PLANT OF THE ALL SECONDARIOS IN CONTRACTOR OF THE MOST SECONDARIOS OF THE MO

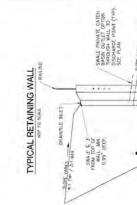
GRADING LEGEND:

DEVELOPER:
PAST FAMILS
STAND STAND STAND
EGG, PRIMES, NY 20244













PROPRESE SPOT ELEVATION PROPOSED CATCH BASINS POSTO STORM SENER DIRECTION OF DRAINAGE

×62.44 2504

TOP OF WALL ELEVATION PROPOSED EASONEM. The YOLD SM ES.D

RIGHT-OF-WAY

D. 1887

SEE SEPARATE METANNING WALL PLANS BY OTHERS FOR STRUCTURAL WALL DESIGN INCLIDING REINCONCREMENT CRITERIA

## RETAINING WALL NOTES:

FELHING NALL WAS DARKNIS PRETAKTION.

1. ALL RETAKNES WALLS SHALL BE ROLDE ENDER AT A 2.1 SLOFE WITH BOSE OF ELLINE, AT YELL SHALL WELL FACE.

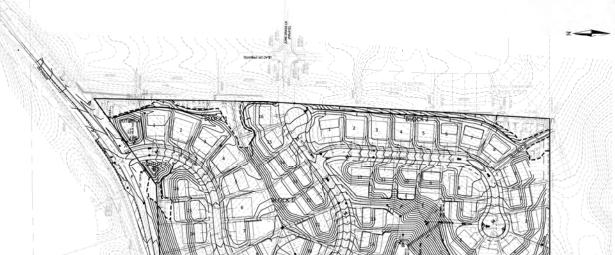
2. REMOVED STEWNING MALL MASS EFFECTS WALLDISK PASS PAS TO BE ROLDEN CHARLIS AT 211 SLOFE WITH BOSE OF THE BOSE OF CONCESSION AT THE COMMON LET LINE.

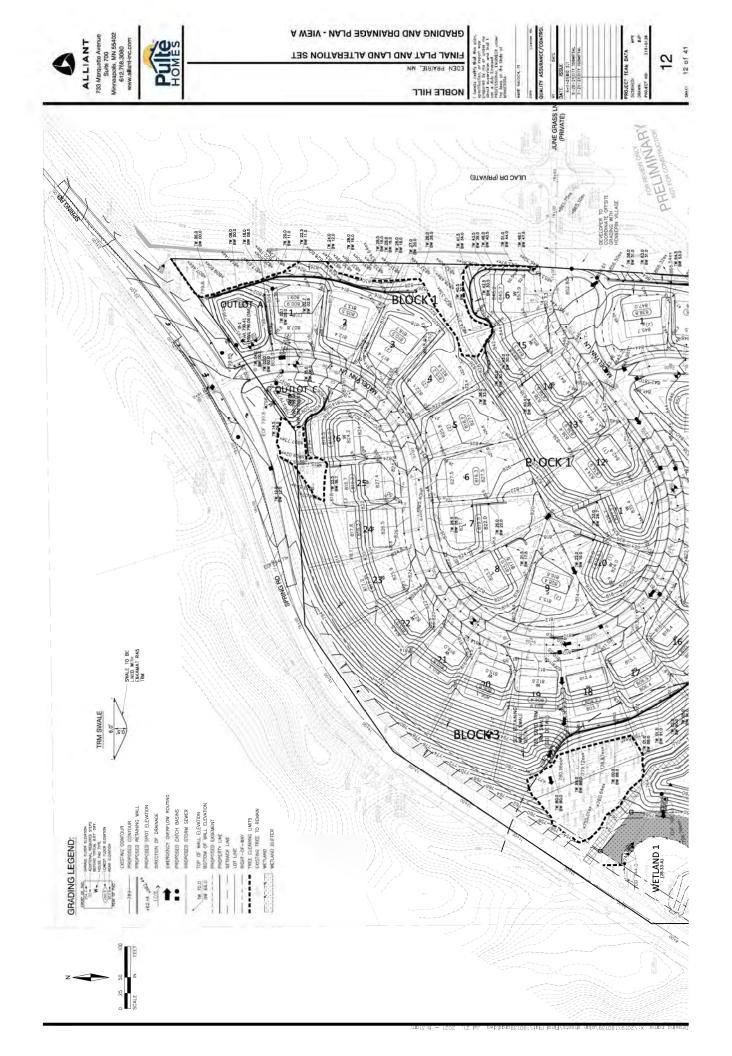
THE REPARKS WALL SLOPE AREAS FRE TO BE MANCHAED LIMTS, RETAINING WALL CONCINULTED AND RESTORES. MAY EMISSION

SHILING PERMIST ME REQUESTED THE ALL METHANISM WALES A TITLE IN HEIGHT OF DESCRIPTION FOR THE WALES SHALL BE TO CANOLID I'M WITHOUT SHALLING PERMIST SHALL BE ORIGINED TO THE OIT SALLINGS WITHOUT AND ADMINISTRATION. AND

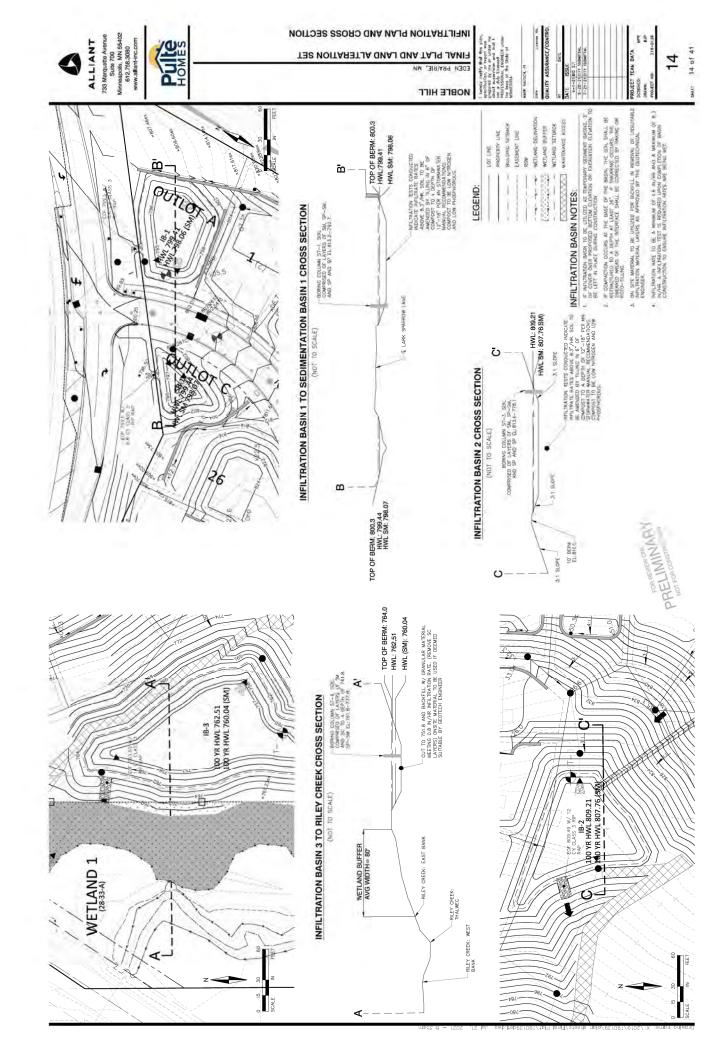
CHANGE AND ADDRESSES AND PROPERTY STATE OF THE STATE OF T

RETAINING WALLS FOR IT THE CONTROL AND PERMITTED BY ONESS.
SCHANNER WALLS REPORTED ON ALLIANT SPACIAL FLAN AS WOMINGE BLOCK RETAINED WALLS
DOWNFLE HITTS TO TO HITO POBLIC STORM STREEK OF WALL DRAWTLE SYSTEM. TO BE COM-





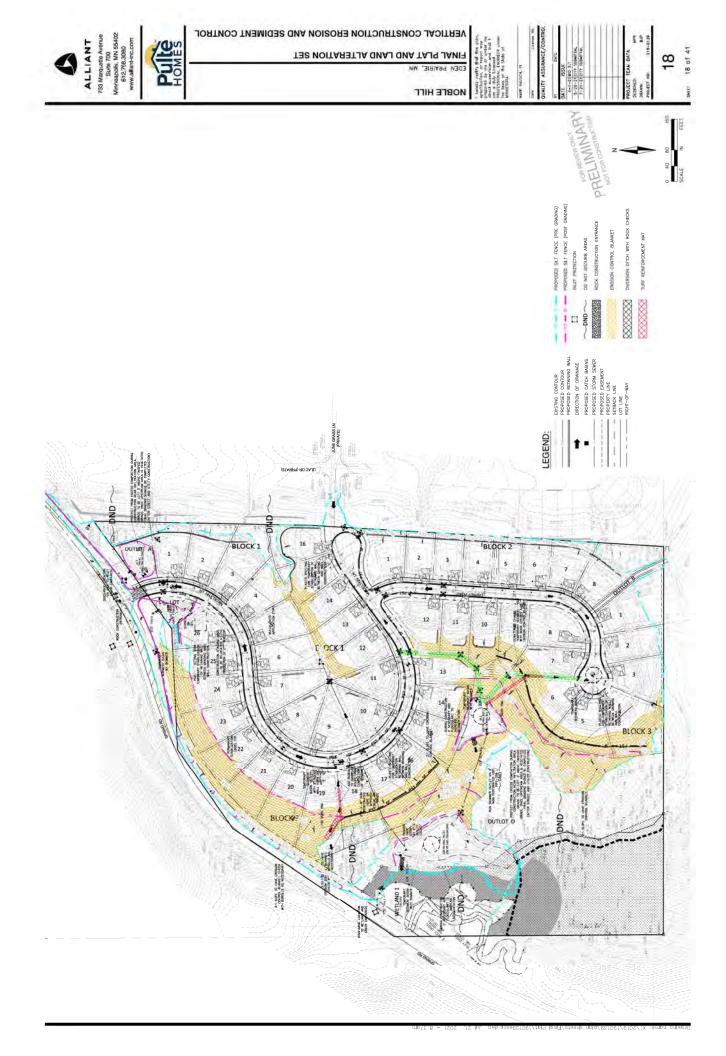




EROSION AND SEDIMENT CONTROL PLAN - OVERALL VIEW



EROSION AND SEDIMENT CONTROL PLAN - VIEW B





19 of 41 0




ALLIANT

### TOTAL TANKS OF TOTAL TOTAL CO. CO.) SACRETOR CO.) AND ROOM PIECE SECTION AND A

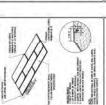




















DIVERSION DITCHES TO UTILIZE EROSION CONTROL BLANKET INSTEAD OF GEOTEXTILE FABRIC

## RPBCWD RULE C STANDARD NOTES:

- INTERNAL DISEASE SOMETH OF OFFICE AND REPORT OF
- No company and a company with a many of the company and a company and a
- TOYAL THE MIDWID AN PAIT IS SEE
  - FINAL STABILIZATION

# To see the second secon

- A COCK STUDY NO BOTH AS TO STATE STATE SAME
- THE THE REPORT OF THE STATE OF
- TRANSPORT OF DICTIONS MAD ALSO REAL MADULES INVOICED AND YOU WAS ATTERED TO EMPORED IN TRANSPORT DUEST OF MAY OFFER TO THE REST OF BUILDING WITH TANK OF THE PARTY OF THE PARTY OF A PROPERTY THE PARTY IN AN ADMINISTRATION WITH A LANG CLARECTOR.


# HE CONTRACTOR MOT ROOM THAN CHIRATION OF THE FOR CONTRACTOR MOT SHAPE I WORLD TO SHAPE IN THE SH

201. LEPHOLI CHANGED DERMO CONTRACTOR AND REMAINS PROPOSE LIVER CONTROL OF CONTRACTOR MATE SCOOLWARD TO A KANGER, U.S. 201. CHANGES TO TESTE PROSESSOR OF LEDGE TO SEE TO FINE OF BLACK PROPOSE OF LIST SAM AT PROSESSOR THE LIBER FOR THE LIVER OF WORLD OF SEA.





DATE OF STREET



D SE SECONDO

THE REST OF SECURITY AND PARTY.

1 A PART OF THE PERSON

T.

THE PERSON NAMED AND POST OFFI

GJest to

SECTION OF THE PARTY OF T





TEMPORARY SEDMENT CONTROL STORM DRAN INLET PROTECTION

SLT FENE AND AND ROCK NATE BEING NA WEEK HAT BEING

M. Charles open and the state of a second at the second at

LACK NOW.







A Thirt many off his confliction of stratefy conflictions and the first second of the confliction of the con SECOND CORPORATION OF THE ESTATE OF ALL DRIVEN SECOND PERMITTED BOTH FINAL THAN ANY MANAGEMENT OF THE SECOND SECOND SECOND OF THE SECOND SECON

SEDIMENT CONTROL PRACTICES:

EROSION CONTROL GENERAL NOTES:

It was communicated and the property of the pr H. C. CONSTRUCTION STATE PAGE AND ADDRESS OF CONSTRUCTION SITE ENGINEER PAGE OF ADDRESS OF THE PAGE OF NAME AND POST OF STREET OF STREET OF STREET

A distance de authority and produce and control in the second page, some of the second page, and the second page and the secon

SHE CONSTRUCTOR CREAMOR INFORMACE

# 

A DEC BRITT COLUMN CORDOT, SPINIT AND CORONT BALFACE, FLORISM STORM, FRENC, FLAFFIC, FLAFFIC, FLORISM, CONTRACTOR OF PROPERTY AND BACK THE SPINIT OF PROPERTY OF THE SPINIT OF THE S POLLUTION PREVENTION MANAGEMENT MEASURES: SHOOLSE AND IN SHE FLOX IN TALKS WITH A KING WORTH TITELY WONTED AND TOWN THE CHARACTER SHOOLSE WASHINGTON SHOOLSE WITH STONY AND THE COMPANY AND WITH SHOOLSE SHOOLSE WITH STONY AND THE COMPANY AND THE COMPANY AND THE STONY SHOOLSE SHOOLSE WITH STONY SHOOLSE SHOOLSE WITH SHOOLSE SHOOLSE WITH STONY SHOOLSE SHO

> If the section of the section is the section of the THE BREE SHALL BE SERVETTED BAS IN THE SERVETTED SON WHITMED SON WHITMED BY SERVETTED BY SERVETT THE THE SECOND TO SECOND THE PROPERTY OF THE PROPERTY SECOND TO MININGE DROSON.

ALL INCIDENTS AND ACCOUNTS OF THE THE PARTY WHILE ACCOUNTS ON THE CONSTRUCTION IS THE STATE OF THE PROPERTY OF THE PROPERTY AND STOCKPILES, PROTECTIVE AND STOCKPILES RUNGEF.

COMPANY OF THE PROPERTY OF T ALL REAL RES LETTE THE WINDOWS SHALL BE RECEIVED BY HE OPERATE EQUIPMENT WITHIN THE MENUAL RESEARCH STATES OF WITHIN THE PRESEARCH STATES OF WITHIN THE WITHIN THE PRESEARCH STATES OF WITHIN THE PRESEARCH STATES OF WIT

EROSION AND SEDIMENT CONTROL

MAINTENANCE PROGRAM;

MINISTER WAS BYTHER WAS ALL FOR THE PACK THE PROGRAM WHITE

MAINTENANCE WAS BYTHER OF THE PACK STREET, FERCHAL - NEWEN ENTYPH SOLLE WE WANTE AFTER EACH STREET, WE WENT WON THE SOLLE WE WANTE WAS A STREET, WE WENT WAS A TENNER OF A TENNER WAS A TENER WAS A TENNER WAS A TENNER WAS A TENNER WAS A TENNER WAS A TENER WAS A TENNER WAS A TENNER WAS A TENNER WAS A TENNER WAS A TENER WAS A TENNER WAS A TENNER WAS A TENNER WAS A TENNER WAS A TENER WAS A TENNER WAS A TENNER WAS A TENNER WAS A TENNER WAS A TENER WAS A TENNER WAS A TENNER WAS A TENNER WAS A TENNER WAS A TENE mineme, for the first, and thoust sheet, it is moved to the body that strate are light-thouse, and or to the body to see that it is following that the first sheet in spiral was planter vicinities are not begin as it leads CONTRACTOR - PARKS SOLD IN ROLLED INDUSTRY WAS DISTORTED FOR THE SAME OF SOLD AND INCIDENT.

A MAN AND THE STATE OF THE STAT

A Theorem and that is word and the above as ADE ON APPROVED DOWN TO STATE OF APPROVED DOWN TO STATE OF APPROVED DOWN TO MAKE ADMINISTRATION OF APPROVED TO STATE OF APPROVED TO S IS THE THE THE WEST AND THESE SHALL BY TAXING IN ACCOUNTS WITH LANGESINE PLAN.

HIS ALL TAXINGS TO THE THE THE THEOLOGY IS A PARKED ON THE PROPERTY DISCUSSED OF WITHIN

THE CASES WITHER THE THE THEOLOGY IS A PARKED ON WITH THE TRANSMICT MAKANGE AND IN

THE CASES WITHER THE THEOLOGY IS A PARKED ON WITH THE TRANSMICT MAKANGE AND IN No william order a strain court, for the contractor of structures and delegans, or an way of aim folial feature from the contractor of structures and delegans.

and the law of security operations are also constructed for the security of th WATER THE GO THE EXPENSION WITH HAIT MEDITION, FOR STREETINGS, HE WASHE WITH A PARTY OF THE WATER THE WATE

THE STATE OF THE S

AL DESCRIPTION OF THE PROPERTY OF THE PROPERTY

EROSION CONTROL SCHEDULE:

CONTROL ON THIS ENGINE MAKES WE SEEM SECURITY ON THIS ENGINE CONTROL PLAN AND

DUST CONTROL.

DUST CONTROL.

The control of the co

PROPOSED STORM MANHOLE

EXISTING STORM SEWER

EXISTING CATCH BASIN

EXISTING GATE VALVE EXISTING WATERMAIN

20

20 of 41

THE PLAT AND LAND ALTERATION SET

NOBLE HILL

NAME AND DOLL OF

### ALLIANT 753 Marquetta Avenue Suite 700 Minneapolis, MN 55402 612,783,3000 www.alliant-inc.com

ALL UTILITY MORE WINN THE RIGHE SHALL COMPLY WITH THE CITY OF EDEN PRAIRIE ENGINEERING GUIDELINES. PHOVIDE PILYSTYNEM. INSULATION FOR ALL STORM SEWER AND WATERMAIN CROSSINGS WHERE VERTICAL OR IN MAY 3.

EXPINIG UTUTES, SERVE LECARDINE, AND BEVATIONS SHAL. BE VERIFIED IN FIELD PRIOR TO CONSTRUCTION.

UTILITY NOTES:

THE DOMMECTION OF THE PLIBS SEMEN AT SPRING ROAD REQURES COORDINATION WITH HENNEPIN COUNTY.

CONTRACTOR IS RESTURBLE FINE ALL PERMITS FROR TO THE START OF CONSTRUCTION.

PHOVIDE, NIMORARY TRAFFIC CONTROL, IN COMPLIANCE WITH MNDOT "TEMPORARY TRAFFIC CONTROL ZONE LAYOU" REVISION FOR ANY CONSTITUENTIAN WITHIN THE PUBLIC R.O.W.

MATONAMIA, SERVICES, AND VALVES SHALL HE MSPALLED WITH A MINIMUM OF 7.5° COVER, ALL WATERMAIN SHALL POLICE THE FILM TO THE PIPE. AL SANITARY MANAGES TO BE 48" DIAMETER CONCRETE WAKEDNAH R-1733 CASTING, UNLESS NOTED OTHER

II STWIN STRWCES SHALL BE 4" PVC SDR 20 WITH A SLOPE OF \$" PER FOOT UNLESS NOTED OTHERMSE. ID MATER SERVICES SHALL BE I' DIA TYPE "NO COMPER I" CORP. STOP AND I" CURB BOX.


MATER STRAIGS MAY BE PLACED BY THE SAME TRENCH PROVIDED THAT A 18" VERTICAL SEPARATION IS MAINTAINED AND IS LAID ON A HENCH OF UNDISTURBED EARTH.

IS ALL CLIPB BOXES SHALL BE ADJUSTED TO AN ELEVATION OF 1' BELOW

TE WITHOUT DE EXTERIOR DROP MANIOLES ARE INCOURED FOR DROPS LARGER THAN 2 FEET. ALL HYDRANTS SHALL UP WE-67 WITH "D" RING STALS AND 6" G.V. IN. ALL WATERVAIN SHALL BE OF 0152.

## SANITARY SEWER SCHEDULE:

MARI		PEPE	POPESTOPE	PIPE SLIPPE PIPE LENGTH INVERT INVERT	INVERT	INVERT	RIM	STRUCTURE MANHOLE PIPET	MANHOLE	PIPE
FROM	70									
MH17	MH 10	*	0,0040	169.29	848.30	847.62	860.50	48	12.20	SDR-26
MILIE	MILLS	×	0.0040	101.53	847.52	847.12	869.00	48	21.48	SDR-26
MHTS	MH 14	*	0,0367	400.00	847.02	832.34	870.07	48	23.05	SDR-26
MB 14	MHII	30	90100	99.14	832.24	831.16	843.52	48	11.28	SDR-35
MH 13	MH 12	*	0.0625	86.82	840.38	834.95	852.79	48	12.41	SDR-35
MH 12	MH 11	*	16500	94.33	834.85	831.16	845.85	48	11.00	SDR-3
MH 11	MH 10	8	0.0480	122.61	831.06	825.17	842.06	48	11.00	SDR-35
MH 10	6 HW	(e	0.0800	133.49	825.07	814.39	836.69	48	11.62	SDR-35
MH 9	WH 8	*	0.0800	117.43	814.29	804.90	825.83	48	11.54	SDR-35
WH 8	MH7	8	0.0452	120.35	804.10	99'862	81630	48	12.20	SDR-3
MH 7	9 MH e	80	0.0040	134,74	798.56	798.02	81065	48	12.00	SDR-35
MH 6	MHS	*	0.0040	132.75	797.92	797.39	81239	48	14.47	SDR-26
MH 5	MH4	80	0,0040	268.83	797.29	796.21	821 02	48	23.73	SDR-26
MH 4	MH3	*	0,0040	150,83	796.11	795.59	66618	48	23.88	SDR-26
MH3	MH2	**	0.0480	130.83	795.49	789.13	80935	48	13.86	SDR-35
MH 2	MH1	80	0,0040	101.83	789.03	788.62	800 03	48	11.00	SDR-35
MHI					787.03		79688	48	0.85	






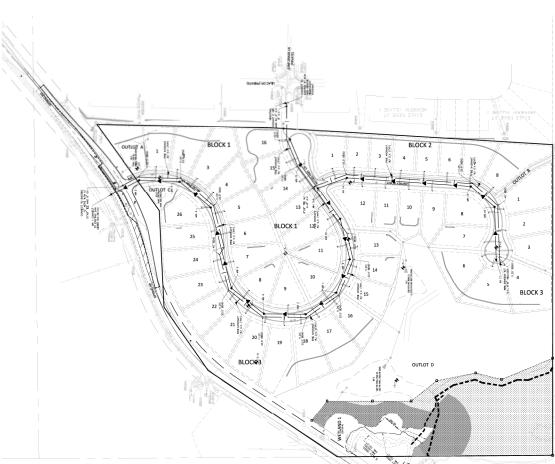


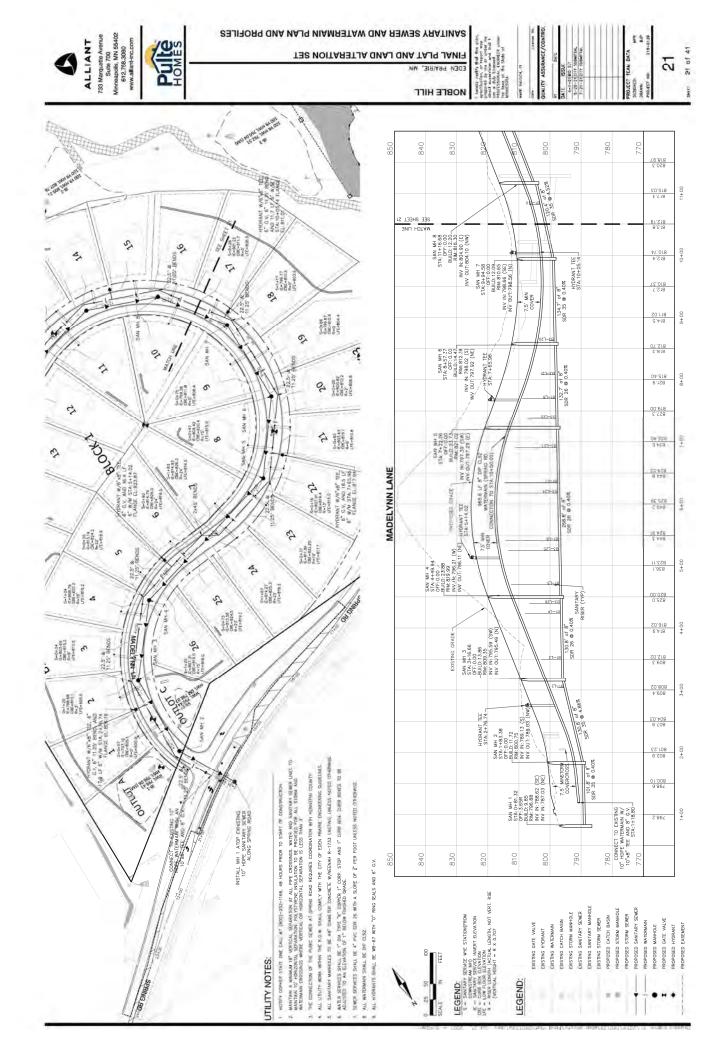
PROPOSED GATE VALVE PROPOSED HYDRANT


PROPOSED WATERMAIN











22 of 41

EDEN PRAIRIE, MN

SAME RADICULAR

SANITARY MAIGHBLE RDPOSED STORM SEMER OSED STORM MAINFOLE ROPOSED CATCH BASIN PROPOSED MANHOLE PROPOSED GATE VALVE PROPOSED HYDRANT STÜRM SCHEID POSED WATERWARE

840 -8"x6" REDUCER W/ 5LF 6" WATERMAIN

101.5 of 8 SDR 26 @ 0.40%

830

820

810

CENTER OF CUL DE SA STA: 8+50.92 ELEV:

800

8.158 00+6

2.7.58 44.038

\$.528 \$8.88

870.29

7.48 40.0√8 00+9

4,188 868.46

≯.888 ≯.888 2+00

0.888

9.628 69.728

0.188

€.€38 849.65 3+00

845.84

842.39

2+00 7.238 74.248

1+00

8+00 12.238

2+00 8.628 8.638

ENGERNG STORM MANHOLE CHISTING SANITARY SCHER EDISTING CATCH BASIN NISTRIC WATERDAY

EXISTING GATE VALVE EXISTING HYDRAMT

LEGEND:

870

SAN MH 17 STA:8+77.59 0FF; 0.00 BUILD: 2.20 RM: 860.50 0UT: 848.30 (E)

SAN MH 16 78.7.7-05.45 0FF.0.00 BUILD: 21.48 RM: 880.00 INV. 18.47.62 (W)

SAN MH 15 STA:6+01:90 OFF:0.00 BUILD:23.05 RM:870.07 INV IN:847.12 (SW) INV OUT:847.02 (N)

2L52 WATERWAIN

STA: 3+44.12

EXISTING GRADE --

870

860

880

SAN MH 14 STA:2+01.63 OFF: 0.00 BOIF: 0.00 RIM:843.52 INV IN:832.34 (S) INV OUT:832.24 (N)

SAN MH 11 STA: 14:94,25 OFF: 0.00 BUID: 11.30 FRIM: 842.06 INV N: 831.16 (S) INV OUT: 3\$1.06 (SW)

850

840

99." of 8 SDR 35 @ 1.1

830

820

HYDRANT TEE STA: 6+21.88-

OSPREY POINT

100 VR HWL 809.21 100 VR HWL 809.21

10

14

880

860

850

NOBLE HILL

NOTEY COMEN STATE ONE GALL AT (800)-252-1166, 48 HOURS PRIOR TO START OF CONSTRUCTION

MATTAN A MINIMUM 15 VERTICAL SEPARATION AT ALL PPE CROSSINGS WATER AND SANITARY SENS SET OF MANTAN FOR HIGHERITHAL SEPARATION FOR THE SENSE SENS

THE CREMETERS OF THE PAGES SCHOT AT SPRING ROAD REQUIRES COORDINATION WITH HEINGENIN CA ALL ULLIYOUNGH WITHIN THE MOM SHALL COMPLY WITH THE CITY OF EDEN PRAIRE ENGINEERING

S CSE-8714 8 CSE-8714 8 - 16

6' 5' AND 101 LE 6' 8' AND 101 LE 6' W/M STALM 44.10 FRANCE EL BELL 78

SAN WH TA 22,5' BEND

OSPHEY POINT

5-3+20 (E=838.16 Onf.-669.3 (H=18' LFE-888.2

BLOCK 2

5-0-67 E-240.56 Cle-251.3 UE-247.5

S=0+20 E=83x 44 OSE=946.5 R=0 UTL=846.8

\$-0-67 C-853.40 C8E-844.1 R-0'

ALLIANT
753 Marquete Avenue
Suite 700
Minneapolis, MN 55402
612,785,3000
www.alliant-inc.com

ALI SANTAST MANHOLES TO BE 48" DIAMETER CONCRETE WAREHAM R-1733 CASTING, UNLESS NOTED OFFERMEL.

WHITH SCHWIGS SHALL BE IT DIM THEF "K" COPPER I" CORP. STOP AND I" CURB BOX. CURB BOXES IN

A.L. HIDRANIS SHALL BE WELS? WITH "O" RING SEALS AND 6" G.V.

POWES ES





5=1+60 C3E-849 73 C3E-849 73 C3E-849 73

9

5-1+50 U-849 63 C9E+860.7 8-0' LF+853.6

SAY WH 12

13

11

12

OCK 1

S=1+09 E=850.98 CBE-858.6 R=Z

5-2474 E-854.09 DSE-884.1 9H15 UF=860.0

S-1+24 R-841.68 C8E-852.1 R-5 UT-848.4 11

10 2-1-89 65-847 19 000-8847 19 010-8847 19

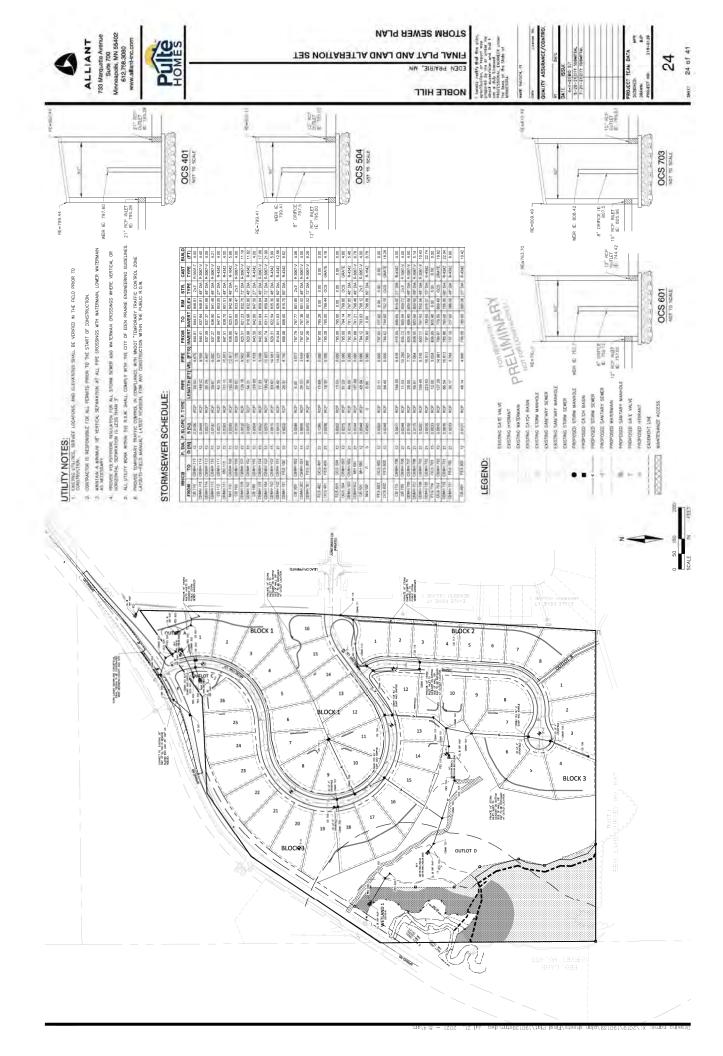
12 5-02-49 6-105-29 086-346-3 110-342-4

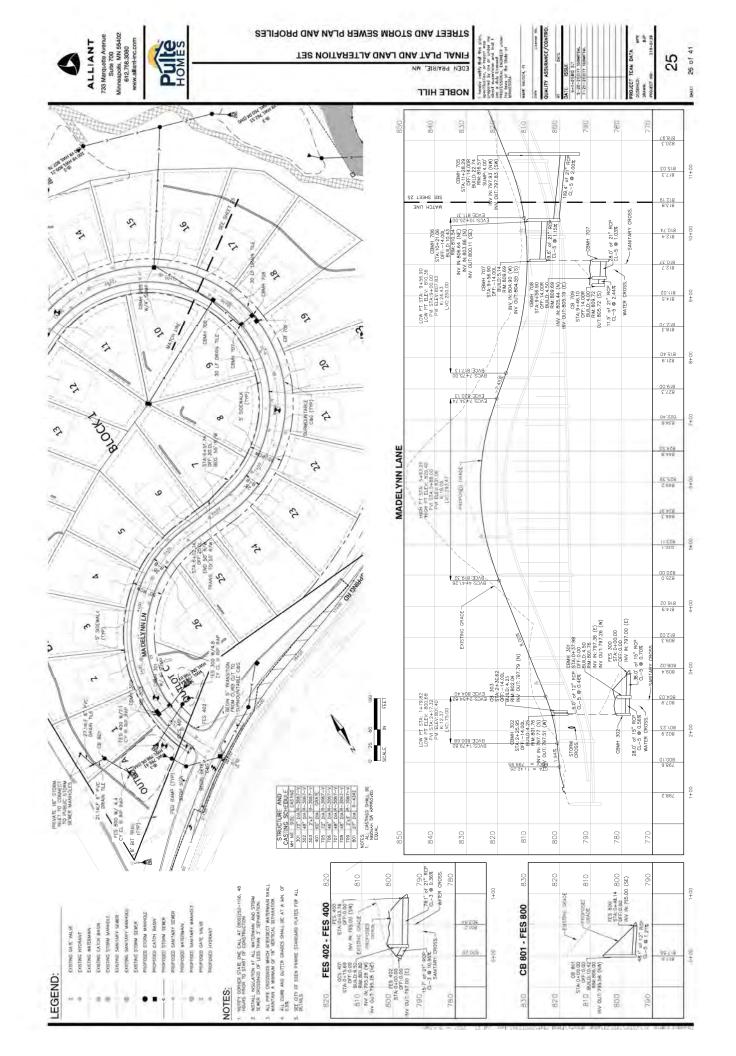
13

WAS THE THE PARTY OF THE PARTY

14







NOBLE HILL

26

MARS SAUSCIL PT

26 of 41





PROPOSED STORM MANHOLE PROPOSED CATCH BASIN PROPOSED STORM SEWER PROPOSED WATERMAIN PROPOSED SANITARY MANHOLE PROPOSED SANITARY SEWER EXISTING STORM SEWER ROPOSED GATE VALVE

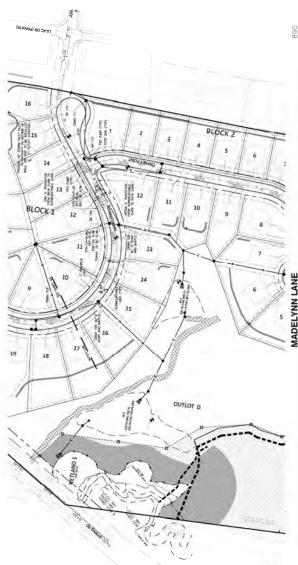
EXISTING GATE VALVE
EXISTING HYDRANT
EXISTING WATERMAIN

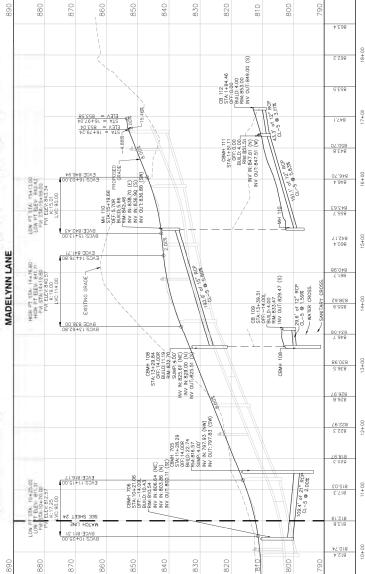
LEGEND:


HOLFY COPHE STATE ONE CALL AT (800)252-11M-HOLFS PRICH TO START OF CONSTRUCTION S INSTALL INSLUANCY AT ALL WATERMAIN AND STORM SEMER CROSSINGS OF LESS THAN 3' SEPARATION

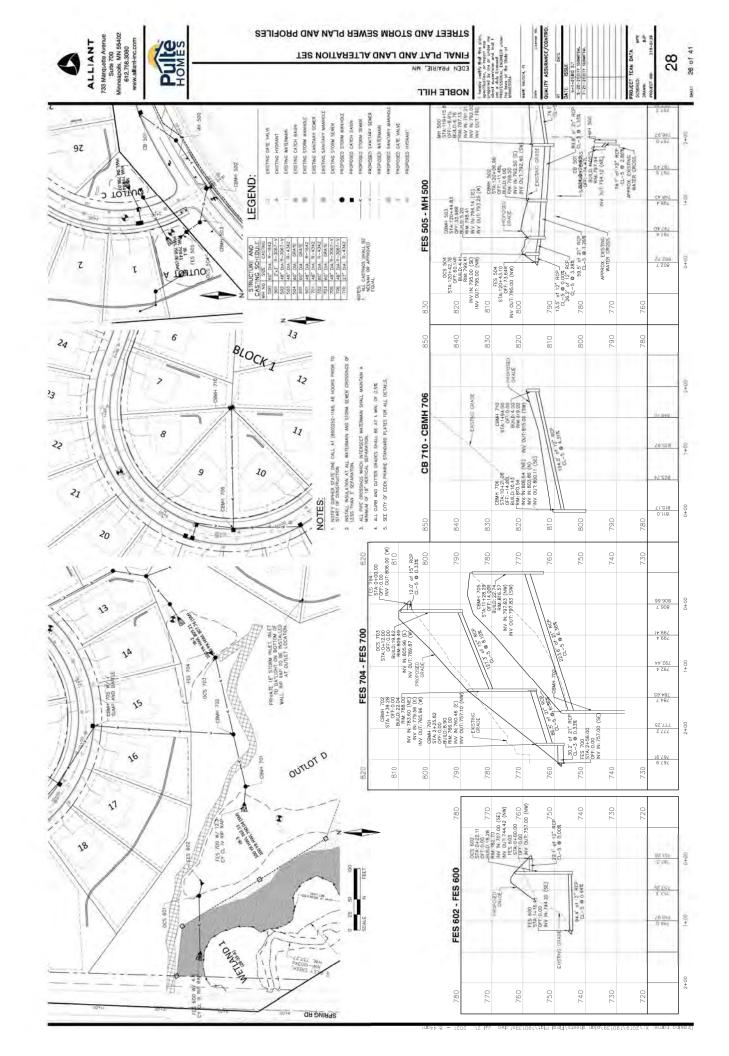
A ALL SPEC PROSSINGS WHICH INTERSECT WATERALM SHALL WANTERS A WINCOW, OF 16" VERTICAL SEPARATION A MAN OF 16" VERTICAL SEPARATION A ALL CORT AND BUTTER GRADES SHALL BE AT A MIN OF COMMON OF THE SPECIAL SPECIAL SECURITY OF THE SPECIAL SPEC SEE CITY OF EDEN PRAIRIE STANDARD PLATES FO AND

NOTES: 1. ALL CASTINGS SHALL BE NEENAH OR APPROVED EQUAL.



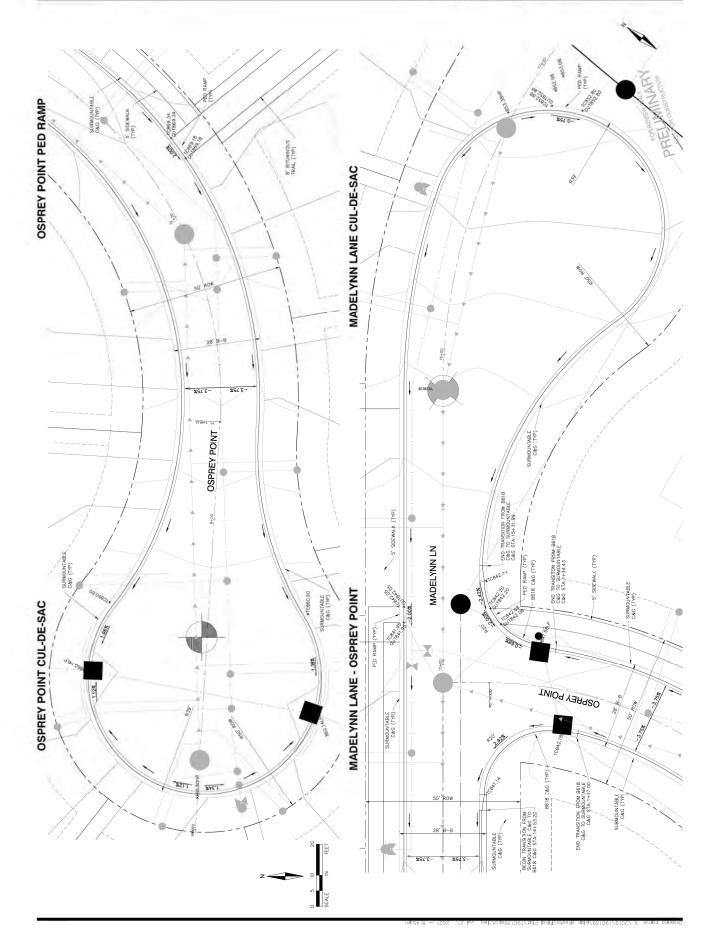












partitions, or report we prepared by the or under direct appearance of the partition of the PACE SCOUL, DOINGS or the base of the State of the base of the State of NOBLE HILL

NOTES

TOTAL

PLANTING SIZE / ROOT TYPE

SCIENTIFIC NAME

33.1N Straight Trunk, No V-Crotch
27.1N Straight Trunk, No V-Crotch
12.1N Straight Trunk, No V-Crotch
57.1N Straight Trunk, No V-Crotch
21.1N Straight Trunk, No V-Crotch

3" cal. 8&8 3" cal. 8&8 3" cal. 8&8 3" cal. 8&8 3" cal. 8&8

QUALITY ASSURANCE/CON MARK RTOWNEDS, PLA, ASSA

36 IN Full Form 32 IN Full Form 132 IN Full Form 350 IN SUETOTAL INCHES

10' ht. 8&8 10' ht. 8&8 10' ht. 8&8

1291N Straight Trunk, No V-Crotch
91N Straight Trunk, No V-Crotch
131N Straight Trunk, No V-Crotch
281N Straight Trunk, No V-Crotch
121N Straight Trunk, No V-Crotch
331N Straight Trunk, No V-Crotch

1.5° cal. 3° cal. 8&8 8° ht. 8&8 2.5° cal. 8&8 3° cal. 8&8 2.5° cal. 8&8

148 IN Full Form
124 IN Full Form
108 IN Full Form
44 IN Full Form
647 IN SUEROTAL INCHES

10 hr. 8&8 10 hr. 8&8 10 hr. 8&8 10 hr. 8&8

997 IN INCHES GRAND TOTAL

secr 31 of 41 3



## ALLIANT 733 Marquette Avenue Suite 700 Minneapolis, MN 55402 612,758,3080 www.alliant-inc.com

## 24 = 00 NO-CS 33° CAL = 28 NO-CS 33° CAL = 28 NO-CS 5° CAL = 60 NO-CS 6° CAL = 60 NO-CS REQUEST OLDER MOUS MANAGEMY - 796 MOUS SOME CAN'T PRI GEORGE BENGGENT - 7728 MOUSS HERMAN THER REQUEST REMOVED - 2522 GAMPTHE MOUSS HAVE ADMINISTRATION - 2522 GAMPTHE MOUS

TREE REPLACEMENT REQUIREMENTS:

INF TRATION MIX
WN SEED MIX #33-261,
STOMMWATER SOUTH & WEST WIN SED MIX #35-241, WEST PRAIRIE GENERAL

PROPOSED DECIDIOUS OF TREE OOO COMPEROUS TREE

LEGEND

ASSESSMENT OF THE POPULATION AND INSTRUMENT OF THE WORK, THE COURSE OF THE WORK,

DODARD STEEL WILLIAM STATEMENT WAS AND STATEMENT ON THE CONTRACTOR ONLY 3" TOP SOIL, FINE GRADE ALL SOD AND SEED AREA. LOCATION, TO INSTITUTION, HAVE WRITTEN FROM FOR PLASTING LOCATION.

NOTE HARROWNO WARDON, WARRAN GOLDEN, MIRODO ROOT SALCES OF ALL PRESS STOCKED FROM PLANT BIDS.

THE STATE THAN THE PROPERTY SETS YEARS AND STOCKED FROM STOCKED FROM PLANT BIDS.

THE STATE THAN THE STATE THAN THE STATE THAN THE STATE AND STATE THAN THE STATE THAN

\* Sh-ari (NECC FRIMET DRIAM) SIDNER DATE TO BE AND LEGHT/ONE (PARE LIVE SED).

FF SED BAY SH-SEDWEG AMET TO BE SE LBS/ARCE (PARE LIVE SED.)

A SECURI BELLEN HE MANDOT THES (UNCL. EXTENTION WITH PRICE MACH AT A RATE OF 1 TOW FER ACRE WITHIN 48 HOURS OF
\*\* ANGIGGED OF CREET FRANK BOWND AMEY.

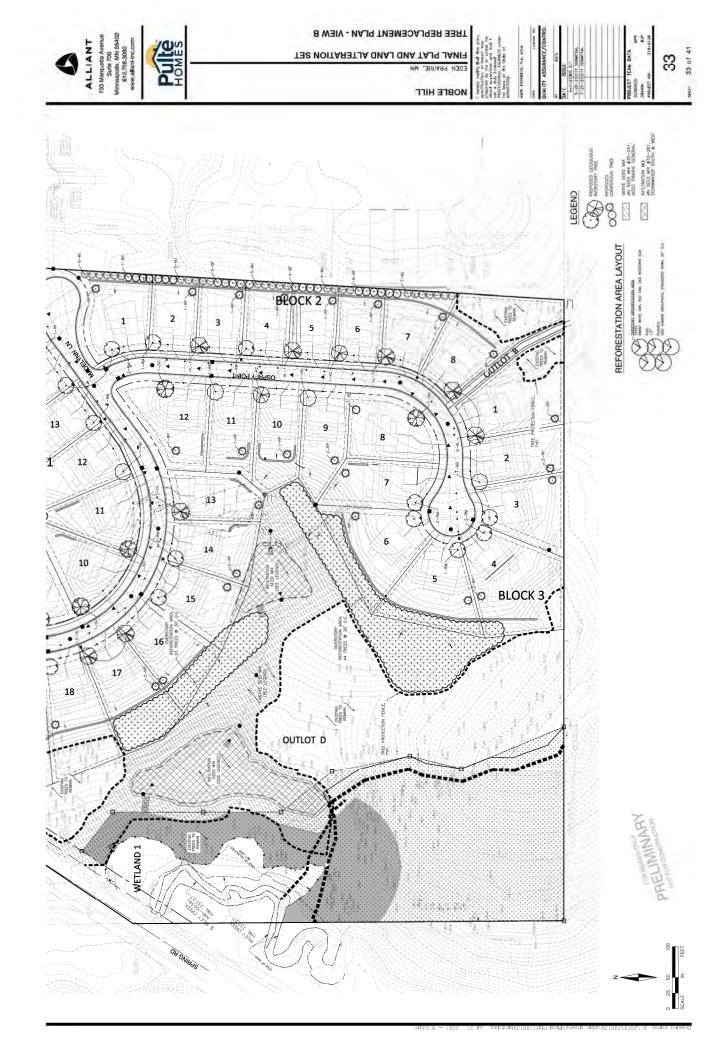
— LALY ON GETPLERS ON FREEZING THE PRIVINGENDED CLUEL PROMOMENTS ON GALSING WITH BIRT ACE RETS ALATING OF PRINCE SEED. ALL MATINE SEED ISSO ON THE SHARKET SHALL BE CERTIED TO BE OF IMPRESON, ORGAN OF THE TO ISSO, CALL FOR THE PRINCE OF CENTRAL PROMOMENTS OF THE SHARKET SHARKET TO BE HARROWED OR BANCE TO ISSO, CALL FOR THE SHARKET SEED WITHOUT SEEDING MAINLY OF REPERFORT.

TO STATE OF AN EXPRENDING A KINSSEN TO TSTAILED, A MANY TORKE TO THE STATE OF THE STATE OF THE ACCTOR TO THE ACCTO

COMMON NAME	ES	Common Hackberry	Skyline Honeylocust	Espresso Kentucky Coffeetre	Red Sunset Maple	SwampWhite Oak	BACKYARD CONIFEROUS TREES (4"/10')	Blackhills Spruce	1 Fir	a	DTAL	SIS	Overstcry Reforestation	*	Sirch	KC (a.) Espresso Kentucky Coffeetre	Red Sunset Maple	SO (a.) SwampWhite Oak	SES	1Fir	Blackhills Spruce	Medor: Juniper	ne L	ADDITIONAL TREES SUBTOTAL	דאו	Note: - Height to caliper inches conversion 4" = 10" - Quantities on plan supersede list quantities in a
	RSTORY TR	П	Г			Swam	EROUS TRI		BalsamFir		LOT TREES SUBTOTAL	RSTORY TR	Owers		River Birch	r) Espre		) Swam	IFEROUS T	BalsamFir			Red Pine	TONAL TR	TREE GRAND TOTAL	rinches cor an superse
KEY	FRONT YARD OVERSTORY TRES		Ī	X	RM	S	ARD CONIF	88	18	æ	$\vdash$	ADDITIONAL OVERSTORY TREES	L	80	88	KC (a	RM	SO (a.	ADDITIONAL CONIFEROUS TREES	BF	BS	M	RP	ADDIT	TREE	t to caliper ities on pla
TOTAL	FRONT	==	6	4	19	7	BACKY	6	00	33	100	ADDITIC	98	3	4	11	4	13	ADDITIC	37	31	22	11	222	327	Note: - Height - Quant
C K 2												B	000	CK	3.1		n s		Z			11/1/2/		2.47	00 20 100 200	

PLANTING NOTES:  PROPERTY OF THE PROPERTY OF T
最以 製工品店 香 <b>C</b> 1 で 1
<b>□</b> □□□□□□□□□□□□□□□□□□□□□□□□□□□□□□□□□□□
의 속 의 학 등 등 등 급 작 <b>(O)</b> 및 집 합의 당동호인 함
SO S
CO COMPANY OF THE PROPERTY OF
20 M M M M M M M M M M M M M M M M M M M
· 된 = 보 # W) 및 및 및 당혹점인 결혼성한 원
SEEDING  SECURITY  SECURIT
SEEDING  MARIE SEED AGE,  MARIE SEED AGE,  SEEDON GALLI SE,  SEEDON GALLI SEED,  SEEDON GALLI SE
NUTLES TELLING  REFERENCE AND STATE OF A STA
Compared
TOTAL KE PAPEL  TOTAL KE PAPEL
MANCHA STORO - BEST FALLOW CONTROL OF STORO - BEST FALLOW CONT
TOTAL   KET   STATE SEE   TOTAL   KET   STATE SEE   TOTAL   KET   TOTAL
TOTAL RETY TOTAL RETY TOTAL RETAIN TOTAL OF TOTAL RETAIN
FROM YARD OVERSION  111 88 CO  9 KK 99  12 KK 99  13 KK 99  14 KP 99  15 KK 99  15 KK 99  16 KK 99  16 KK 99  16 KK 99  17 KK 99  18 KK 99  18 KK 99  18 KK 99
11 10 10 10 10 10 10 10 10 10 10 10 10 1
9 Ht   St   St   St   St   St   St   St
19   RM   EN   EN   EN   EN   EN   EN   EN   E
A BACKYARO CONIFEROU  9 BS   81
BACKYARD CONFEROU





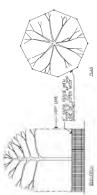
NOBLE HILL











TO THE THE PARTY OF THE PARTY O TREE PROTECTION FENCE





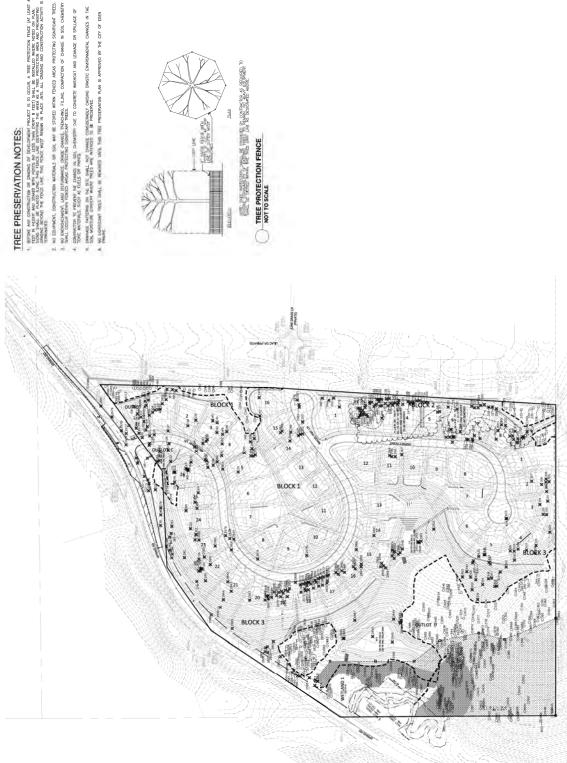
LEGEND:

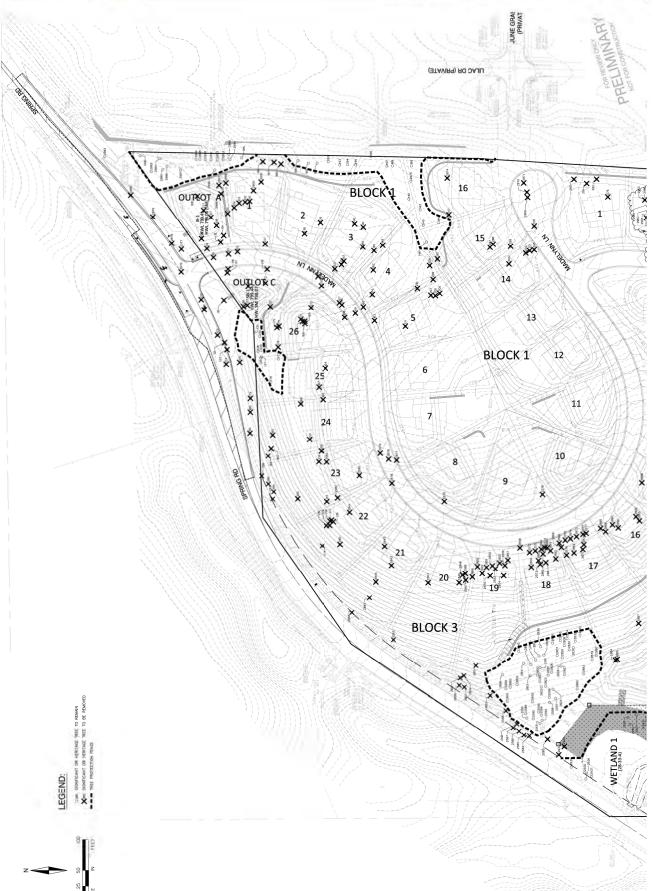


THE TO BE REMOVED

\*\*\* SOURCEART OF HERTAGE TREE TO BE REMOVED

\*\*\* HEE PROTECTION FENCE.





TREE PRESERVATION PLAN - VIEW B

FINAL PLAT AND LAND ALTERATION SET NOBLE HILL

	Ш		1		×		*	м.	*		8	×		×	×	××	×	××	×	××	X	Y			I							1	I				I		I		I		I				I			I					I		1			I		I			
and the control of th							34 trusta 10, 19, 14					reny dice						Abeciles head not be control		Dead Top Doon carface, Jarge wound																		2	trunk (4.																										
A STATE OF THE PROPERTY OF THE	Significant	Synfican	Symilicant	Significant	Significant	Spriftcant	Heritage	Significant	Significant	Sprificant	Spriftcant	Namincaet	Namificant Namificant	Menthone	Newhork	Menthere	Spriffceet	Significant Cand or Dains	Significant	Dead or Deing	Sprificent	Sperificant	Significant	Significant	Sanifican	Significant	Ugnifican	Significant	Significant	Significant	Significant	Significant	Springer	Significant	Significant	Significant	Significant		CAN	CAME	Symbolic	Significant	Significant	Significant	Significant	Spriftenk	Significant	Manifest	Stgnificant	Significant	Sgnificani	Significant	Maniform	Matthose	Sentificent	Spillow	Menthem	Significant	Significant	Spriftcase	Significant	Significant	Significant	Significant	Significant
	1 1 2 2		D S	13 Eastern Red Cedar	9 White Spruce	13 Green Ash 20 Miles Place	SZIWWIE DIE	28 White Clar	14 Sasswood	10 Gleen Ash	17 Minto Oak	12 Black Cherry	The Color of Alle	Differential	12 the swood	Marketo Co	12/Grunn Ask	15 Vinosberry	St. Rest Oak	16 Battinoes 30 Bur Cak	1.68	2d describe	13 Savenoe	17 Battwood	22 Where Dail	161	23 Ne d'Oak		E	2 2	the day	9 Red Prin	3D Red Pune	34 Red Pine	19 White Cal	18 White Dail	13 Basswood	36 Вахиноец	21 Basswood 17 Basswood	1A Bastwood	15 Basswood	9 Sentra Pina	11 Scotch Pine	12 Scotch Pine	9 Scotch Pine	10 Scoleb Fine	11 Scotch Pine	13 Scotco Pine 14 Scotco Pine	10 Scotch Film	17 Scotch Phys.	13 Septeb Pine	36 Scotch Pline	13 Red Fine	12 Med Pme	12 Ped Pine	12 Red Pine					17 Sectich Hime	15 Red Pine 17 Sed Pine	18 Scotch Pine	13 Secieb Pine	21 Scotch Pine

	××××××××××××						
Notices -		D-1010A-1230	b rook is M	Scrub 17.13 Hostinalste		20 travel 12, 10	
Chastitation  Significant	Spaffant Spa	Significant	Significant Significant Significant Significant Significant Significant Significant Significant Significant Significant Significant Significant Significant Significant Significant Significant	Significant Significant Heritage Died or Dying	Spinfrant Spinfrant Spinfrant Spinfrant Spinfrant Spinfrant Spinfrant Spinfrant	Spelican Spelican Spelican Spelican Spelican Spelican Spelican	Spelfrant Spelfrant Spelfrant Spelfrant Spelfrant Spelfrant Spelfrant Spelfrant Spelfrant Spelfrant Spelfrant Spelfrant
In common the common of the co	200 Witter Date 150 Sport of the second of t	Sharp Plane Sharp Plane	12 (19 constitution of the	Mark Coerty Masswood Masswood	37 Garen Ash 17 Bee Onk 12 Bee Onk 13 Beaventh 13 Beaventh 13 Bee Onk 13 Beaventh 14 Bee Onk 13 Bee Onk 13 Bee Onk 14 Bee Onk 15 Bee	White Das White Das White Das Eachern Red Ceclar White Das White Das Account	10 White QW (Shark wood) 20 Barrawood 30 Barrawood 31 White Quk 31 Barrawood 32 Barrawood 33 Barrawood 34 Barrawood 35 Barrawood 35 Barrawood 36 Barrawood 36 Barrawood 37 Barrawood 38 Bar
元 元 元 元 元 元 元 元 元 元 元 元 元 元 元 元 元 元 元	226222200000000000000000000000000000000	100 E		2 2 2 2	25 H	3628 3628 3778 3778 3778	2 6 6 6 6 6 6 6 6 6 6 6 6 6 6 6 6 6 6 6

Кеточе		T	Γ	>	< >	< >	< >	×	×	×	×	×	×	×	×	×	×	×	×	×	×	×	× 3	×	×	< >	< >	× ×	×	×	×	×	×	×	×	×	×	×	×	×	×	×	×	×	×	×	×	×	×	×	< >	×	×	×	×	×	×	×	×	×	×	×	×××	× ×	×	×	*	×	×	×	Ī	I			××	×	×	×	×	×	×	×	× ×	K 3	×	×	×
																ĺ	ĺ									Ī														Ī										I	ı							ı					I				I				Ī				ľ		I	Ĭ	ı					I			
ı						l	l	l	l					ı			ı							ı			l		ı							ı		ı												ı								l																					ı								
				9 63 40	0 TH 13'0	l	l	l	l				nk 10,6				ı							ı			l		ı							ı			nk 8,6											ı								l																	nk 10,9	200 1100			ı								
Note	ŀ	ŀ	ŀ	20.00	24 110	+	ŀ	ŀ	H	H			2x tru			H				+	+	+		ł		H	ł	H	ŀ	H									2x tru						ł					ł	ŀ	H		H				ł				+	+	ŀ	ŀ	-					+	H		-	ZX tru	THE STATE OF THE S	H				+	+	+	H	H	H	
spinister Hon	gnificant	enthoant	emficant	and trains	Total Contract	STREET, SALES	and Post of	militare	rolicine	anticant	graficant	anticant	militant	entitions	graficant	Infiliant	andficant.	gröfitsant	gnificant	enificant		griffcant	grandan	gentrant	and divine	graticator.	ENTITIONE	and least	trificant	grifficine	gnificant	porticing	grifficent	switconk	griffcant.	graficant	grifficant	gnificant	griffcant	graftzang	gnificant	grifficant	gnificant	militant	prificant	gnificant	preficant	enticant	unificant	graticana	and french	and frame	snificant	grificant	emficant	<b>Inificial</b>	grüffsank	and ficting	prificant	gnifficant	unificant	miliane	and finant	printegra	wificent	grificant	printant	griffcant	griffinot	gnificant	Intront	griffcant	gnificant	gnificant	grifficant	anificant	anificant	Inficant	grifficati	Intlicant	grifficant	British	and traine	White and	anificant	unficant	gnificant
	der 9	gir og	Sar S		Series Series	100	100	Ser. S	1			ľ	5	Ü	100	L.	I A	5	101	100	Ì	X s		1	ľ	K) 4	87.0	0.0	100	15	15	SK.	38	OII	SN.	±X	:XI	28)	(5)	· iX	(A)	124	200	24	3	08/1	5	55)	S	7	0,1	1	-	O.	8	ax.	AL.	10	UK.	iX.		200.0	X V		1	108	OK	55	S	30	7	8 28	×	S	X 3	10	1	- AX	3/1	DK.	9	N :	410	And and	dar S	dir.	our IS
d Oak	Mirro Red Ce	Mero Red Ce	Casto Red Ce	Chine Raid Co.	Stem Head Co	State Bod Ca	State Bed Co	Chero Need Co	Glern Hed Co	Others Red Co.	Stern Red Ce	Stern Rad Co	SHITH HELD CO	stein Ked Ce	Ment Ked De	Will Med Co	Ment Red Ce	wern Red Co	SEA REP	Nitre Own	nite Qui	Nine Oak	The Mare	nine Pine	of Class	NEW PRINCE	NES PINC	nite Dane	hite Phia	hits Wase	Office Printer	Vie Pine	Vite Fine	Weine	Vite Pine	Ville Princ	Vite Fine	hite Fine	vite Pine	Nite Pine	vite Pine	Nite Bisse	Nation Place	Vite Pre	nite Pink	hite Pine	hite Pine	nite Fine	nite Pine	Alle Pine	State Wood	hite Mas	hind Frind	hite Plan	hite Fine	nite Fine	Nite Plant	ottob film	and Address	otch film	otch film	BOD Fine	A Draw	arch Pire	MCh Rine	HO) Pre-	and fine	Alich Pine	atch From	ARTH Prine	atch more	of chilling	atch Pine	orch Piese	Stern Red Co	inte Gall	Vite Out	hite Out	Vite Class	even Aule	Nite Clak	cert Ash	STREET RESIDENCE	White house	Meny Red Co	stem Red Ce	warm Red Ce
1670	177	12 64	166.6	No.	100	1	T AL	186.	100	Total	TOTA	12 84	166	H	317	10	1	4	138	N N	MOT	MH	IN N	M	2000	N CT	1	1 7	W	W CI	TOW	12 W	12 W	W III	13.0	TE W	III	3	34 W	150 W	12 W	11 W	W CI -	TOW	15 W	5	D4W	MOC	NSI	M T	10 10	THE	15.W	15 W	14 W	16 W	*	15 50	1250	13.56	13.50	20 1	140 %	- HCKe	1150	13 50	15,50	I45c	2002	1950	200	1330	950	12,50	100	1600	200/40	31 W	27 W	15.0	MAC I	15	10 24	-	P	13 84	959
106	197	198	199	1000	304	2000	1000	70.00	100	3000	707	200	2003	220	211	H	713	234	315	7365	117	TIT.	ALC:	1977	721	215	200	200	276	777	228	223	230	231	1332	253	234	135	7345	337	338	730	240	741	242	MS	744	245	246	147		100	181	1252	100	75	500	157	758	159	760	100	2	100	2	396	1557	268	269	270	7/7	E	274	275	2778	378	770	180	781	782	783	100	ARS.	E FE	788	280	1367

	****	*****	××××××××××××	****
terner	Poryoge Com, lead to Shroom 1477.51. Hericage Time the call hoose	Terks at 6:	Parties 22.2	Friends, Thee Drunk 23, 56 Drunk 13, 6 Erunk 13, 7 Drunk 13, 10 Drunk 13, 10
	Sperificated Speri	Appropriate Spiriture Spir	herrings Jamilton Jamilton Jamilton Jamilton Jamilton Sapitton Sap	in ROW in
Comments of the Comments of th	efect Case  The control of the contr	White Oak White Oak White Oak White Oak White Oak Satem Red Crear Satem Red Crear White Oak	White Oak White Oak White Oak Sizen Red Critis Sizen Red Critis Sizen Red Critis White Oak Sizen Red Chila Sizen Chi	Bed Ciki Mero Ciki Mero Ciki Mero Ciki Mero Ciki Mero Ciki Mero Med Ciki Saten Me

specification to report was beginned by the or under my aim in the United that I for Exposure Dobette under received the State of weeksore.

WAS PROVIDED, PLA, ASLA

REPLACEMENT CALCULATIONS

5,417 10,539 0.50 0.50 1,419 1863 630

HENTAGE THEE REPLACEMENT FORMULA

630

LI) HENTAGE GEH REGLINED REHLACEMENT (21.0 DBH) BED REPLACEMENT DRH GRAND TOTAL SS REGLINED IN 4"/JD TREES (20% OF HERITAGE MIT.)

ALLIANT
733 Marquiste Avenue
Suite 700
Minneapolis, Mis 5402
612.736,3090
www.alliant-inc.com

븯	FINAL PLAT AND LAND ALTERATION SET
2	EDEN PRAIRIE, MN
-	NOBLE HILL

Section.	I	I	1					-		J		- 7	9					H	ı	,	4							2	4	-	-	0	ì		*				0	9			I								Ī				ó		
Mallo	Manual Bases							Oversithe afthy Large Contract 6											SIERLY, DOOR FRESHITT		Se traine IDS									Marriage Trans	- Salitablish	HeiligeTree														Heritage Tree											
Cinvillerian	100			Significant	Significant.	Significant	Significant	Mentage.	Sterritoret	Signations	Significent	Significant		Significant	Significant	Significant	2	Significant	Dead or Deing:	Ilon	Significant.		Stendiesed	1	nificen	effor	Sugnisticant	Mentiont	Migrificent	Symilicant	Serilican	lε	Significant	Significant	Stanfform	Heritage	IN ROW	M RDW	IN ROW	th- PDW.	Significant	Offside	and a	Standilload	Alle	Heritzen	Significant		Signalitamit	2	Significant.		Sternificant	Inch	Significant	Significant	HIROTOGA.
1	N.	٤١:	Ş١	SI.	WhiteFine	5	White Pine	Whate Oak	Red Pers	B	White Fine	(3)	WhiteOni	PeritOsk	Red Oak	17 Scotch Film	13 Septeh Pine	Sentch Pine	64	1	2		White Fire	15	White Fine	15	ž	White Wite	21	White Filte	13		5	#		2∥8		West	lă.	ă	White Oak	3	White Oak	18 White Cas		Afterna Clab	Eattern Red Cedar	actern fin	LANDON NO	astern F	Satisfy Red Cedar	Axem Be	Green Ash	Stack Welnut	Stare Wathlet	State Walnut	White Pine
	1	1	1				33		6 9	43	99		角の	13	14	3 17	22	5 13		7 36		a s	an.	33	38	9	11	0	d to	10 10	m		-		2	6 5	an.	m	10	0 35	24	32		9 0	0				0 10		2 2	1	E	8 35	7 35	2 2	100
1	100	CAU.	7940	2941	2942	2943	2943	科	1	A	Đ.	15	1550	Ħ	191	12	ž	줬	Ž.	줬	2	000	ă B	1	18		138	10	2	8 9	1970	757.1	2972	2073	ā	2	3977	MIN	ROW	累	쁴	\$		100	×	7887	7588	7389	2570	5	1000	2094	202	1	1	11	1

100	20 Vinne Oct	And from	Motor	Remove X	
9 13	Lines Prive	Spriftont		××	
W	3 Red Pine	Sp. front		×	
201	11 Red Ping	Signature Consult		×	
gi:	12 Eastern sed Least	Signal Cool		×	
10		Complement		*	
15	- Millert Plins	Significant		×	
13	12 Regimes	Spelliant		×	
38	12 Red Plano	Spriftent		×	
91	10; Red Films	Sign front		×	
1/2	10) Net Pino	Springer		×	
al.	12 White Piths	Surficent		×	
616	13 Red Filter	San Hamilton		< >	
ST TE	11 Sad First	Sperkingt			
179	13 Fed Fine	Significant		×	
TE	Mill Bed Pinsi.	Significant		×	
3	* Red Pinte	Significant		×	
B	10 And Film	Significant		×	
el:	12 liet Pins	Significant		×	
ST	12 Ret mine	Significant		×	
s is	TAT SHARE PRINGS	A Complement		< >	
sta	TO DISTRICT	Agriculant		< >	
ale ale	100 Bart Steam	Speciment		×	
1	11 Bad Time	Sanificial		×	
10	12 But Fron	Significant		×	
2	10 And Plints	Significant		×	
100	10 Testery Ned Cedsr	Night French		×	
2	11 Thistory Red Cedar	Desilizant		×	
77	9 Dattery Nets Codar	Spriftent		×	
2	14 Entern Ned Cedar	Sprittent		×	
10	19 White Pine	Significant.			
8	17 White Pine	Sign Hoant			
25	29 White Dall	Significant			
12	29 White Oak	Significant			
75	SalVision Dae	Significant		×	
100	27 White Gas	Significant.		×	
38	20 Red Oak	Significant		0.00	
87	11 Outs Apply			×	
10	12 Red Pone	Spelliant		×	
88	9 Red Pine	Significant		×	
18	11 Ret Ping	Significant		×	
16	III Bed Pinc	Suprificant		×	
176	10 Ant Pine	Sumficant		2	
2	Si Red Pinto	Superinant		×	
8	Ti Red Pine	Sign Plant		×	
121	Li Res Pino	Surficient		*	
2	15 White Pine	Sur-Frant		×	
	31 Whate Cak	Stansfictent		×	
8	ZO Whate Pins	Spellant		×	
ST S	Minister Pine	Springer		×	
818	18 White Fine	Significant		×	
STE	TO DATE OF THE	Continue		< >	
de	12 Sant Sing	Conditions			
1	Ille Species Pine	Specificant		×	
KI	14 Spt. Pine	New ficant		8	
8	15 motern Pine	Significant		*	
10	M. Santar Pine	Stanificant		8	
8	LO Witten Spruch	Stanfficent	The state of the s	-	
8	27 Banyund	Significant	24 Purk 15-17	*	
8	14 Balit World	Significant		N	
1	CO CONTRACTOR	Supranger.	Street and a	× 3	
at a		The state of	Services Springs	4 5	
1 2		Clan Straint	Statute and party and		
15	10 Bue Seruce	Samittant		×	
192		Survitami		*	
G	II) files Spinos	Significant		×	
22	\$2 White Dak	Heritigo-	Horitago Tres		
119		Significant			
R		Suprificant			
12		Significant			
2		Significant	Gwat Form & Health		
g	17 Back Cherry	Significant			
		Significant			
als		Superiori			
et:		Vicentificant	5,000.5		
388	M. White Dak	Significant	C North and	1	
2		Significant	A DINA		
100		Sandicant	District Control of the Control of t		
E	8	Significant	777		
25	TQWhite Pine	Sign figure		×	
1	14 Whatth Plans	Sign ficant		×	
22	15 Scotin Pine	Significant			
12	51	Significant			
38	14 Scotch Pine	Significant			
12	13 Sparry Pins	Significant			

Remove													>	<>	<	× ×	×	×	×	×	×	×	×	×	×	×	× >	< >	×	×	×	×	×	×	×			×									×		×					×	×	×	× >	*																											>	K >	K >	×
Notes	10														2x terrols 23 18			0.0				9	S1 S	9	П	Zx Trunk 13,12					111		1	Healthy Crown, Damaged bottom 8"		runk 9,9	4x trunk 8,7,6,5			2x trunk 12,12	4x trunk 9,8,8,7	3x trunk 8, 7, 6, 4,4									700				2x trunk 22,18										100					Setsion 11 3	and the same and					300		0110	31,30								The second College	AN II dern any and
Giguificant	Significant	Tinoline.	Digital States	DIETHICANT	Separate Sep	Digital and	SIGNIFICANT.	distillation in	Name of Street	Significant.	El and Elvano	Ganfirant	Scientificanie	digital files and	Harli Carle	Stantiscant	Gentlebane	Sterificant	Stendikates	Stanficant	Significant	Significant	Significant	Significant	Synthiams	Turninge.	Significant and an article and a second	Statistican	Savificant	Sterificant	Significant	Septificant	Significant	Significant	SENERAL	Heritage	Heritage	Significant	Significant	Heitzige	Heritage	Signifiga-	Significant	Dadificant	Statistical States	Chairman	Tarrellicair.	Mentiloant	Digitions	Significant	Significant	Significant	Significant	Significant.	Heritage	Spokens	Verificant	Sampleton	Stanificant Communication of the Communication of t	Manificient	Sterificant	Significent	Significant	Significant	Significent	Significant	Mentioent	Significant	Significant County	Conferent	Sprificient	Skriftcert	Significent	Significent	Significant	Significant	Suprificant	MENIORI	Dignificant	State Parent	Springer	Smillam	Sterificant	Spriffcient	SIGNIFICANT	Significant	The same of	Significant
GOT TOT NO.	Someth Plyne	Touch Stee	Water Print	SCHOLINGE	SCHICL FIRE		THE COM	Mary Minn	ment dine	State Bree	otto h Oliver	week Bloss	Miles Burt Care	STREET, SOUTH OF STREET, STREE			l				20 Fine	and Pine	-	Scatch Pine		4	of Contract	Start day third Cooks	And Care	White Pins	South Non-	Scatturense	White Fine	White Pine		Mortineto White Cedar	21	최	킲	Marthern White Ceda	Morthlern White Leda	Mortifiers White Code	Castern wed Cedits	Marie County	Marine Parties	White County	Particle Red Code	d Code		d Code	Experient Red Coder	40		J	NAC	1	William Springe	ı	Santa June	Within Springer	White Spruce				White Service	Entrein Red Critish	Cartery Red Code	Latern Red Codar	Lastern Red Code	Manager While Code	Wide Serum	Swarms White Duki	Scottch Pinse	Sortel Pine	Solitch Pine	White Spruce	Worder Spruce	Wilder Sprace	With Spruce	Militar Service	White Sorice	White Struce	White Spruce	Militar Contact	MARINE SERVICE	Writin says	Comment Party	Shiswood
101 DIE	type 17	A COMPANY	and of	LYNN D	1001	7 0001	1000	1000	1400	PART THE	1000	1000	Number 11	Street out	SCATT AND	3000 13	Cl. pine	5570 13	25.7. 12	3572 12	1573 13	2574 12	3573 33	2575 18	2577 13	100	arder 13	Ct Laza	2587 0.4	2583 16	2584 3D	2505	2585 14	2587 17	2588 11	2589 76	2590 36	2951 9	2592 12	2593 24	25.04 32	1202	DOUT TO	2000	SEVAL 11	Service and	THE PARTY	2303 W	11 DOI:	2803 10	2804 8	2805 9	2806 31	1807 35	2506 40	2309 10	2000	2012	2012 10	2614 10	2815. 13	2816 9	2817 - 10	2818 10	2819 12	26.20 10	2821 9	2002	01 5252	2000 10	28.24	2827 22	2828 10	7829 11	2830, 14	2831 3	284 10	2003	25.34 AL	2000	28.07 1.0	2838 1.8	18.00	23,671	11 0507	20 1882	10042 110	2844 16


2) Seatth Plan Significant is Starth Plan Significant Significant Significant is devined of Significant is devined of Significant is devined of Significant signif			
B Red Galv B BANNWOOD	Significant		
BANAMOOC	Significant		
BANSware	A STATE OF THE PARTY OF THE PAR	200	1
1 Bahracoc	Sanficane	THE COLO	×
2 Warts Arth	Significant		×
P.WHITE ALE	Significant		×
S Barta wood	Spriftment		
White Ask	Synthoant		
6 Bau e O A	Significant		
DiEastach Red Cectar	Sportfant		1
2 Red Olik	Official		
9 Eastern Red Codar	Officie		
White Oak	Sanificant		
7 Eastern Red Cedar	Spriftcast		
SEastern Red Cedar	Significant		
D White Spruser	Significant		
Restron Red Cadar	Significant		
4 White Oak	Heritage		-
a Red Dat	Significant		
Bastwood .	Significant	Name and Publisher	
A Rest Dies	Springer	Printing 18,11	ļ
White Day	Dead or Dying	prochedim	
School Pine	Compliance		
M Scotta Pine	Significant		
6 Scatter Pine	Significant		
7 Scotth Pine	Significant		
8 Wille Dak	Significant	Section II do no	
A White Oak	Sanificant	1	-
D WITH MI DAK	Significant		
Hed ONE	Sprincert		
Cantern Red Cedar	Gentledat		
7 Eastern Rod Cedar	Sprificant		
Eastern Ned Cedar	Spolicae		
Street Att	Semilican		1
Scotch Pine	Spriftcare		
5 Scotch Fline	Sprificant		
White Oak	Significant		
Scotne Pine	Significant		
A Santo From	Spullians		×
Red Oak	Offste		L
5 Red Dak	Significant		
RedOak	Significant		
Speen Ask	Office		1
Aud Cal	Spriftcant		ļ
Santern Red Cectar:	Heritage	2/trimk 13,12	
Eastern Red Cedan	Significant		
White Day	Heritage		
Whate Day	Significant		-
S Gritish Asia	Diffute		
B	Offisite		
10 Eastern Red Cedar	Syntheant		
200	Official		
Towns Ash	Othure	976 troum death.	
White Dak	Sprincent		
White Gax	Significant		
Scotch line	Sentone		
Scorch Pine	Significant		
Scotch Pine	Significant.		
Red Oak	Significant		
White Dax	Sprificant		-
Eastern Red Cedar	Significant		
8 White Oak	Significant		
Z White Gak	Significant		
White Oak	Significant		
Red Oak	Significant		
White Oak	Springer		
Hackberry	Similizati		ŀ
Ribck Cherry	Suprificant		
Black Cherry	Significant		
Stack Cherry	Significant		
Mack Chilty	Significant		-
Screen Print	Complement		
Autorite One	Supplicate.		

NOBLE HILL



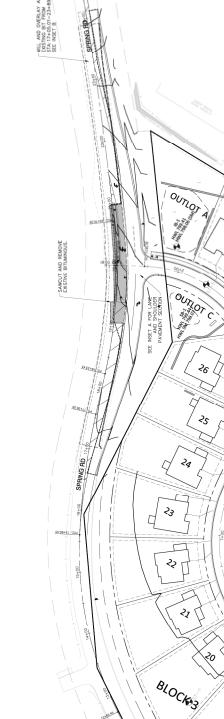






ALLIANT
733 Marquetto Avenue
Suite 700
Manneagosis, MN 55402
612.783.3000
www.allant-inc.com

Pulle HOMES



, 30 S.



Braun Intertec Corporation 11001 Hampshire Avenue S Minneapolis, MN 55438 Phone: 952.995.2000 Fax: 952.995.2020 Web: braunintertec.com

July 22, 2021

Project B2105970

Mr. Dean Lotter Mr. Paul Heuer Pulte Group 1815 Park Ridge Circle Chaska, MN 55318

Re: Geotechnical Evaluation

Noble Hill Development Stability and Seepage Analyses

9955 Spring Road Eden Prairie, Minnesota

Dear Mr. Lotter and Mr. Heuer:

Braun Intertec Corporation is pleased to provide this letter report summarizing our slope stability and seepage evaluation for ponds and slopes at the Noble Hill Development in Eden Prairie, Minnesota.

## **Project Information**

Based on the information provided and our discussions with you, the project includes a single-family housing development located at approximately 9955 Spring Road in Eden Prairie, Minnesota. The project includes cut slopes at approximately 3H:1V (horizontal to vertical) inclinations and three stormwater infiltration ponds. Braun Intertec provided the geotechnical evaluation for the planned development in 2019 and 2020 under our project numbers B1909967 and B1909967.00, respectively.

Based on meetings held in early June 2021, we understand the Riley Purgatory Black Creek Watershed District Board (RPBCWD) showed concerns and requested additional information for the site. The RPBCWD worked with Barr Engineering to produce Technical Memorandum – Technical Scope for Analysis of Noble Hills Development, prepared by Barr Engineering, dated June 22, 2021. Based on the Technical Memorandum, the primary concerns included the following:

- Stability of the moderately steep slopes during construction and following project build out.
- The effects of land disturbing activities, stormwater management, and vegetation work on erosion potential along the proposed slopes.
- Potential for groundwater seeps or springs along the steep slopes at the site.

The Technical Memorandum summarized three analysis approaches to provide additional information and analyses for the planned project. Based on information provided, the RPBCWD recommended following the "moderate" approach method summarized in the memorandum.

## **Reference Documents**

We reviewed the following information in June and July 2021 for use in our slope stability and seepage analyses.

- Technical Memorandum Technical Scope for Analysis of Noble Hills Development, prepared by Barr Engineering, dated June 22, 2021.
- Noble Hill, Eden Prairie, MN, Final Plat and Land Alteration Set, prepared by Alliant Engineering, Inc., dated May 20, 2021.
- Noble Hill Storm Water Management Study, Eden Prairie, MN, prepared by Alliant Engineering, Inc., dated May 20, 2021.
- Noble Hill Development/Standal Property Memorandum of Field Review Observations of Riley Purgatory Bluff Creek Watershed Possible Mapped Stream Locations, prepared by Alliant Engineering, Inc., dated May 3, 2021.
- Geotechnical Evaluation Report, Standal Property, Spring Road and June Grass Lane,
   Eden Prairie, MN, prepared by Braun Intertec, dated October 10, 2019 (B1909967).
- Supplemental Soil Borings, the Overlook Residential Development, prepared by Braun Intertec, dated March 5, 2020 (B1909967.00).
- Engineering Evaluation, Noble Hill Residential Development, prepared by Braun Intertec, dated May 26, 2021 (B1909967.01).



## **Scope of Services**

We performed our scope of services for the project in accordance with our Proposal QTB141677 to Pulte Group, dated June 29, 2021, and authorized on June 29, 2021. Our scope of services included the following tasks.

- Reviewing the background information and reference documents previously cited.
- Staking and clearing the exploration locations of underground utilities. We selected and staked the new exploration locations. We acquired the existing ground surface elevations and soil boring locations with GPS technology using the State of Minnesota's permanent GPS base station network. The Soil Boring Location Sketch included in the Appendix shows the approximate locations of the borings.
- Performing four standard penetration test (SPT) borings, denoted as ST-12 to ST-15, to nominal depths of 30 to 50 feet below grade across the site.
- Installing three piezometers in Borings ST-13, ST-14, and ST-15 and monitoring groundwater levels in the piezometers three to six times after installation.
- Performing a site reconnaissance to review the site potential areas of concern for signs of potential existing slope instability, exposed soils, springs/seeps, and other geologic features.
- Performing slope stability and seepage analyses for two cross-sections through the planned stormwater ponds and associated slopes. We completed analyses for existing and planned conditions based on the provided site plans and topographic survey information.
- Preparing this letter report to summarize our findings and analysis results.

## **Previous Geotechnical Information**

We completed 11 soil borings between September 2019 and January 2020 extending to depths of approximately 10 to 50 feet below the existing ground surface. In general, the soil borings encountered up to 2 feet of topsoil underlain by loose to medium dense sandy alluvial soils (SC, SM, SP-SM, and SP). Borings ST-3 and ST-4 are in the general vicinity of ponds IP-2 and IP-3. Groundwater was only encountered in Boring ST-4 at a depth of approximately 19 1/2 feet, corresponding to elevation of about 744 feet MSL.



## Site Reconnaissance

We completed a site reconnaissance on July 7, 2021. We walked the site, where safe to do so, in the area of the planned infiltration ponds, IB-2 and IB-3, and associated slopes leading up to the planned housing lots and down to the wetland boundary. There is an existing driveway that extends from Spring Road east up the slope to the existing house and barn. The site is partially tree-covered with large trees to the south and east of the barn and areas of a former Christmas tree farm to the east of the existing house. The rest of the area is grass- and brush-covered. There is an access road that is primarily grass-covered with some bare areas that extend to the east from the house and to the tree farm. Figure 1 shows a photograph of the existing tree farm access road and typical site conditions.





During our site reconnaissance, we did not observe signs of slope instability, seepage, or surficial erosion. Most of the slopes have inclinations of less than 2H:1V. In general, the large trees on and around the existing site slopes appear to be standing near-vertical, which potentially indicates little to no slope movement. There is evidence of runoff down the existing access roads, but it is not causing deeper erosion runnels or surficial slumps on or along the roads.



## **Soil Boring Results**

Table 1 provides a summary of the soil boring results, in the general order we encountered the strata. Please refer to the Log of Boring sheets attached to this letter for additional details. The attached Descriptive Terminology of Soil sheet includes definitions of abbreviations used in Table 1.

**Table 1. Subsurface Profile Summary\*** 

Strata	Soil Type - ASTM Classification	Range of Penetration Resistances	Commentary and Details
Topsoil/ topsoil fill	SP-SM, SM		<ul> <li>Predominantly SM.</li> <li>Dark brown to black.</li> <li>Thicknesses at boring locations varied from about 1 to 6 1/2 feet.</li> <li>Slightly organic.</li> <li>Trace gravel.</li> <li>Moisture condition generally moist.</li> </ul>
Fill	SP-SM	6 BPF	<ul> <li>Only encountered in Boring ST-12.</li> <li>General penetration resistance of 6 BPF.</li> <li>Moisture condition generally moist.</li> <li>Thickness at boring location of 2 1/2 feet.</li> <li>Trace organics.</li> <li>Trace gravel.</li> <li>Brown to dark brown.</li> </ul>
Alluvial	SP ,SP-SM, SM	2 to 36 BPF	<ul> <li>General penetration resistance of 4 to 20 BPF; very loose to medium dense.</li> <li>Moisture condition generally moist to wet.</li> <li>Variable quantities of gravel.</li> </ul>

<sup>\*</sup>Abbreviations defined in the attached Descriptive Terminology of Soil sheet.

The boring logs show the results of laboratory testing we performed, next to the tested sample depth. Lab testing was performed in general accordance with ASTM Standards.



## Groundwater

Table 2 summarizes the depths where we observed groundwater; the attached Log of Boring sheets also include this information and additional details. Additionally, we monitored the piezometers installed in Borings ST-13, ST-14, and ST-15 after installation and after rain events.

**Table 2. Groundwater Elevation Summary** 

Boring	Existing Ground Elevation (ft)	Date Measured	Depth to Groundwater <sup>2</sup> (ft)	GW Elevation <sup>2</sup> (ft)	Notes
ST-4	763.8	9/19/2019	19.5	744.3	Drilled <sup>3</sup>
ST-12	814.0	6/30/2021	NE	NE	Drilled
ST-13	780.39	7/1/2021	34.5	745.89	Drilled
(Piezo)		7/7/2021	35.48	744.91	Measured <sup>4</sup>
		7/13/2021	35.51	744.88	Measured
		7/15/2021	35.52	744.87	Measured
		7/19/2021	35.5	744.89	Measured
ST-14	824.86	6/30/2021	NE	<775.36	Drilled
(Piezo)		7/7/2021	49.26	775.6¹	Measured
		7/13/2021	NE	<775.36	Measured
		7/15/2021	NE	<775.36	Measured
		7/19/2021	NE	<775.36	Measured
ST-15	760.1	7/1/2021	20	740.1	Drilled
(Piezo)		7/7/2021	16.68	743.42	Measured
		7/13/2021	16.80	743.3	Measured
		7/15/2021	16.77	743.33	Measured
		7/19/2021	16.76	743.34	Measured

- 1. Apparent false reading
- 2. NE: Not encountered
- 3. Depth to groundwater measured during drilling the soil boring
- 4. Depth to groundwater measured days after drilling



It is our opinion that the piezometer installed in Boring ST-14 is dry. We had an apparent reading on July 7, 2021, but it equated to less than 1/2-inch of water and appears to be a remnant of the piezometer construction because the piezometer readings after the July 7, 2021 reading did not encounter groundwater. Although this piezometer is dry, it provides us information that the groundwater level has a flatter gradient as the existing slope increases (rises) up to the east.

## **Soil Properties for Slope Stability and Seepage Analyses**

We estimated the strength (effective peak friction angle) and hydraulic conductivity properties of the soils based on the results of the SPT borings, laboratory testing, empirical correlations, and geotechnical data from similar projects. The strength and hydraulic properties used in the analyses are presented in Tables 3 and 4, respectively.

**Table 3. Shear Strength Properties of Soil** 

		Effective Strength Pa	rameters
Formation	Unit Weight (pcf)	Friction Angle <sup>1</sup> (deg)	Cohesion (psf)
Silty sand fill	120	32	0
Silty sand	110	30	0
Poorly graded Sand	120	34	0

<sup>&</sup>lt;sup>1</sup>Estimated based on Figure 7 of the NAVFAC DM 7.01.

**Table 4. Hydraulic Conductivity Properties of Soil** 

Formation	Κ <sub>ν</sub> (ft/day)	Kհ <sup>1</sup> (ft/day)	K <sub>v</sub> /K <sub>h</sub>
Silty sand fill	0.5	1	0.5
Silty Sand	0.5	1	0.5
Poorly graded Sand	5	10	0.5

<sup>&</sup>lt;sup>1</sup>Estimated based on Figure 2.11 of "Correlations of Soil and Rock Properties in Geotechnical Engineering" by Ameratunga, Sivakugan and Das (2016).



## Slope Stability and Seepage Analyses Discussion

We developed the slope stability and seepage analysis computer models by overlaying the soil profiles interpreted from SPT borings along the sections on the topographic cross-sections provided to us. Further, we assigned the strength and hydraulic conductivity properties to each soil layer. The two cross-sections (designated as Sections A-A' and B-B') through the stormwater ponds and associated slopes are shown on the attached soil boring location sketch.

We performed the finite element seepage analyses with the Seep/W component of the GeoStudio, Version 2021.3, software suite to analyze seepage and pore-water pressures based on the known hydraulic boundary conditions. We estimated the steady-state groundwater based on the piezometric readings. For the transient seepage analysis, we specified time-total head functions based on the design high water levels in the ponds and Riley Creek. The results of the seepage analyses were incorporated into the slope stability models to calculate factor-of-safety values for steady-state and transient seepage conditions.

- Based on assumptions from Alliant and requirements from the State regulations, the water levels in the ponds will remain at the high water elevations (El. 762.7 for lower pond and El. 809.5 for upper pond) for approximately 12 hours and will recede to the bottom of the pond elevation in 60 hours (48 hours of drawdown).
- It will take 10 to 15 days to recede the seepage from the bottom of the pond to the groundwater through the soils below the pond.
- The water level in Riley Creek will be at El. 737.25 (100-year flood level) at least for the duration of high water levels in the ponds.

We performed the slope stability analyses using the Slope/W component of the GeoStudio, Version 2021.3, software suite. Slope/W is a limit equilibrium software that performs a search for the critical slip surface, a surface with the lowest factor of safety, for the combination of slope geometry, groundwater conditions, material parameters, and subsurface conditions. The minimum safety factor against instability is reported. Slope stability analyses were performed based on steady-state groundwater flow conditions estimated from the piezometric data and the transient flow conditions defined by the timetotal head functions as stated above.

We analyzed the slopes to meet or exceed an allowable factor of safety of at least 1.5, which is considered a standard design factor of safety for cut, fill, and natural slopes.



## **Seepage Analyses Results**

Based on the seepage analysis results, we found no significant groundwater mounding below the ponds. However, a rise in groundwater near the toe of the slope is expected from a simultaneous rise in water level in Riley Creek. Graphical results of the selected seepage analyses are attached.

## **Slope Stability Analyses Results**

The results of our stability analyses indicate the factor-of-safety of the existing and proposed slopes exceeded the minimum target factor-of-safety values for both steady-state and transient groundwater flow conditions. Graphical results of the selected stability analyses are attached.

## **Conclusions**

Based on our field exploration, we encountered sandy alluvial soils common to this area. Additionally, the groundwater monitoring completed in the piezometers showed steady groundwater levels. We did not observe signs of existing slope instability or seepage during our site reconnaissance.

Based on our soil information and slope stability analyses, the proposed cut and fill slopes meet and/or exceed the recommended factor of safety of 1.5. We assume that a Sediment and Erosion Control Plan has been submitted to the RPBCWD for protecting the planned 3H:1V slopes during construction and during initial planting/seeding to reduce the potential for surficial erosion.

Based on our analyses, we do not expect significant variation in the groundwater flow pattern, due to ponding of water in the infiltration basins, that could affect the stability of the slope or the ponds. Additionally, the seepage models indicated no significant groundwater mounding below the ponds.

### **Procedures**

We drilled the penetration test borings with an all-terrain vehicle-mounted core and auger drill equipped with hollow-stem auger. We performed the borings in general accordance with ASTM D6151 taking penetration test samples at 2 1/2- or 5-foot intervals in general accordance with ASTM D1586. The boring logs show the actual sample intervals and corresponding depths.

We sealed penetration test boreholes meeting the Minnesota Department of Health (MDH) Environmental Borehole criteria with an MDH-approved grout. We will forward the sealing records for those boreholes to the Minnesota Department of Health Well Management Section.



Attached are the Log of Boring sheets for our penetration test borings. The logs identify and describe the penetrated geologic materials, and present the results of penetration resistance and other in-situ tests performed. We inferred strata boundaries from changes in the penetration test samples and the auger cuttings. Because we did not perform continuous sampling, the strata boundary depths are only approximate. The boundary depths likely vary away from the boring locations, and the boundaries themselves may occur as gradual rather than abrupt transitions.

We visually and manually classified the geologic materials encountered based on ASTM D2488. When we performed laboratory classification tests, we used the results to classify the geologic materials in accordance with ASTM D2487. The Appendix includes a chart explaining the classification system we used.

## Qualifications

We developed our evaluation and recommendations from a limited amount of site information. Variations in site conditions may not be revealed until performing additional exploration work or starting construction. If future activity for this project reveals any such variations, you should notify us so that we may reevaluate our recommendations. Such variations could increase construction costs, and we recommend including a contingency to accommodate them.

## **Continuity of Professional Responsibility**

We based this report on a limited amount of information, and we made a number of assumptions to help us develop our recommendations. We should be retained to review the geotechnical aspects of the designs and specifications. This review will allow us to evaluate whether we anticipated the design correctly, if any design changes affect the validity of our recommendations, and if the design and specifications correctly interpret and implement our recommendations.

### Standard of Care

In performing its services, Braun Intertec used that degree of care and skill ordinarily exercised under similar circumstances by reputable members of its profession currently practicing in the same locality. No warranty, express or implied, is made.

### General

In performing its services, Braun Intertec used that degree of care and skill ordinarily exercised under similar circumstances by reputable members of its profession currently practicing in the same locality. No warranty, express or implied, is made.



To have questions answered or schedule a time to meet and discuss our approach to this project further, please contact Chad Lukkarila at 952.995.2322 (clukkarila@braunintertec.com) or Gregg Jandro at 952.995.2270 (gjandro@braunintertec.com).

**OFESSIONAL** 

Sincerely,

### **BRAUN INTERTEC CORPORATION**

### **Professional Certification:**

I hereby certify that this plan, specification, or report was prepared by me or under my direct supervision and that I am a duly Licensed Professional Engineer under the laws of the State of Minnesota.

Chad R. Lukkarila, PE

Group Manager, Senior Engineer

License Number: 54438

July 22, 2021

Bryan J. Ripp, PE, CFM

Senior Engineer

Gregg R. Jandro, PE, PG

Vice President, Principal Engineer

Attachments:

Soil Boring Location Sketch

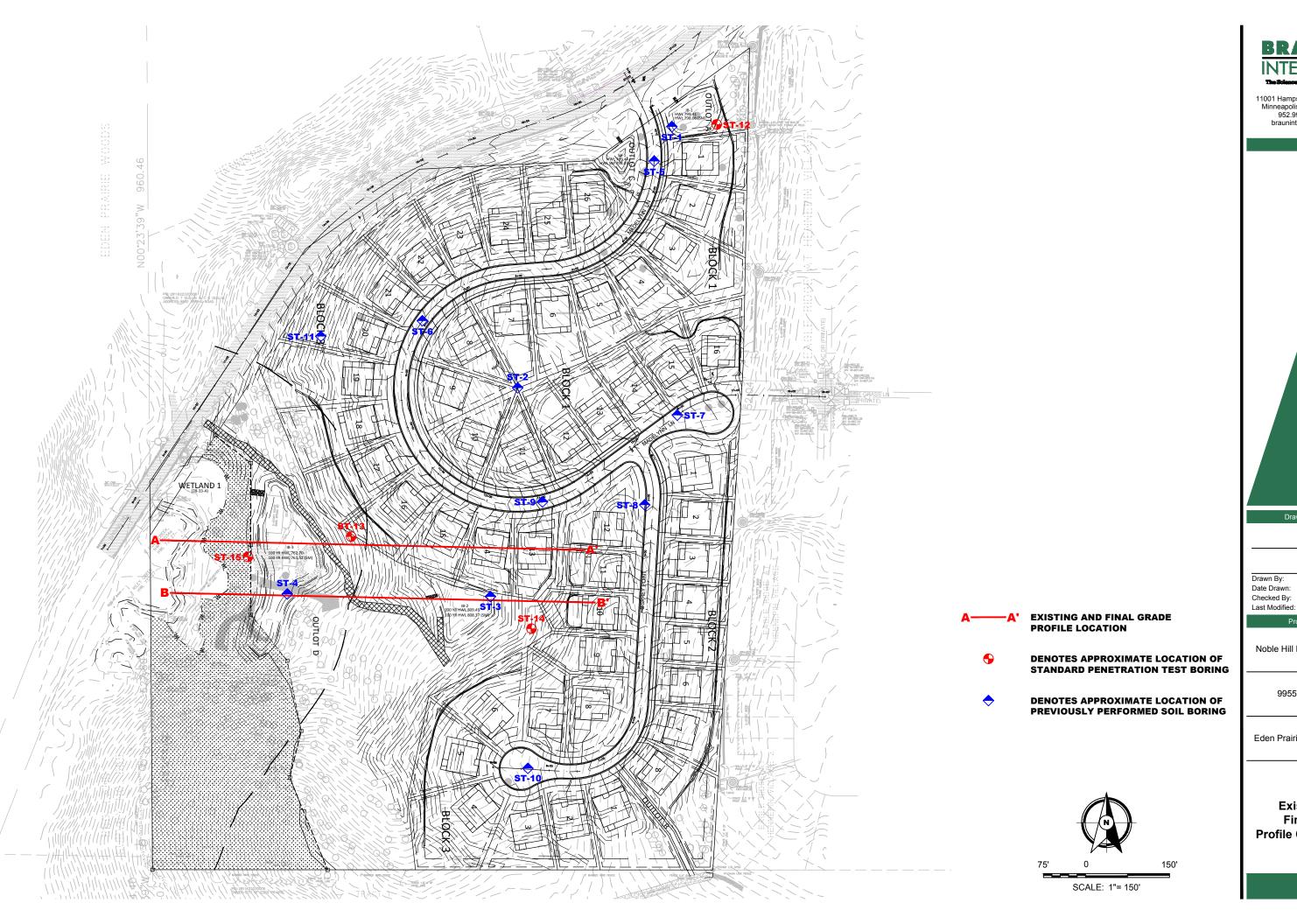
Log of Boring Sheets ST-12 through ST-15

Descriptive Terminology of Soil

Cross-Section A-A' Seepage and Stability Analyses

Cross-Section B-B' Seepage and Stability Analyses





11001 Hampshire Avenue S Minneapolis, MN 55438 952.995.2000 braunintertec.com

Project No: B2105970

Drawing No: B2105970

JAG

7/12/21

Noble Hill Development

9955 Spring Road

Eden Prairie, Minnesota

Existing and Final Grade **Profile Overview** 



See Descriptive Terminology sheet for explanation of abbreviations

Project	Nu	mbe	r B	210597	0				BORING:			ST-12	
Geotecl Noble H	hnid Iill I	cal E Deve	Eval elop	uation		rie			LOCATION:	See att	ached sket		
955 Sp												T	
Eden Pı	rair				T				NORTHING:		112305	EASTING:	475878
RILLER:			. Gorr	1	LOGGED BY:	C.	Lukkarila		START DAT		06/30/21		06/30/21
SURFACE ELEVATION:		814.0	ft		504	METHOD:	3 1/4" HSA		SURFACING	3: 	Soil	WEATHER:	Sunny
Elev./ Depth ft	Water Level		(Soi		escription of Ma 2488 or 2487; 1110-1-2908	Rock-USACE	EM	Callipia	Blows (N-Value) Recovery	q <sub>p</sub> tsf	MC %	Tests or	Remarks
242 -					(SM), fine to m		d,						
812.5 1.5 810.0	<u> </u>		FILL SM)	: POORL , fine to m	lack, moist (TO Y GRADED SA nedium-grained brown, moist	AND with SILT		7	2-3-3 (6) 12"				
4.0		^^^	fine	to coarse	ADED SAND w -grained, trace o medium dens	Gravel, brown	n, ´ 5 ─ \		3-4-5 (9) 18"				
									3-7-7 (14) 18"				
-							10 —		3-5-7 (12) 18"		11	P200=10%	
-									5-7-8 (15) 18"				
-							15		5-7-8 (15) 18"		7		
796.0 18.0	-		med		ADED SAND (Sed, light brown VIUM)		um – 20 –	Z	6-10-13 (23) 18"		5	P200=4%	
· · ·							25 —	7	4-8-10 (18) 18"				
783.0					END OF BOR		30-	7	5-9-12 (21) 18"			Water not obs	erved while
- - 2105970			Воі	ring then	backfilled wit		grout				2:07/22/2021	ST-1	2 page 1 of

B2105970 Braun Intertec Corporation Print Date:07/22/2021 ST-12 page 1 of 1



See Descriptive Terminology sheet for explanation of abbreviations

The Science You Build								Termino	ology sheet	for explanation of	of abbreviations
Project Nu			0				BORING:			ST-13	
Geotechni							LOCATION:	See atta	ached sket	ch	
Noble Hill 9955 Sprin	g Ro	ad	Eden Prai	rie							
Eden Prair	ie, Mi	innesota					NORTHING	:	11569	EASTING:	475225
DRILLER:	C. (	Gorman	LOGGED BY:		C. Lukkar	ila	START DAT	START DATE: 07/01/21 END			07/01/21
SURFACE ELEVATION:	780.4 f			METHOD:	3 1/4	l" HSA	SURFACIN	G:	Soil	WEATHER:	Sunny
Elev./ Depth Mater ft	(	De (Soil-ASTM D	scription of Ma 2488 or 2487; 1110-1-2908	Rock-USA	CE EM	Sample	Blows (N-Value) Recovery	q <sub>₽</sub> tsf	MC %	Tests or F	Remarks
- 779.6 - 0.8 	\f \t t	POORLY GRA fine to medium brown, moist ( SILTY SAND ( trace Gravel, b (ALLUVIUM)	n-grained, trace TOPSOIL) SM), fine to m	e roots, dai edium-grai	ned,	5	1-2-2 (4) 10" 4-2-1 (3) 12" 3-4-4				
771.4 - 9.0 	r	POORLY GRA medium-graine loose to dense	ed, light brown			10-	(8) 18" 4-4-5 (9) 18" 3-6-7		15	P200=12%	
- - - - - - - -						15	(13) 18" 4-6-7 (13) 18"		4		
- - - - - - -						20	5-6-9 (15) 18"				
- - - - - - -						25	3-5-7 (12) 18"				
-						30	4-12-14 (26) 18"		5	P200=5%	
		Cor	ntinued on ne	ext page							

B2105970 Braun Intertec Corporation Print Date:07/22/2021 ST-13 page 1 of 2



See Descriptive Terminology sheet for explanation of abbreviations

	d On.	240507					Termino	logy sheet	for explanation of	of abbreviations
Project Nu			U			BORING:	2 44 -		ST-13	
Geotechni Noble Hill 9955 Sprin	Develo	pment - I	Eden Prai	rie		LOCATION: §	see atta	icned sket	cn	
Eden Prair	ie, Mini	nesota				NORTHING:		11569	EASTING:	475225
DRILLER:	C. Gor	rman	LOGGED BY:	C.	Lukkarila	START DATE	i:	07/01/21	END DATE:	07/01/21
SURFACE ELEVATION:	780.4 ft	RIG: 75	04	METHOD:	3 1/4" HSA	SURFACING	:	Soil	WEATHER:	Sunny
Elev./ Jage 1	(Sc		scription of Ma 2488 or 2487; 1110-1-2908	Rock-USACE	Sample	Blows (N-Value) Recovery	q <sub>₽</sub> tsf	MC %	Tests or I	Remarks
- \\ \\ \\ \\ \\ \\ \\ \\ \\ \\ \\ \\ \\	me loo:	dium-graine	ADED SAND (Sed, light brown e (ALLUVIUM) t	, moist to wet	, 35	4-10-12 (22) 18"				
- - - - - - - -					40	5-16-20 (36) 18"				
    734.4 46.0			END OF BOF		45	5-10-12 (22) 18"			1 inch piezom to 45 feet Water observe	
					50 —  55 —  60 —  — — — — — — — — — — — — — — — — — —				feet while drilli	
					65 —					

B2105970 Braun Intertec Corporation Print Date:07/22/2021 ST-13 page 2 of 2



See Descriptive Terminology sheet for explanation of abbreviations

Project	Nu	mbe	r B	21059 <sup>-</sup>	70				BORING:		<u> </u>	ST-14	
Geotec	hni	cal E	€val	uatior	1				LOCATION	: See atta	ached sket		
			-		- Eden Pra	airie							
9955 Sp  Eden P									NORTHING	6: 1	11405	EASTING:	475547
DRILLER:		-	. Gorr		LOGGED BY	′: C	. Lukkaril	a	START DAT	 E:	06/30/21	END DATE:	06/30/21
SURFACE ELEVATION:		824.9	ft	RIG: 7	 7504	METHOD:	3 1/4"	'HSA	SURFACIN	G:	Soil	WEATHER:	Sunny
	Water Level		(Soi		Description of N D2488 or 2487 1110-1-29	; Rock-USAC	E EM	Sample	Blows (N-Value) Recovery	q <sub>p</sub> tsf	MC %	Tests or R	emarks
823.7 - 1.2 - 1.2 			Mois SILT trace (ALL	et (TOPS Y SAND e Gravel LUVIUM) avel lens	es at 7 1/2 fee	medium-grain noist, loose t	ed,	5 — \	2-2-2 (4) 18" 2-2-2 (4) 18" 2-3-3 (6) 18" 2-3-3 (6) 18" 7-9-9 (18) 18"		13	P200=15%	
- - - - - - - - - - - - - - - - - - -			POC med	DRLY GF lium-grai	RADED SAND ned, light brow	n, moist, med		15 —	18" 11-10-11 (21) 10" 4-11-15				
- - - - - - - - - - - - - - - - - - -			dens	se to der	nse (AĽLUVIUI	M)		25 —	(26) 18" 4-10-12 (22) 18"		5		
				C	ontinued on r		Intertec Co	30 —	5-10-13 (23) 18"		07/22/2021	ST-14	page 1 of 2



See Descriptive Terminology sheet for explanation of abbreviations

The Science Y			D240507	^			5		Termino	logy sheet	for explanation of ST-14	of abbreviations
			B210597 aluation	U				BORING:	Soo atta	schod skote		
	till l	Develo	opment -	Eden Prai	rie			LOCATION	see alla	iched sket	ы	
Eden P	rair	ie, Mir	nnesota					NORTHING:	1	11405	EASTING:	475547
DRILLER:		C. G	orman	LOGGED BY:	C. L	ukkarila		START DATE	:	06/30/21	END DATE:	06/30/21
SURFACE ELEVATION:		824.9 ft	RIG: 75	504	METHOD:	3 1/4" HS/	4	SURFACING	:	Soil	WEATHER:	Sunny
Elev./ Depth ft	Water Level	(S		escription of Ma 2488 or 2487; 1110-1-2908	Rock-USACE	EM	Sample	Blows (N-Value) Recovery	q <sub>₽</sub> tsf	MC %	Tests or F	Remarks
- - - - -		m	edium-grain	ADED SAND (Sed, light brown se (ALLUVIUM)	, moist, mediu	m 35—	X	4-6-7 (13) 18"				
- - - - - -						40 —	X	4-11-16 (27) 18"				
     		7	Trace Gravel	at 45 feet		45 — —	X	4-10-12 (22) 18"			1 inch piezom	eter installed
 - 775.4						_					to 49 1/2 feet	
49.5 - - - - - -				END OF BOF	RING	50 — — — —		4-16-18 (34) 18"			Water not obsidrilling.	erved while
- - - -						55 — —						
- - - - -						_ _ _						
   						60 — — —						
- - - - -						65 —						
- - - -										27/20/2004		

B2105970 Braun Intertec Corporation Print Date:07/22/2021 ST-14 page 2 of 2



See Descriptive Terminology sheet for explanation of abbreviations

Cocation   Cocation	DOCATION: See attached sketch   Noble Hill Development - Eden Prairie	Project	Nu	mbe	r B	210597	70				BORING:		<u> </u>	ST-15	
SPATE   STATE   STAT	### Spring Road  Eden Prairie, Minnesota    NORTHING:   111533   EASTING:   47804    NORTHING:   111533   EASTING:   47804    METHOD:   3 1/4" HSA   SURFACING:   WEATHER:   07/01/2!   END DATE:   07/01/2!	Geotec	hni	cal E	Eval	uation					LOCATION:	See atta	ached sket		
DRILLER	DRILLER:				-	ment -	- Eden Pra	irie							
Silty SAND (SM), fine to medium-grained, trace Gravel, dark brown, moist, lose (ALLUVIUM)   Silty SAND (SM), fine to medium-grained, trace Gravel, dark brown, moist, lose (ALLUVIUM)   Silty SAND (SM), fine to medium-grained, trace Gravel, dark brown, moist, lose (ALLUVIUM)   Silty SAND (SM), fine to medium-grained, trace Gravel, dark brown, moist, lose (ALLUVIUM)   Silty SAND (SM), fine to medium-grained, trace Gravel, dark brown, moist, lose (ALLUVIUM)   Silty SAND (SM), fine to medium-grained, trace Gravel, dark brown, moist, lose (ALLUVIUM)   Silty SAND (SM), fine to medium-grained, trace Gravel, dark brown, moist, lose (ALLUVIUM)   Silty SAND (SM), fine to medium-grained, trace Gravel, dark brown, moist, lose (ALLUVIUM)   Silty SAND (SM), fine to medium-grained, trace Gravel, dark brown, moist, lose (ALLUVIUM)   Silty SAND (SM), fine to medium-grained, trace Gravel, dark brown, moist, lose (ALLUVIUM)   Silty SAND (SM), fine to medium-grained, trace Gravel, dark brown, moist, lose (ALLUVIUM)   Silty SAND (SM), fine to medium-grained, trace Gravel, brown, moist, lose (ALLUVIUM)   Silty SAND (SM), fine to medium-grained, trace Gravel, brown, moist, lose (ALLUVIUM)   Silty SAND (SM), fine to medium-grained, trace Gravel, brown, moist, lose (SAND (SM), fine to medium-grained, trace Gravel, brown, moist, lose (SAND (SM), fine to medium-grained, trace Gravel, brown, moist, lose (SAND (SM), fine to medium-grained, trace Gravel, brown, moist, lose (SAND (SM), fine to medium-grained, trace Gravel, brown, moist, lose (SAND (SM), fine to medium-grained, trace Gravel, brown, moist, lose (SAND (SM), fine to medium-grained, trace Gravel, brown, moist, lose (SAND (SM), fine to medium-grained, trace Gravel, brown, moist, lose (SAND (SM), fine to medium-grained, trace Gravel, brown, moist, lose (SAND (SM), fine to medium-grained, trace Gravel, brown, moist, lose (SAND (SM), fine to medium-grained, trace Gravel, dark brown, moist, lose (SAND (SM), fine to medium-grained, trace Gravel, dark brown, moist, lose (SAND (SM), fin	Comparison   Com			_		esota					NORTHING	: 1	11533	EASTING:	475041
Description of Materials   Description of Materials   Description of Materials   Description of Materials   Signify organic, trace product   Signify organic, trace	Description of Materials   Description of Mate	DRILLER:		С	. Gorr	man	LOGGED BY:	C	C. Lukkar	ila	START DATE: 07/01/2			END DATE:	07/01/21
Company   Comp	Coling   C	SURFACE ELEVATION:		760.1	ft	RIG: 7	504	METHOD:	3 1/4	1" HSA	SURFACING:			WEATHER:	
Silghtly organic, trace roots, trace Gravel, dark brown to black (TOPSOIL)   1-1-2 (3) 10"   1-1-2 (3) 10"   1-1-2 (3) 10"   1-1-2 (3) 10"   1-2-2 (4) 18"   1-1-2 (4) 18"	Slightly organic, trace roots, trace Gravel, dark brown to black (TOPSOIL)   1-1-2 (3) 10"   1-1-2 (4) 10"	Elev./ Depth ft	Water		(Soil-ASTM D2488 or 2487; Rock-USACE EM 1110-1-2908)						(N-Value)			Tests or F	Remarks
741.1	POORLY GRADED SAND with SILT (SP-SM), fine to medium-grained, trace Gravel, brown, moist, very loose (ALLUVIUM)  2-1-1 (2) 18"  2-2-2 (4) 18"  21 P200=8%  1 inch piezometer installed to 30 feet  30 — 2-2-1 (3) 18"  Water observed at 20.0	6.5 - _ _ 751.1			POC fine brow	DRLY GR to mediul vn, moist, TY SAND e Gravel,	ADED SAND of m-grained, trace (ALLU) (SM), fine to not trace Clay, da	with SILT (SF ce Gravel, da /IUM)	P-SM), irk	10 - \	(3) 10" 1-1-2 (3) 10" 1-2-2 (4) 18" 4-5-5 (10) 18" 3-5-5 (10) 18" 4-5-5		16	P200=26%	
	<u>-                                    </u>	_ 19.0             	$\square$		fine	to mediu	m-grained, trac ose (ALLUVIU	ce Gravel, br		20 — \ \ \ \ \ \ \ \ \ \ \ \ \ \ \ \ \ \	2-1-1 (2) 18" 2-2-2 (4) 18"		21	P200=8%  1 inch piezometo 30 feet Water observe	d at 20.0

B2105970 Braun Intertec Corporation Print Date:07/22/2021 ST-15 page 1 of 1



# Descriptive Terminology of Soil

Based on Standards ASTM D2487/2488 (Unified Soil Classification System)

	Criteria f	or Assigning G	roun Symh	ols and		Soil Classification
		lames Using La			Group Symbol	Group Name <sup>B</sup>
Ē	Gravels	Clean Gr	avels	$C_u \ge 4$ and $1 \le C_c \le 3^D$	GW	Well-graded gravel <sup>E</sup>
ed o	(More than 50% of coarse fraction	(Less than 5	% fines <sup>c</sup> )	$C_u < 4$ and/or $(C_c < 1 \text{ or } C_c > 3)^D$	GP	Poorly graded gravel <sup>E</sup>
<b>I Soi</b> stain /e)	retained on No. 4	Gravels wit	th Fines	Fines classify as ML or MH	GM	Silty gravel <sup>E F G</sup>
ainec 3% re 3 siev	retained on No. 4 sieve)		2% fines <sup>c</sup> )	Fines Classify as CL or CH	GC	Clayey gravel <sup>E F G</sup>
Coarse-grained Soils (more than 50% retained on No. 200 sieve)	Sands	Clean Sa	ands	$C_u \ge 6$ and $1 \le C_c \le 3^D$	SW	Well-graded sand
parse- e than No.	(50% or more coarse	(Less than 5	% fines <sup>H</sup> )	$C_u < 6 \text{ and/or } (C_c < 1 \text{ or } C_c > 3)^D$	SP	Poorly graded sand
J Jou	fraction passes No. 4	Sands wit	h Fines	Fines classify as ML or MH	SM	Silty sand <sup>FGI</sup>
	sieve)	(More than 12% fines <sup>H</sup> )		Fines classify as CL or CH	SC	Clayey sand <sup>F G I</sup>
		PI > 7		PI > 7 and plots on or above "A" line <sup>J</sup>		Lean clay <sup>KLM</sup>
the	Silts and Clays (Liquid limit less than	inorganic	PI < 4 or p	olots below "A" line <sup>J</sup>	ML	Silt <sup>KLM</sup>
Fine-grained Soils 50% or more passes the No. 200 sieve)	50)	Organic		nit – oven dried nit – not dried <0.75	OL	Organic clay KLMN Organic silt KLMO
graine more		Inorganic	PI plots o	n or above "A" line	CH	Fat clay <sup>KLM</sup>
"ine- % or No	Silts and Clays		PI plots b	elow "A" line	MH	Elastic silt <sup>K L M</sup>
(50	(Liquid limit 50 or more)	Organic	Liquid Limit – oven dried Liquid Limit – not dried		ОН	Organic clay KLMP Organic silt KLMQ
Hi	Highly Organic Soils Primarily organic matter, dark in color, and organic odor					Peat

- Based on the material passing the 3-inch (75-mm) sieve.
- If field sample contained cobbles or boulders, or both, add "with cobbles or boulders, or both" to group name.
- Gravels with 5 to 12% fines require dual symbols:

GW-GM well-graded gravel with silt

GW-GC well-graded gravel with clay

GP-GM poorly graded gravel with silt

GP-GC poorly graded gravel with clay

- $C_c = (D_{30})^2 / (D_{10} \times D_{60})$ D.  $C_u = D_{60} / D_{10}$
- If soil contains ≥ 15% sand, add "with sand" to group name.
- If fines classify as CL-ML, use dual symbol GC-GM or SC-SM.
- G. If fines are organic, add "with organic fines" to group name.
- H. Sands with 5 to 12% fines require dual symbols:

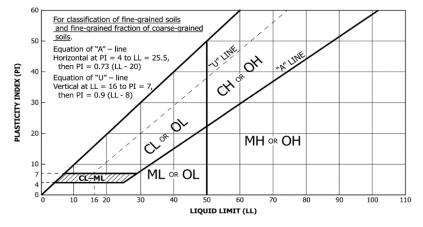
SW-SM well-graded sand with silt

SW-SC well-graded sand with clay

SP-SM poorly graded sand with silt

SP-SC poorly graded sand with clay

- If soil contains  $\geq$  15% gravel, add "with gravel" to group name.
- If Atterberg limits plot in hatched area, soil is CL-ML, silty clay. J.
- If soil contains 15 to < 30% plus No. 200, add "with sand" or "with gravel", whichever is
- If soil contains ≥ 30% plus No. 200, predominantly sand, add "sandy" to group name.
- M. If soil contains  $\geq$  30% plus No. 200 predominantly gravel, add "gravelly" to group name.
- PI ≥ 4 and plots on or above "A" line.
- PI < 4 or plots below "A" line. 0.
- PI plots on or above "A" line. P.
- PI plots below "A" line.



## **Laboratory Tests**

DD Dry density, pcf Pocket penetrometer strength, tsf  $q_p$ WD Wet density, pcf Unconfined compression test, tsf  $\mathbf{q}_{\upsilon}$ P200 % Passing #200 sieve Liquid limit LL MC Moisture content, % PL Plastic limit OC Organic content, % ы Plasticity index

	<b>Particle Size Identification</b>
rs	over 12"

Boulders..... over 12 Cobbles..... 3" to 12"

Coarse........... 3/4" to 3" (19.00 mm to 75.00 mm) Fine...... No. 4 to 3/4" (4.75 mm to 19.00 mm)

Coarse...... No. 10 to No. 4 (2.00 mm to 4.75 mm) Medium...... No. 40 to No. 10 (0.425 mm to 2.00 mm) Fine...... No. 200 to No. 40 (0.075 mm to 0.425 mm)

Silt...... No. 200 (0.075 mm) to .005 mm Clay..... < .005 mm

Relative Proportions<sup>L, M</sup>

trace..... 0 to 5% little..... 6 to 14% with..... ≥ 15%

#### **Inclusion Thicknesses**

lens..... 0 to 1/8" seam...... 1/8" to 1" layer..... over 1"

#### **Apparent Relative Density of Cohesionless Soils**

very loose	U (U 4 BPF
Loose	5 to 10 BPF
Medium dense	11 to 30 BPF
Dense	31 to 50 BPF
Very dense	over 50 BPF

Consistency of	Blows	Approximate Unconfined
Cohesive Soils	Per Foot	<b>Compressive Strength</b>
Very soft	0 to 1 BPF	< 0.25 tsf
Soft	2 to 4 BPF	0.25 to 0.5 tsf
Medium	5 to 8 BPF	0.5 to 1 tsf
Stiff	9 to 15 BPF	1 to 2 tsf
Very Stiff	16 to 30 BPF	2 to 4 tsf
Hard	over 30 BPF.	> 4 tsf

#### **Moisture Content:**

Dry: Absence of moisture, dusty, dry to the touch.

Moist: Damp but no visible water.

Wet: Visible free water, usually soil is below water table.

### **Drilling Notes:**

Blows/N-value: Blows indicate the driving resistance recorded for each 6-inch interval. The reported N-value is the blows per foot recorded by summing the second and third interval in accordance with the Standard Penetration Test, ASTM D1586.

Partial Penetration: If the sampler could not be driven through a full 6-inch interval, the number of blows for that partial penetration is shown as #/x" (i.e. 50/2"). The N-value is reported as "REF" indicating refusal.

**Recovery:** Indicates the inches of sample recovered from the sampled interval. For a standard penetration test, full recovery is 18", and is 24" for a thinwall/shelby tube sample.

WOH: Indicates the sampler penetrated soil under weight of hammer and rods alone; driving not required.

WOR: Indicates the sampler penetrated soil under weight of rods alone; hammer weight and driving not required.

Water Level: Indicates the water level measured by the drillers either while drilling ( $\nabla$ ), at the end of drilling ( $\nabla$ ), or at some time after drilling ( \( \square \).

Standard Penetration Test Modified California (MC)



Rock Core

Thinwall (TW)/Shelby Tube (SH)



**Grab Sample** 

Dynamic Cone Penetrometer

Texas Cone Penetrometer



Last Edited By: Rahman, Mohd

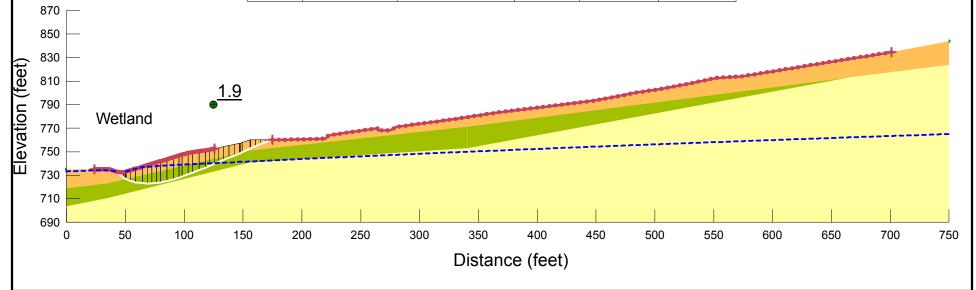
Date: 07/20/2021

**Effective Stress Analysis** 

Name: 1A. Regular Groundwater Level

Kind: SLOPE/W

Color	Name	Slope Stability Material Model	Unit Weight (pcf)	Effective Cohesion (psf)	Effective Friction Angle (°)
	1. Silty Sand	Mohr-Coulomb	110	0	30
	2. Sand/Silty Sand	Mohr-Coulomb	110	0	30
	3. Sand	Mohr-Coulomb	120	0	34



Last Edited By: Rahman, Mohd

Date: 07/20/2021

**Effective Stress Analysis** 

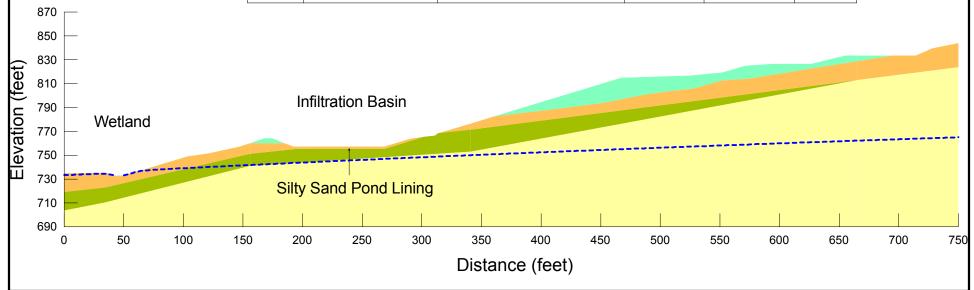
Section A-A'

Name: A. Steady-State Seepage

**Kind: SEEP/W** 

Analysis Type: Steady-State Checked By: Chad Lukkarila

Color	Name	Hydraulic Material Model	Vol. WC. Function	K-Function	Ky'/Kx' Ratio
	1. Silty Sand	Saturated / Unsaturated	Silty Sand	Silty Sand	0.5
	2. Sand/Silty Sand	Saturated / Unsaturated	Sand	Sand	0.5
	3. Sand	Saturated / Unsaturated	Sand	Sand	0.5
	4. Silty Sand Fill	Saturated / Unsaturated	Silty Sand	Silty Sand	0.5



Last Edited By: Rahman, Mohd

Date: 07/20/2021

**Effective Stress Analysis** 

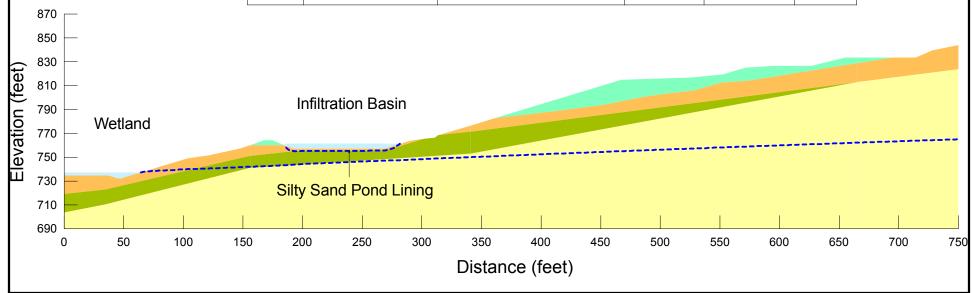
Section A-A'

Name: B. Transient Seepage

Kind: SEEP/W

Analysis Type: Transient Checked By: Chad Lukkarila

Color	Name	Hydraulic Material Model	Vol. WC. Function	K-Function	Ky'/Kx' Ratio
	1. Silty Sand	Saturated / Unsaturated	Silty Sand	Silty Sand	0.5
	2. Sand/Silty Sand	Saturated / Unsaturated	Sand	Sand	0.5
	3. Sand	Saturated / Unsaturated	Sand	Sand	0.5
	4. Silty Sand Fill	Saturated / Unsaturated	Silty Sand	Silty Sand	0.5



Last Edited By: Rahman, Mohd

Date: 07/20/2021

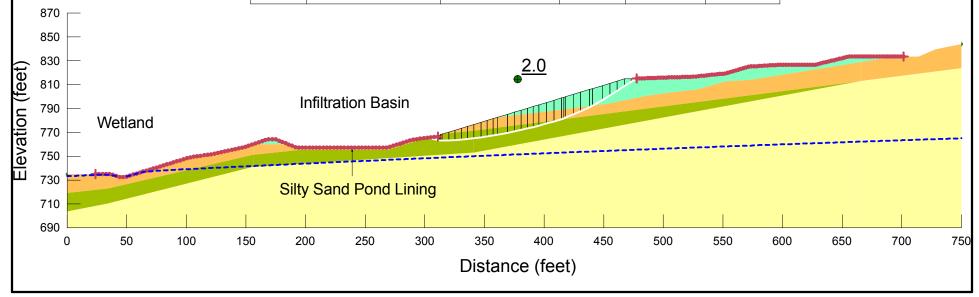
**Effective Stress Analysis** 

Section A-A'

Name: 1A. Cut Slope Stability

Kind: SLOPE/W

Color	Name	Slope Stability Material Model	Unit Weight (pcf)	Effective Cohesion (psf)	Effective Friction Angle (°)
	1. Silty Sand	Mohr-Coulomb	110	0	30
	2. Sand/Silty Sand	Mohr-Coulomb	110	0	30
	3. Sand	Mohr-Coulomb	120	0	34
	4. Silty Sand Fill	Mohr-Coulomb	120	0	32



Last Edited By: Rahman, Mohd

Date: 07/20/2021

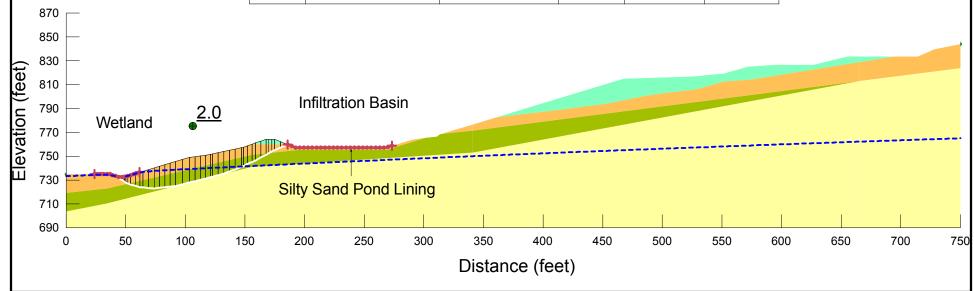
**Effective Stress Analysis** 

Section A-A'

Name: 2A. Pond Stability (Dry Pond)

Kind: SLOPE/W

Color	Name	Slope Stability Material Model	Unit Weight (pcf)	Effective Cohesion (psf)	Effective Friction Angle (°)
	1. Silty Sand	Mohr-Coulomb	110	0	30
	2. Sand/Silty Sand	Mohr-Coulomb	110	0	30
	3. Sand	Mohr-Coulomb	120	0	34
	4. Silty Sand Fill	Mohr-Coulomb	120	0	32



Last Edited By: Rahman, Mohd

Date: 07/20/2021

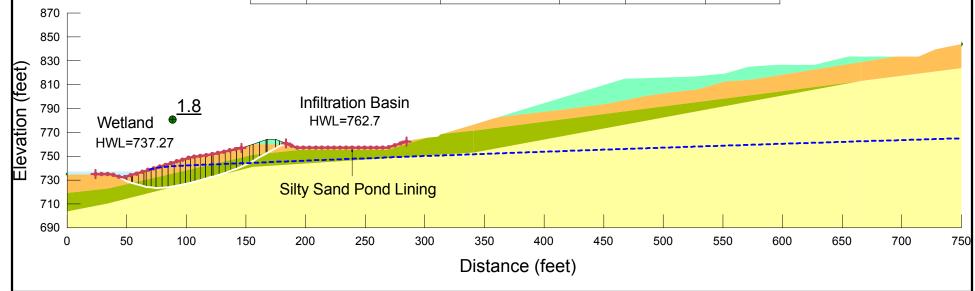
**Effective Stress Analysis** 

Section A-A'

Name: 1B. Pond Stability (HWL)

**Kind: SLOPE/W** 

Color	Name	Slope Stability Material Model	Unit Weight (pcf)	Effective Cohesion (psf)	Effective Friction Angle (°)
	1. Silty Sand	Mohr-Coulomb	110	0	30
	2. Sand/Silty Sand	Mohr-Coulomb	110	0	30
	3. Sand	Mohr-Coulomb	120	0	34
	4. Silty Sand Fill	Mohr-Coulomb	120	0	32



Last Edited By: Rahman, Mohd

Date: 07/20/2021

**Effective Stress Analysis** 

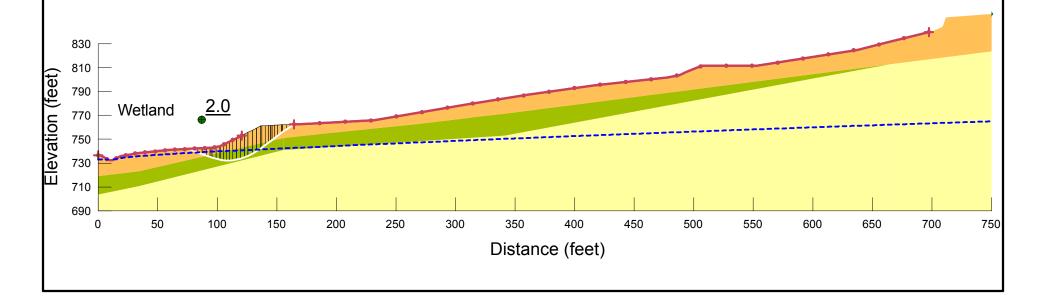
Name: 1A. Regular Geoundwater Level

**Kind: SLOPE/W** 

**Analysis Type: Spencer** 

**Checked By: Chad Lukkarila** 

Color	Name	Slope Stability Material Model	Unit Weight (pcf)	Effective Cohesion (psf)	Effective Friction Angle (°)
	1. Silty Sand	Mohr-Coulomb	110	0	30
	2. Sand/Silty Sand	Mohr-Coulomb	110	0	30
	3. Sand	Mohr-Coulomb	120	0	34
	4. Silty Sand Fill	Mohr-Coulomb	120	0	32



Last Edited By: Rahman, Mohd

Date: 07/20/2021

**Effective Stress Analysis** 

**Section B-B'** 

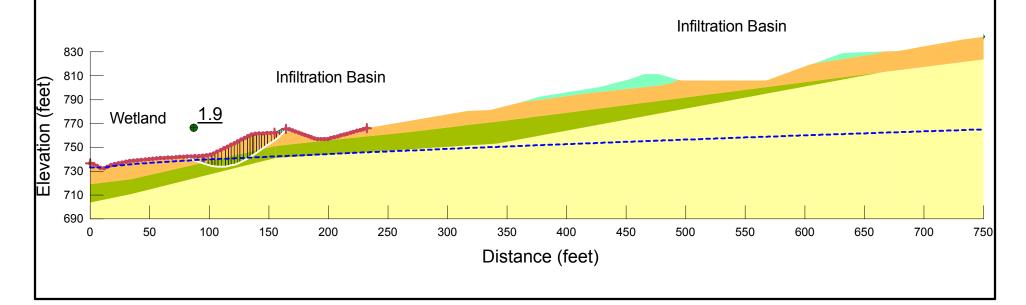
Name: 1A. Lower Basin Stability (Dry Pond)

Kind: SLOPE/W

Analysis Type: Spencer

Checked By: Chad Lukkarila

Color	Name	Slope Stability Material Model	Unit Weight (pcf)	Effective Cohesion (psf)	Effective Friction Angle (°)
	1. Silty Sand	Mohr-Coulomb	110	0	30
	2. Sand/Silty Sand	Mohr-Coulomb	110	0	30
	3. Sand	Mohr-Coulomb	120	0	34
	4. Silty Sand Fill	Mohr-Coulomb	120	0	32



Last Edited By: Rahman, Mohd

Date: 07/20/2021

**Effective Stress Analysis** 

**Section B-B'** 

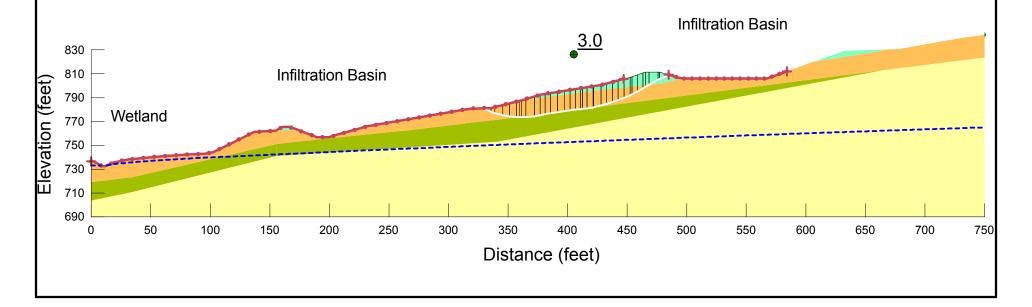
Name: 2A. Upper Basin Stability (Dry Pond)

Kind: SLOPE/W

Analysis Type: Spencer

**Checked By: Chad Lukkarila** 

Color	Name	Slope Stability Material Model	Unit Weight (pcf)	Effective Cohesion (psf)	Effective Friction Angle (°)
	1. Silty Sand	Mohr-Coulomb	110	0	30
	2. Sand/Silty Sand	Mohr-Coulomb	110	0	30
	3. Sand	Mohr-Coulomb	120	0	34
	4. Silty Sand Fill	Mohr-Coulomb	120	0	32



Last Edited By: Rahman, Mohd

Date: 07/20/2021

**Effective Stress Analysis** 

**Section B-B'** 

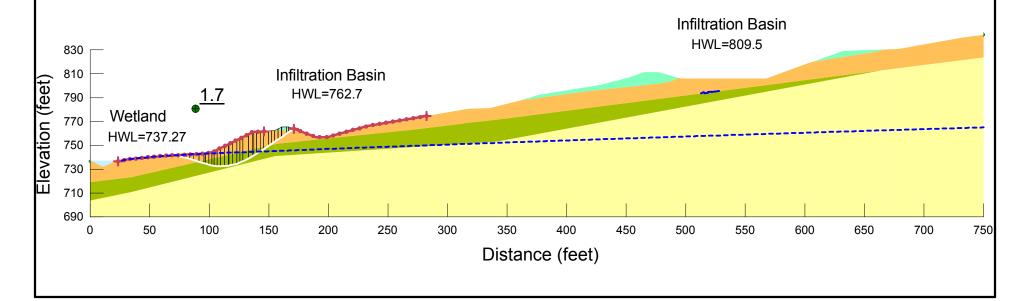
Name: 1B. Lower Basin Stability (HWL)

Kind: SLOPE/W

Analysis Type: Spencer

Checked By: Chad Lukkarila

Color	Name	Slope Stability Material Model	Unit Weight (pcf)	Effective Cohesion (psf)	Effective Friction Angle (°)
	1. Silty Sand	Mohr-Coulomb	110	0	30
	2. Sand/Silty Sand	Mohr-Coulomb	110	0	30
3. Sand		Mohr-Coulomb	120	0	34
	4. Silty Sand Fill	Mohr-Coulomb	120	0	32



Last Edited By: Rahman, Mohd

Date: 07/20/2021

**Effective Stress Analysis** 

**Section B-B'** 

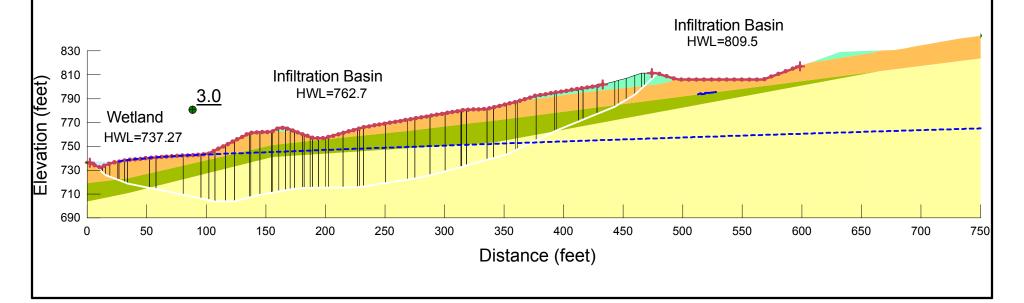
Name: 2B. Upper Basin Stability (HWL)

Kind: SLOPE/W

Analysis Type: Spencer

Checked By: Chad Lukkarila

Color	Name	Slope Stability Material Model	Unit Weight (pcf)	Effective Cohesion (psf)	Effective Friction Angle (°)
	1. Silty Sand	Mohr-Coulomb	110	0	30
	2. Sand/Silty Sand	Mohr-Coulomb	110	0	30
	3. Sand	Mohr-Coulomb	120	0	34
	4. Silty Sand Fill	Mohr-Coulomb	120	0	32



Last Edited By: Rahman, Mohd

Date: 07/20/2021

**Effective Stress Analysis** 

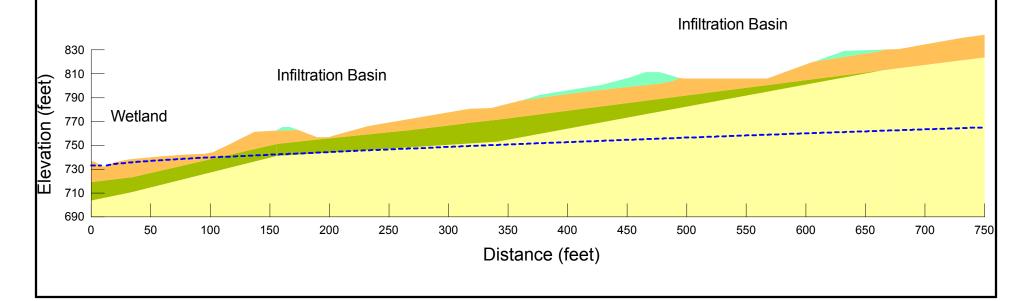
**Section B-B'** 

Name: A. Steady-State Seepage

Kind: SEEP/W

Analysis Type: Steady-State Checked By: Chad Lukkarila

Color	Name	Name Hydraulic Material Model Vol. WC. Function		K-Function	Ky'/Kx' Ratio	Rotation (°)
	1. Silty Sand	Saturated / Unsaturated	Silty Sand	Silty Sand 0.5		0
	2. Sand/Silty Sand	Saturated / Unsaturated	Sand	Sand	0.5	0
	3. Sand	Saturated / Unsaturated	Sand	Sand	0.5	0
	4. Silty Sand Fill	Saturated / Unsaturated	Silty Sand	Silty Sand	0.5	0



Last Edited By: Rahman, Mohd

Date: 07/20/2021

**Effective Stress Analysis** 

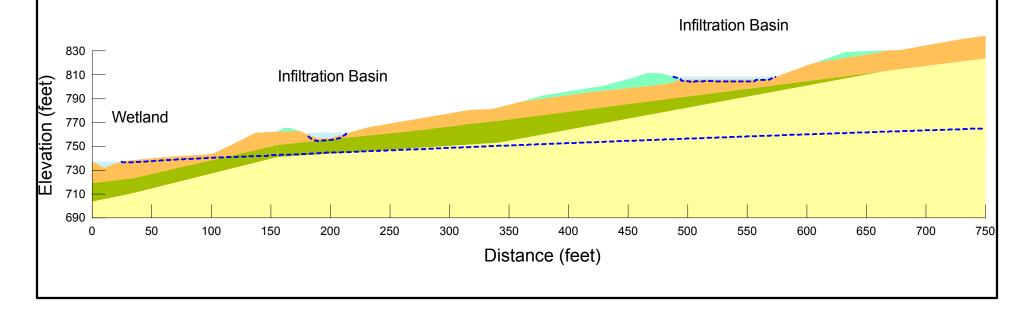
**Section B-B'** 

Name: B. Transient Seepage

Kind: SEEP/W

Analysis Type: Transient Checked By: Chad Lukkarila

Color	Name	ame Hydraulic Material Model Vol.		K-Function	Ky'/Kx' Ratio	Rotation (°)
	1. Silty Sand	Saturated / Unsaturated	Silty Sand	Silty Sand	0.5	0
	2. Sand/Silty Sand	Saturated / Unsaturated	Sand	Sand	0.5	0
	3. Sand	Saturated / Unsaturated	Sand	Sand	0.5	0
	4. Silty Sand Fill	Saturated / Unsaturated	Silty Sand	Silty Sand	0.5	0





#### Memorandum

To: Riley-Purgatory-Bluff Creek Watershed District Board of Managers

From: Jessica Olson and Scott Sobiech, Barr Engineering

Subject: Middle Riley Streambank Stabilization and Bearpath Golf Course Renovation Project -

Consider Award of Project

**Date:** July 30, 2021 **Project:** 23/27-0053.14 029

c: Terry Jeffery – RPBCWD Interim Administrator

#### **Requested Board Action**

It is requested that the RPBCWD Board of Managers:

- 1) Consider award of the project to Sunram Construction, Inc. at the bid price of \$439,582.
- 2) Authorize the President or interim administrator to sign the Notice of Award, execute the contracts, and sign the Notice to Proceed at the appropriate points in the contracting process.
- 3) Authorize the interim administrator to execute change orders within 10% of the contract amount.

The Middle Riley Creek stabilization and Bearpath Golf Course Renovation project is located on Riley Creek immediately upstream of Lake Riley, west of Dell Road and north of Riley Lake Road, entirely within Bearpath Golf Course in Eden Prairie, Minnesota. This project was identified in a March 2020 feasibility study for the area with the goal of the project to protect, restore, and enhance water resources while providing a natural stream corridor through the golf course that meets the aesthetic and use goals for Bearpath Golf and Country Club.

The proposed restoration measures include realigning the Middle Riley Creek channel and grading the channel bank and floodplain in portions of the upstream and downstream locations to improve connection to the floodplain and to prevent streambank erosion. In addition, rock riffles, cross vanes, and J-hook vanes will be placed in the channel at key locations to provide grade control and reduce the risk of future erosion. Total buffer area designated for the project is 690,800 square feet, which is 117,700 square feet more than required by strict interpretation of the RPBCWD rules. In addition to the buffer area, nearly 0.6 acres of mono-culture sod will be converted to native prairie vegetation adjacent to the #14 tee box area.

The RPBCWD Board of Managers ordered the Middle Riley Creek stabilization project at the April 2020 regular meeting for the detailed design, preparation of construction documents, and permitting for the recommended project from the feasibility study. The RPBCWD Board of Managers authorized bidding at their July 2021 meeting. Following the Board's authorization, the project was bid in July 2021. An advertisement for bid was circulated in local publications and on Quest Construction Data Network (CDN).

To: Riley-Purgatory-Bluff Creek Watershed District Board of Managers

From: Jessica Olson and Scott Sobiech, Barr Engineering

Subject: Middle Riley Streambank Stabilization and Bearpath Golf Course Renovation Project -Consider Award of

Project July 30, 2021

Page: 2

Date:

Bids were opened on July 28, 2021 at a virtual bid opening. Two bids were received and are listed below in Table 1.

Table 1. Summary of Bids Received for the Middle Riley Creek Stabilization Project

Bidder	Total Base Bid Entered on the Bid Form <sup>1</sup>
Sunram Construction, Inc.	\$439,582
MNL Inc.	\$563,387

<sup>&</sup>lt;sup>1</sup>Engineer's opinion of probable cost was \$344,000.

After verifying the bid pricing, Sunram Construction, Inc. was the lowest bidder. As required in the instruction to bidders, the Engineer notified Sunram to submit its bid security in hard-copy wet-signature form. As of the date of this memo, we continue to work with the lowest bidder to verify their qualifications.

The lowest bid is roughly 28% higher than the engineer's opinion of probable construction cost. While there is value in the project's water resource protection for Riley Creek, Lake Riley, and adjacent high value wetlands in the form of buffers, prairie restoration, pollutant reduction, and education opportunities, it appears to be coming at a premium cost. It is our opinion that the premium construction cost is due to the extremely condensed construction window, site restrictions (e.g., vehicle access and parking), and extensive contract coordination required to sequence the work. It is requested that the RPBCWD Board of Managers:

- Consider award of the project to Sunram Construction, Inc. at the bid price of \$439,582.
- If a project award is made, we recommend authorizing the:
  - President or interim administrator to sign the Notice of Award, execute the contracts, and sign the Notice to Proceed at the appropriate points in the contracting process.
  - o Interim Administrator to execute change orders within 10% of the contract amount.

If the Board of Managers decide to award the project the following would be completed:

- An Authorized Representative signs the Notice of Award to be sent to the successful bidder
- Successful bidder provides the following information:
  - o Fully-executed Notice of Award
  - o Three fully-executed counterparts of the Form of Agreement
  - o Performance and Payment Bond
  - Certificate of Insurance and all other insurance documentation identified in the Contract Documents

To: Riley-Purgatory-Bluff Creek Watershed District Board of Managers

From: Jessica Olson and Scott Sobiech, Barr Engineering

Subject: Middle Riley Streambank Stabilization and Bearpath Golf Course Renovation Project -Consider Award of

Project July 30, 2021

Page: 3

Date:

- Barr Engineering will coordinate with the successful bidder regarding the construction schedule
- Notice to Proceed is issued in late-August
- Construction begins within 10 days of Notice to Proceed with stream stabilization work being completed by November 15, 2021 and substantial completion by May 15, 2022, and final completion by May 15, 2025.

# COOPERATIVE AGREEMENT Between Bearpath Golf and Country Club and Riley-Purgatory-Bluff Creek Watershed District

Middle Riley Creek Stabilization Project

# **DRAFT July 1, 2021**

This cooperative agreement is made by and between Bearpath Golf and Country Club, a Minnesota limited partnership (Bearpath) and Riley-Purgatory-Bluff Creek Watershed District, a watershed district created pursuant to Minnesota Statutes chapters 103B and 103D (RPBCWD); to achieve shared water-resource protection and improvement goals through design, construction and maintenance of a stabilization project along Middle Riley Creek on the campus of Bearpath Golf and Country Club (the Bearpath Property), which is owned in fee by Bearpath Golf and Country Club. While this agreement is primarily established for the project described below, it is the intent of both parties to continue a partnership beyond the term of this agreement and work cooperatively in the future to meet the shared goals of the RPBCWD and the Bearpath Property.

#### Recitals

**WHEREAS** RPBCWD has an approved water resources management plan pursuant to Minnesota Statutes section 103B.231 (the Plan) that has as a primary goal the improvement of water quality in Riley Creek and in the Riley Creek watershed generally;

**WHEREAS** the Plan identifies creek restoration and stabilization at Riley Creek as a Proposed Project in the Riley Creek Watershed (Plan, Section 8, Table 8-2);

**WHEREAS** Bearpath believes that through cooperative work with RPBCWD Bearpath can assist in improving water quality in Riley Creek and the Riley Creek Watershed as well as pursue its goal to improve the quality of the golf course;

**WHEREAS** Riley Creek is listed on the Minnesota Pollution Control Agency's list of impaired waters for turbidity, aquatic macroinvertebrate bioassessments, fishes bioassessments, and *E. coli*, and the Minnesota River, into which Riley Creek flows, is impaired for nutrients/eutrophication and turbidity;

**WHEREAS** RPBCWD and Bearpath recognized a mutual opportunity to address streambank erosion, impairments, and golf course impacts by partnering in a project to restore a section of Middle Riley Creek (R3);

**WHEREAS** at the direction of the RPBCWD board of managers and in collaboration with Bearpath, the RPBCWD engineer studied the feasibility of providing a biologically diverse stream reach that significantly reduces streambank erosion and sediment and phosphorus loading to Riley Creek and downstream waterbodies; improves water quality, and improves natural stream habitat for aquatic organisms along 815 feet of Riley Creek Reach R3 (the Project); the engineer estimated that the Project would result in 0.2 acres of in-channel habitat improvements and 0.5 acres of riparian habitat improvements; reduce TSS by 16,640 lbs/yr and reduce TP by 8.3 lbs/yr; restore 815 feet of reach R3; and generally would help protect Riley Creek from erosion by moving the stream away from the banks;

WHEREAS the Project will increase public awareness of erosion issues and water quality of Riley Creek due to the accessible location of the project for Bearpath members; stabilize the slope failure area on the Hole 16 green and the bank erosion that is exposing golf course infrastructure next to the Hole #13 tee box; provide a natural stream corridor and additional and improved habitat by increasing stream length; provide greater stream depth variability and other in-stream enhancements that will potentially allow more opportunities for macroinvertebrates and fish to use this reach of Riley Creek; and improve long-term stability of the reach of Riley Creek that passes through the Bearpath Property;

**WHEREAS** on April 1, 2020, the RPBCWD board of managers conducted a duly-noticed public hearing on and ordered the Project in accordance with Minnesota Statutes section 103B.251;

WHEREAS Bearpath has committed to contribute \$43,500 in cash and other in kind contributions to for a total equivalent value not to exceed \$82,500 except as provided in paragraph 3.C; RPBCWD will cover the remaining costs of the Project, the total estimated cost of which is \$510,000 through its ad valorem property tax levy to implement its watershed management plan pursuant to Minnesota Statutes Section 103B.21, 77% of which is paid by RPBCWD property taxpayers in Hennepin County and 23% is paid by RPBCWD property taxpayers in Carver County;

**WHEREAS** the Project will be constructed entirely on the Bearpath Property in the area depicted and labeled "Construction Limits" in Exhibit B, attached to and incorporated into this agreement;

WHEREAS Bearpath will own and maintain the Project when it is completed;

**WHEREAS** Bearpath and RPBCWD acknowledge that their ability to achieve Project objectives depends on each party satisfactorily and promptly performing individual obligations and working cooperatively with the other party to this agreement; and

**WHEREAS** Minnesota Statutes §103D.335, subdivisions 7 and 21 authorize RPBCWD to enter this cooperative agreement with Bearpath.

### Agreement

NOW, THEREFORE Bearpath and RPBCWD enter into this agreement to document their understanding as to the scope of the Project, affirm their commitments as to the responsibilities of and tasks to be undertaken by each party, grant and assign the necessary land-use rights, and facilitate communication and cooperation to successfully complete the Project.

#### 1 Organization and Relationship of the Parties

- A. The RPBCWD administrator and Bearpath's Executive Golfer, Kevin Cashman, will serve as project leads and the principal contacts for their respective organizations for the Project, charged to conduct the day-to-day activities necessary to ensure that the Project is completed in accordance with the terms of this agreement.
- B. The project leads will coordinate and communicate informally and formally to timely address any issues of concern to ensure the successful completion of the Project.

- C. Bearpath and RPBCWD enter this agreement with the joint purposes of improving water quality and stabilizing and reducing erosion in Riley Creek while at the same time allowing Bearpath to pursue its goal of maintaining and improving the quality of the Bearpath golf course; maintaining its designation as a Jack Nicklaus Signature golf course; and maintaining its status as a top quality golf course by incorporating the following characteristics into any design: challenge, aesthetics, conditioning, distinctiveness, character, shot options, and layout variety. Only contractual remedies are available for the failure of a party to fulfill the terms of this agreement.
- D. Notwithstanding the foregoing or any other provision of this agreement, Bearpath's and RPBCWD's obligations and rights under paragraphs 2E, 3B, 5C, 6A and 6C of the agreement will survive the termination of the agreement.
- E. This agreement creates no right in and waives no immunity, defense or liability limitation with respect to any non-party.

# 2 Project Design, Construction and Maintenance

- A. The Project is further defined for purposes of this cooperative agreement as the work specified in the designs that RPBCWD generated with its engineer, and plans and specifications attached to and incorporated into this agreement as Exhibit C. The design provides that Bearpath may coordinate its design and relocation of Hole #13 tee boxes and #12 green area of the golf course designated as Phase I on the plans in Exhibit C. RPBCWD work in the Project is designated as Phase II on the plans in Exhibit C.
- B. The Project will include, after completion of construction, assessment of the effectiveness of the Project by the parties and development by the RPBCWD engineer of specific written schedules, procedures and protocols for routine and major operation and maintenance of the Project. This agreement also provides terms and conditions for post-construction operation and maintenance of the Project.
- C. **Construction contracting**. RPBCWD will solicit bids in accordance with applicable state and federal law, and will contract with the bidder it determines is the lowest-cost responsible and responsive bidder. The contract for construction will:
  - i. Require the contractor to indemnify, defend and hold harmless Bearpath, its officers, employees and agents, from any and all actions, costs, damages and liabilities of any nature arising from the contractor's negligent or otherwise wrongful act or omission, or breach of a specific contractual duty, or a subcontractor's negligent or otherwise

- wrongful act or omission, or breach of a specific contractual duty owed by the contractor to RPBCWD;
- ii. Require that the contractor for the Project name Bearpath as an additional insured for general liability with primary and noncontributory coverage for general liability and provide a certificate showing same prior to construction;
- iii. Extend the contractor's warranties under the agreement to Bearpath;
- iv. Require the contractor to determine and obtain all permits and other regulatory approvals applicable to the Project on behalf of RPBCWD and Bearpath.

#### D. Construction.

- i. RPBCWD, or the RPBCWD engineer on RPBCWD's behalf, will provide construction oversight for and oversee implementation of the Project. RPBCWD may adjust the plans and specifications for the work during implementation, as long as the revised plans do not require RPBCWD to exceed the scope of the rights granted under this agreement, and such changes are made in coordination with Bearpath to ensure compatibility of the Project with Bearpath's continued use and operation of the Bearpath Property for its customary and intended purposes. Project construction is planned to commence on or about September 1, 2021, with site restoration and planting to take place in spring 2022 before the golf season commences.
- ii. RPBCWD will coordinate construction activities with Bearpath's construction to relocate Hole #13 tee boxes and modifying Hole #12 tee, fairway and green areas.
- iii. RPBCWD will timely engage and consult Bearpath on material changes to the Project plans and specifications.
- iv. Until substantial completion of construction of the Project for the purposes intended, if RPBCWD, in its judgment, should decide that the Project is infeasible, RPBCWD, at its option, may declare the agreement rescinded and annulled. If RPBCWD so declares, all obligations herein, performed or not, will be voided, except that RPBCWD will return the Bearpath Property materially to its prior condition or to a condition agreed to by Bearpath.
- v. RPBCWD will notify Bearpath within five business days of receipt of a certification of substantial completion from the contractor contracted to construct the Project.
- vi. Within 90 days of certification of substantial completion or termination of this agreement, RPBCWD will ensure that the Project site is substantially restored to a condition consistent with the use of the Property for its intended purposes as approved by Bearpath, and consistent with the ordinary time required to re-establish vegetation.

#### E. **Maintenance**.

- i. After completion of the three-year vegetation establishment period for the Project, Bearpath will provide, at its sole expense ongoing routine maintenance of the Project. RPBCWD will provide, at its sole expense, ongoing technical assistance and support for maintenance of the Project, and conduct specialized maintenance and repairs.
- ii. The Maintenance Plan in Exhibit D delineates necessary routine maintenance of the Project, as well as roles and responsibilities supplemental to and consistent with the

terms of this agreement for implementation of maintenance work for the Streambank Stabilization Easement Areas and Buffer Maintenance Areas shown on Exhibit B.

iii. RPBCWD may conduct monitoring of the performance of the Project.

### 3 Costs

- A. Except for reimbursement as provided in paragraph 3C herein, each party will be responsible for the costs of performance of its obligations and exercise of its rights under this agreement.
- B. As provided in paragraph 2.F.i herein, Bearpath will be responsible for the costs of routine post-construction maintenance of the Project in conformance with the Maintenance Plan.
- C. On receipt of documentation of payment as may be reasonably requested, Bearpath will reimburse RPBCWD \$43,500 of documented costs of construction of the Project plus all costs associated with rebuilding the portion so the boulder wall beyond the 50 feet associated with the slope failure into Riley Creek at the unit price per lineal foot secured through the project bidding process times the length rebuilt. Because the RPBCWD and Bearpath Contractors will jointly access the site using the same route, Bearpath will reimburse RPBCWD 50 percent of the cost of restoring the access route jointly used by both contractors. Additionally, Bearpath will commit the following expenditures or inkind contributions:
  - i. \$950 in payment to Barr Engineering for conceptual design development, information from which was used in the Middle Riley Creek Stabilization Feasibility Report;
  - ii. \$6,550 in future payments planned, and under contract, from Bearpath to Barr Engineering, for consulting on final golf-related design development and golf feature construction related to the Project;
  - iii. All design and construction costs, estimated at \$24,700, related to relocation of Hole #13 tee boxes and modifying Hole #12 green area to accommodate the Project;
  - iv. In-kind long-term maintenance of the Project, in accordance with the Maintenance Plan, excluding material costs associated with implementing the Maintenance Plan, an estimated value of \$6,800 (40 hours of labor per year);
- D. The entirety of the Project work will be the subject of one single permit jointly prepared and submitted by Bearpath and RPBCWD, including Bearpath's in-kind work on Hole #13 tee boxes and modifying Hole #12 tee, fairway and green areas; Bearpath will be responsible for any other permits and access agreements for its work related to the Project;
- E. Except as specifically provided otherwise herein, each of the parties will bear the costs of fulfilling its responsibilities and obligations under this agreement and, in the event of

cancellation, the parties will bear all costs incurred prior to RPBCWD's issuance of notice to Bearpath in accordance with paragraph 2.E.iv herein.

# 4 Grant of Property-Use Rights

Bearpath holds fee simple on the parcel(s) legally described in Exhibit A to this Agreement and agrees to grant RPBCWD an easement over the areas identified in Exhibit B to this Agreement. This easement will provide for access and use of the burdened areas for purposes of construction and ongoing inspection and maintenance of the Project, and provide for conservation of the Project and related buffer areas. Buffer areas will be memorialized by installing monuments flush with the ground as approved by Bearpath so as not to interfere with play. Bearpath will facilitate communication with property owners in order for RPBCWD to acquire rights to access the site using roadways under ownership of the Bearpath HOA (PID: 1911622230035, 1911622230027, 1911622220019, 191162224006, and 19116221140016).

## 5 **RPBCWD's Further Rights and Obligations**

- A. RPBCWD will not be deemed to have acquired by entry into or performance under this agreement any form of interest or ownership in the Bearpath Property. RPBCWD will not by entry into or performance under this agreement be deemed to have exercised any form of control over the use, operation or management of any portion of the Bearpath Property or adjacent property so as to render RPBCWD a potentially responsible party for any contamination or exacerbation of any contamination conditions under state and/or federal law, except in the event that any contamination occurs due to actions taken by the RPBCWD.
- B. RPBCWD will provide (in both digital and paper copy format) as-built construction drawings of the Project to Bearpath within 90 days of certification of the Project as substantially complete for the intended purposes.
- C. RPBCWD contracted with the RPBCWD engineer for the development of the plans and specification for the Project, along with all necessary construction documentation, and the Maintenance Plan. Notwithstanding the foregoing, RPBCWD makes no warranty to Bearpath regarding the RPBCWD engineer's or another non-party's performance in design, construction or construction management for the Project.

# **6** Potential Future Collaboration

Bearpath has identified a potential future project for coordination with RPBCWD on the addition of a stone wall or similar structure near the #1 green area to facilitate in separating the buffer area from the playable course and preventing erosion; reworking of the #6 tee area and a bunker to facilitate better play and water treatment; and to rework the #8 tee area and green, both of which abut the buffer zone. Included in the work on #8 will be the addition of a stone wall or

similar structure to prevent erosion on the green and to create an obvious boundary between the golf course and the buffer zone.

## 7 General Terms

- A. **Publicity and endorsement**. RPBCWD and Bearpath will collaboratively develop, produce and disseminate public education and outreach materials and conduct at least one, and possibly annual, public educational and informational meetings about the Project. Each party, at its sole expense, may develop, produce and, after approval of the other party, distribute educational, outreach and publicity materials related to the Project. Any publicity regarding the Project must identify Bearpath and RPBCWD as sponsoring entities. For purposes of this provision, publicity includes notices, informational pamphlets, press releases, research, reports, signs and similar public notices prepared by or for Bearpath or RPBCWD individually or jointly with others, or any subcontractors, with respect to the Project.
- B. **Data management**. All designs, written materials, technical data, research or any other work in progress will be shared among the parties to this agreement on request, except as prohibited by law. As soon as is practicable, the party preparing plans, specifications, contractual documents, materials for public communication or education will provide them to the other parties for recordkeeping and other necessary purposes.
- C. **Data Practices**. All data created, collected, received, maintained or disseminated for any purpose in the course of this agreement is governed by the Minnesota Government Data Practices Act, Minnesota Statutes chapter 13, and any state rules adopted to implement the act, as well as federal regulations on data privacy
- D. **Entire agreement**. This agreement, as it may be amended in writing, contains the complete and entire agreement between the parties relating to the subject matter hereof, and supersedes all prior negotiations, agreements, representations and understandings, if any, between the parties respecting such matters. The recitals stated at the outset are incorporated into and made a part of the agreement.
- E. **Force majeure**. RPBCWD will not be liable for failure to complete the Project if the failure results from an act of god (including fire, flood, earthquake, storm, other natural disaster or other weather conditions that make it infeasible or materially more costly to perform the specified work), embargo, labor dispute, strike, lockout or interruption or failure of public utility service. In asserting force majeure, RPBCWD must demonstrate that it took reasonable steps to minimize delay and damage caused by foreseeable events, that it substantially fulfilled all non-excused obligations, and that it timely notified Bearpath of the likelihood or actual occurrence of the force majeure event. Delay will be excused only for the duration of the force majeure.
- F. **Waivers**. The waiver by Bearpath of any breach or failure to comply with any provision of this agreement by the other parties will not be construed as nor will it constitute a continuing waiver of such provision or a waiver of any other breach of or failure to comply with any other provision of this agreement.

G. **Notices**. Any notice, demand or communication under this agreement by any party to the others will be deemed to be sufficiently given or delivered if it is dispatched by registered or certified mail, postage prepaid to:

BearpathRPBCWDJames SenskeTerry JefferyOwnerInterim Administrator18100 Bearpath Trail18681 Lake Drive EastEden Prairie, MN, 55347Chanhassen, MN 55317jsenske@cbmn.banktjeffery@rpbcwd.org(952) 841-9770952-807-6885

H. **Term; termination.** This agreement is effective on execution by each of the parties and will terminate three years from the date of execution of this agreement or on the written agreement of all three parties.

[SIGNATURE PAGE FOLLOWS.]

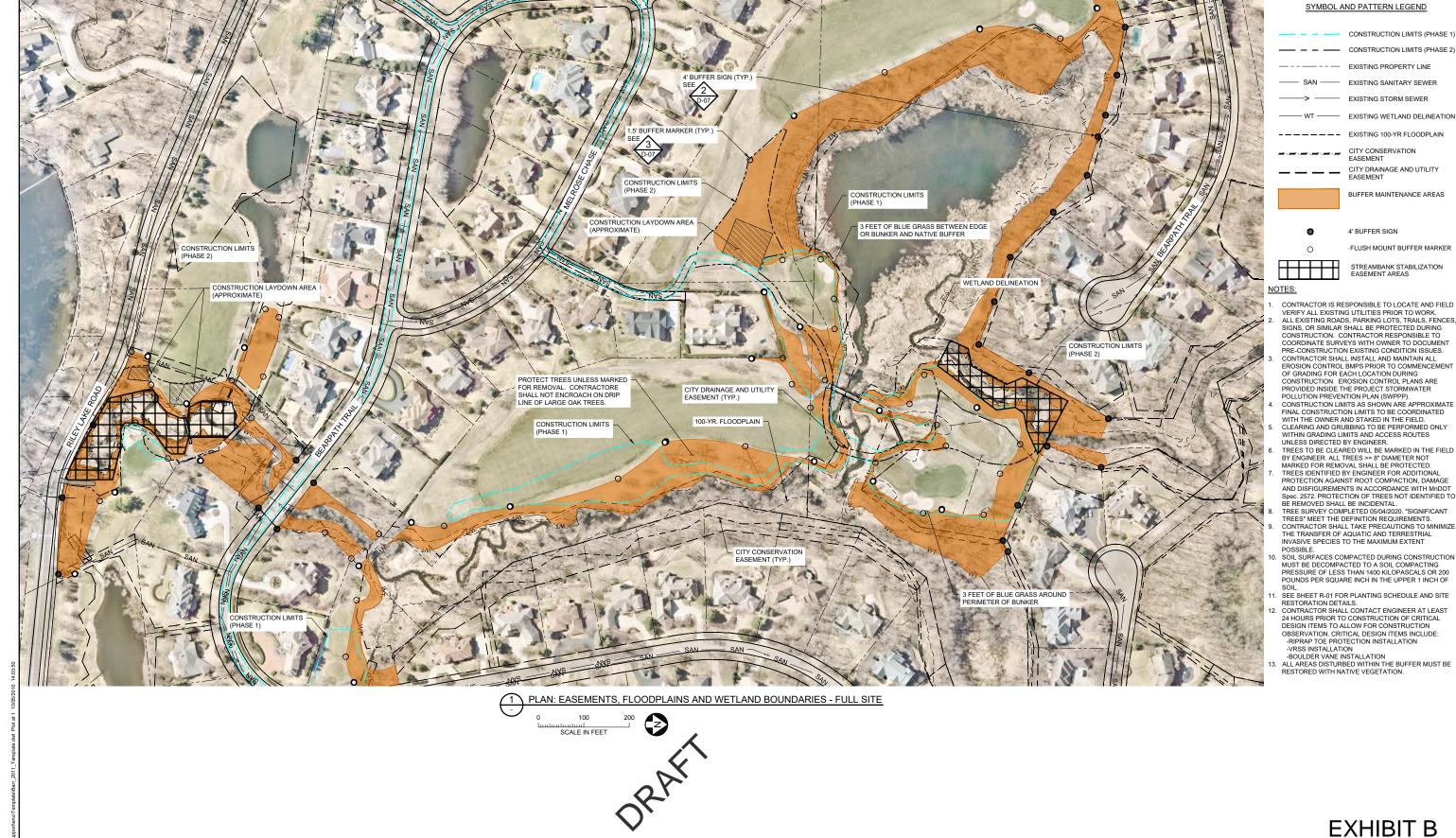
**IN WITNESS WHEREOF**, the parties have caused the agreement to be duly executed intending to be bounded thereby.

Bearpath	Riley-Purgatory-Bluff Creek Watershed District
By: James Senske, Owner	
	By: Dick Ward, President
Date:	
1	Date:
and	Approved as to form & execution:
By: [NAME],	RPBCWD counsel
Date:	

# **EXHIBIT A Legal Description of the Bearpath Property**

[This should come from Bearpath.]

# **EXHIBIT B Easement**



# EXHIBIT B Easements

AS SHOWN MIDDLE RILEY CREEK STABILIZATION (PHASE 2) 23/27-00534.14 BARR ENGINEERING CO. 05/25/2021 EDEN PRAIRIE, MN RILEY PURGATORY BLUFF CREEK WD 4300 MARKETPOINTE DRIVE EPF SAB2 CHANHASSEN, MN MINNEAPOLIS, MN 55435 RINTED NAME JESSICA OLSON EASEMENTS, FLOODPLAINS & WETLAND BOUNDARIES ISSUED FOR BID BARR RELEASED **FULL SITE** REVISION DESCRIPTION C-04 JCO ATE 05/25/2021 LICENSE # \_\_

# **EXHIBIT C Project Plans**

# PROJECT LOCATION HENNEPIN COUNTY

# CONTACTS:

ENGINEER CONTACT Duluth, MN 55802 218-259-7118

OWNER'S REPRESENTATIVE CONTACT:

MINNESOTA COUNTY MAP

Terry Jeffery nterim District Administrato Riley Purgatory Watershed District 18681 Lake Drive East Chanhassen, MN 55317 952-807-6885 effery@rpbcwd.org

PROPERTY OWNER CONTACT:

rpath Golf & Country Clul Attn: Kevin Cashmar 18100 Bearpath Trail Eden Prairie, MN 5534 952-975-0123

#### GENERAL NOTES:

- CONTOUR DATA SHOWN IN THIS PLAN SET IS BASED ON 2015 LIDAR TOPOGRAPHY AND SURVEYS PERFORMED BY RPBCWD STAFF ON MAY 4 AND 18, 2020 AND SUPPLEMENTED BY SURVEY DATA FROM A SURVEY PERFORMED BY BARR ENGINEERING ON
- IMAGERY; COPYRIGHT PICTOMETRY INTERNATIONAL CORP AND HENNEPIN COUNTY, MINNESOTA, 2017.
- HORIZONTAL DATUM AND COORDINATE SYSTEM: HENNIPEN COUNTY COORDINATES, NAD83, US SURVEY FEET.
- VERTICAL DATUM: NAVD88.
- PHASE 1 AND PHASE 2 CONTRACTORS SHALL COORDINATE SITE ACCESS AND WORK TIMING.
  ALL ACCESS POINTS FROM LAKE RILEY ROAD MUST BE SECURE
  - AT ALL TIMES. IF ACCESS IS UNLOCKED, RESPONSIBLE CONTRACTOR MUST ENSURE ONLY AUTHORIZED EQUIPMENT AND PERSONNEL ACCESS SITE

CONTROL POINTS										
POINT#	POINT # NORTHING EASTING ELEVATION DESCRIPTION									
1	117922.4829'	465761.5527'	875.23'	VRS SPIKE 1						
2	117850.1325'	465717.6763'	880.15'	VRS SPIKE 2						
3	119806.1150'	465879.4807'	874.71'	VRS SPIKE 3						
4	119491.9292'	465886.5323'	871.54'	VRS SPIKE 4						

ISSUED FOR BID

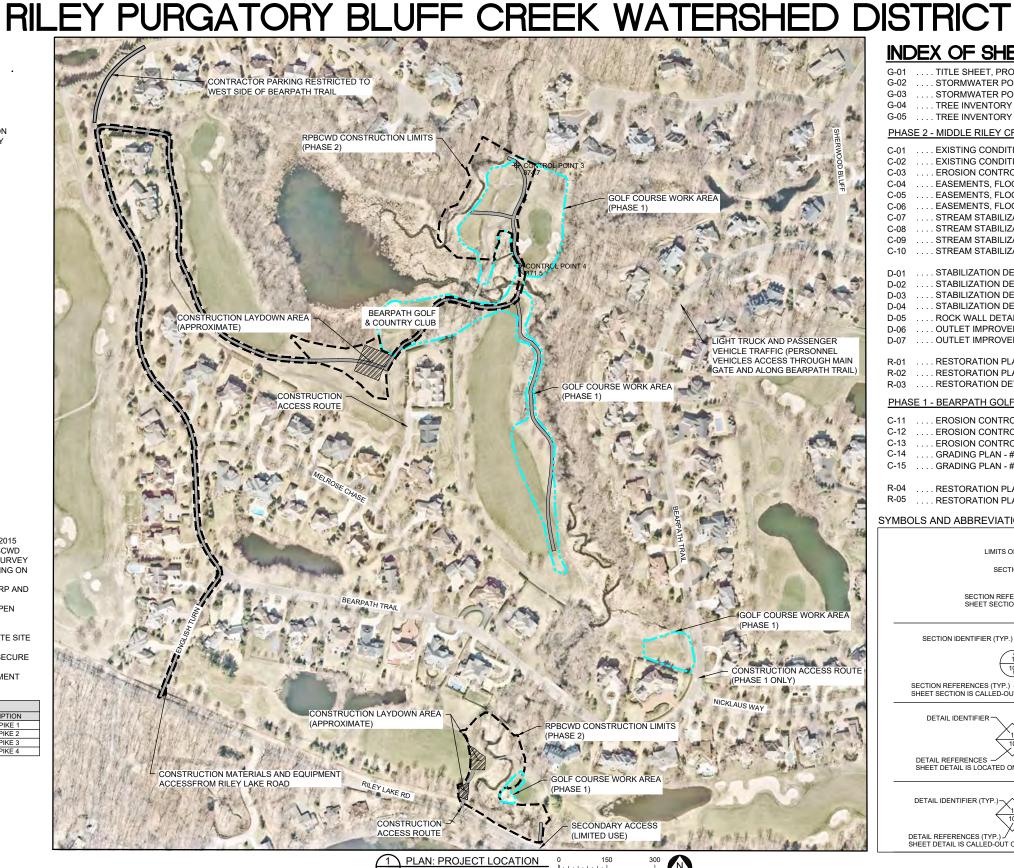
REVISION DESCRIPTION

INTED NAME JESSICA OLSON

ATE 06/25/2021 LICENSE #



GOPHER STATE ONE CALL CALL BEFORE YOU DIG.



G-02 . STORMWATER POLLUTION PREVENTION PLAN (SWPPP) G-03STORMWATER POLLUTION PREVENTION PLAN (SWPPP) G-04 TREE INVENTORY AND TREE REMOVALS - SOUTH G-05 TREE INVENTORY AND TREE REMOVALS - NORTH

. TITLE SHEET, PROJECT LOCATION, AND SHEET INDEX

#### PHASE 2 - MIDDLE RILEY CREEK STABILIZATION

. EXISTING CONDITIONS, REMOVALS, AND EROSION CONTROL PLAN - SOUTH C-02 EXISTING CONDITIONS, REMOVALS, AND EROSION CONTROL PLAN - NORTH

C-03 EROSION CONTROL DETAILS

EASEMENTS, FLOODPLAINS, AND WETLAND BOUNDARIES - FULL SITE C-04 EASEMENTS, FLOODPLAINS, AND WETLAND BOUNDARIES - SOUTH C-05

EASEMENTS, FLOODPLAINS, AND WETLAND BOUNDARIES - NORTH C-06

STREAM STABILIZATION SOUTH - PLAN C-07

C-08 STREAM STABILIZATION SOUTH - PROFILE AND SECTIONS

C-09 . STREAM STABILIZATION NORTH - PLAN

. STREAM STABILIZATION NORTH - PROFILE AND SECTIONS

. STABILIZATION DETAILS D-01 STABILIZATION DETAILS

D-02 . STABILIZATION DETAILS D-03

D-04 . STABILIZATION DETAILS

D-05 . ROCK WALL DETAILS

. OUTLET IMPROVEMENT DETAILS D-06 . OUTLET IMPROVEMENT DETAILS D-07

RESTORATION PLAN - SOUTH R\_01

. RESTORATION PLAN - NORTH R-02

R-03 . RESTORATION DETAILS

#### PHASE 1 - BEARPATH GOLF COURSE RENOVATION

. EROSION CONTROL PLAN - #16 GREEN, #12 TEE BOX, #12 FAIRWAY

. EROSION CONTROL PLAN - #13 GREEN, #12 GREEN, #13 TEE BOX

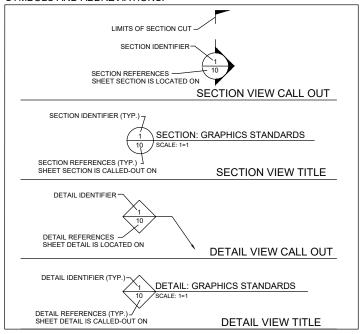
. EROSION CONTROL DETAILS

. GRADING PLAN - #16 GREEN, #12 TEE BOX, #12 FAIRWAY

.... GRADING PLAN - #13 GREEN, #12 GREEN, #13 TEE BOX

. RESTORATION PLAN - #16 GREEN, #12 TEE BOX, #12 FAIRWAY . RESTORATION PLAN - #13 GREEN, #12 GREEN, #13 TEE BOX

#### SYMBOLS AND ABBREVIATIONS:



RELEASED

BARR ENGINEERING CO.

4300 MARKETPOINTE DRIVE

SCALE IN FEET AS SHOWN

06/25/2021 RILEY PURGATORY BLUFF CREEK WD EPF SAB2 CHANHASSEN, MN

MIDDLE RILEY CREEK STABILIZATION & BEARPATH GOLF COURSE RENOVATION

TITLE SHEET, PROJECT LOCATION, AND SHEET INDEX

ISSUED FOR BID 23/27-0053.14

#### 1.0 GENERAL CONSTRUCTION ACTIVITY INFORMATION:

THIS STORMWATER POLLUTION PREVENTION PLAN (SWPPP) HAS BEEN PREPARED IN COMPLIANCE WITH THE MINNESOTA GENERAL STORMWATER PERMIT FOR CONSTRUCTION ACTIVITY NO. MNR100001 (GENERAL PERMIT), AS REQUIRED BY THE MINNESOTA POLLUTION CONTROL AGENCY (MPCA) UNDER THE NATIONAL POLLUTANT DISCHARGE ELIMINATION SYSTEM/STATE DISPOSAL SYSTEM (NPDES/SDS)

THE PROJECT IS LOCATED IN THE CITY OF EDEN PRAIRIE, HENNEPIN COUNTY, MINNESOTA. PROPOSED CONSTRUCTION ACTIVITIES WILL TAKE PLACE WITHIN SECTION 19 TOWNSHIP 116 NORTH RANGE 22 WEST. THE APPROXIMATE CENTROID OF THE PROJECT HAS A LATITUDE OF 44.8404389 AND A LONGITUDE OF -93.5107298.

THIS PROJECT INVOLVES THE REPAIR OF EROSION ON THE EXISTING BANKS OF RILEY CREEK TO REDUCE THE TRANSPORT OF EXCESS SEDIMENT DOWNSTREAM TO LAKE RILEY. CONSTRUCTION WILL CONSIST OF CLEARING AND GRUBBING, CONSTRUCTION OF ACCESS AND STAGING AREAS, FARTHWORK REPAIRING FRODED BANKS, CONSTRUCTING ROCK RIFFLES, J-HOOKS, REGRADING THE CHANNEL CONSTRUCTION OF A STORM SEWER EXTENSION, PLACEMENT OF RIPRAP, INSTALLATION OF ROCK VANES, CONSTRUCTION OF VEGETATED REINFORCEMENT SOIL SLOPES (VRSS) AND TOE WOOD, AND RESTORATION THROUGH SEEDING AND EROSION CONTROL BLANKET, THE PROJECT IS NOT A PART OF A LARGER COMMON PLAN OF DEVELOPMENT. THE PROJECT AS PROPOSED HAS A TOTAL DISTURBANCE AREA OF 7.55 ACRES, EROSION PREVENTION AND SEDIMENT CONTROL MEASURES ARE REQUIRED TO MINIMIZE SEDIMENT FROM BEING TRANSPORTED INTO THE LAKE RILEY, REFER TO PROJECT DRAWINGS FOR FURTHER DETAILS. (CSW PERMIT PART III.A.1)

#### 1.1 PROJECT SIZE AND CUMULATIVE IMPERVIOUS SURFACE:

- THE ANTICIPATED AREA OF DISTURBANCE IS APPROXIMATELY 7.55 ACRES (STAGE 1 = 4.33 ACRES, STAGE 2 = 3.22 ACRES). THE TOTAL AREA OF PRE-CONSTRUCTION IMPERVIOUS AREA IS APPROXIMATELY 0.13 ACRES.
- THE TOTAL AREA OF POST-CONSTRUCTION IMPERVIOUS AREA IS APPROXIMATELY 0.05 ACRES
- THE TOTAL NEW IMPERVIOUS AREA IS APPROXIMATELY -0.08 ACRES

ANTICIPATED END DATE: JUNE 2022

1.3 CONTACT INFORMATION:
OWNER: RILEY PURGATORY BLUFF CREEK WATERSHED DISTRICT

MAILING ADDRESS: 18681 LAKE DRIVE EAST, CHANNHASSEN, MN. 55317 CONTACT PERSON: TERRY JEFFERY

TITLE: INTERIM DISTRICT ADMINISTRATOR PHONE NUMBER: 952-807-6885 EMAIL ADDRESS: tjeffery@RPBCWD.ORG TITLE: DISTRICT ENGINEER

ALTERNATE CONTACT PERSON: SCOTT SOBIECH

EMAIL ADDRESS: ssobiech@BARR.COM

EMAIL ADDRESS: TBD

OPERATOR / GENERAL CONTRACTOR (WILL OVERSEE IMPLEMENTATION OF THE SWPPP): TBD

MAILING ADDRESS: TRD

CONTACT PERSON: TBD

PHONE NUMBER: TBD

PARTY RESPONSIBLE FOR LONG-TERM OPERATION AND MAINTENANCE OF THE PERMANENT STORMWATER MANAGEMENT SYSTEM: BEARPATH GOLF & COUNTRY CLUB

MAILING ADDRESS: 18100 BEARPATH TRAIL, EDEN PRAIRE, MN. 55347

CONTACT PERSON: KEVIN CASHMAN

PHONE NUMBER: 952-975-0123 EMAIL ADDRESS: kcashman@BEARPATHGOLF.COM

#### 2.0 RECEIVING WATERS:

WATERS WITHIN ONE MILE (NEAREST STRAIGHT LINE DISTANCE) THAT ARE LIKELY TO RECEIVE STORMWATER RUNOFF FROM THE PROJECT SITE (CSW PERMIT ITEM 5.10) INCLUDE:

			SPECIAL	IMPAIRED	PUBLIC WATER WITH WORK
NAME OF WATER BODY	TYPE (1)	WATER BODY ID (2)	WATER? (3)	WATER? (3)	IN WATER RESTRICTIONS?
LAKE RILEY	LAKE	27-0132P	NO	YES	NO
RII FY CRFFK	CREEK	07020012-855	NO	NO	YES

- TYPE EXAMPLES: DITCH, POND, WETLAND, CALCAREOUS FEN, LAKE, STREAM, RIVER
- WATER BODY IDENTIFICATION (ID) MIGHT NOT BE AVAILABLE FOR ALL WATER BODIES. USE THE SPECIAL AND IMPAIRED
- WATERS SEARCH TOOL AT: HTTPS://WWW.PCA.STATE.MN.US/WATER/STORMWATER-SPECIAL-AND-IMPAIRED-WATERS-SEARCH REFER TO CSW PERMIT SECTION 23. IMPAIRED WATER FOR THE FOLLOWING POLLUTANT(S) OR STRESSOR(S): PHOSPHORUS (NUTRIENT EUTROPHICATION BIOLOGICAL INDICATORS), TURBIDITY, TOTAL SUSPENDED SOLIDS (TSS), DISSOLVED OXYGEN, OR AQUATIC BIOTA (FISH BIOASSESSMENT, AQUATIC PLANT BIOASSESSMENT, AND AQUATIC MACROINVERTEBRATE BIOASSESSMENT)

2.1 SPECIAL AND IMPAIRED WATERS: THE MPCA'S SPECIAL AND IMPAIRED WATERS SEARCH TOOL WAS USED TO LOCATE SPECIAL AND IMPAIRED WATERS WITHIN ONE MILE (AERIAL RADIUS MEASUREMENT) OF THE PROJECT SITE. LAKE RILEY AND RILEY CREEK HAVE AN EPA-APPROVED IMPAIRMENT FOR NUTRIENTS, FISHES BIOSASSESMENTS, MERCURY IN FISH TISSUE, MACROINVERTIBATE BIOSASSESMENTS AND TURBIDITY. THESE IMPAIRMENTS ARE CONSIDERED CONSTRUCTION RELATED AND DO REQUIRE ADDITIONAL BEST MANAGEMENT PRACTICES (BMPS) OR PLAN REVIEW FOR COMPLIANCE WITH THE GENERAL PERMIT. (CSW PERMIT ITEM 2.7 AND SECTION 23)

ADDITIONAL BMPS OR OTHER SPECIFIC CONSTRUCTION RELATED IMPLEMENTATION ACTIVITIES IDENTIFIED IN AN APPROVED TOTAL MAXIMUM DAILY LOAD (TMDL) INCLUDE NEED TO UPDATE BASED ON TMDL - MIGHT INCLUDE THINGS LIKE IMMEDIATE STABILIZATION OF EXPOSED SOIL AREAS. (CSW PERMIT ITEM 5.19)

2.2 PUBLIC WATERS WITH WORK IN WATER RESTRICTIONS: RILEY CREEK IS IDENTIFIED BY THE DNR AS A PUBLIC WATER. WORK IS RESTRICTED FOR PUBLIC WATERS IN CHANHASSEN, MINNESOTA BETWEEN MARCH 15TH AND JUNE 15TH, DURING THE RESPECTIVE RESTRICTION PERIODS, ALL EXPOSED SOILS WITHIN 200 FEET OF THE WATER'S EDGE WILL HAVE EROSION PREVENTION STABILIZATION ACTIVITIES INITIATED IMMEDIATELY AFTER CONSTRUCTION ACTIVITY HAS CEASED (AND COMPLETED WITHIN 24 HOURS). (CSW PERMIT ITEM 5.11)

2.3 WETLAND IMPACTS: THIS PROJECT MAY RESULT IN ADVERSE IMPACTS TO WETLANDS, INCLUDING EXCAVATION, DEGRADATION OF WATER QUALITY, AND FILLING THEREFORE [DESCRIBE MITIGATION MEASURES] TO ADDRESS THE IMPACTS. PERMITS OR APPROVALS FROM AN OFFICIAL STATE WIDE WETLAND PROGRAM ISSUED SPECIFICALLY FOR THIS PROJECT ARE ATTACHED FOR REFERENCE. (CSW PERMIT ITEMS

2.4 ENVIRONMENTAL REVIEW AND OTHER REQUIRED REVIEWS; STORMWATER MITIGATION MEASURES ARE NOT REQUIRED AS A RESULT OF AN ENVIRONMENTAL REVIEW (E.G., EAW OR EIS), ENDANGERED OR THREATENED SPECIES REVIEW, ARCHEOLOGICAL SITE REVIEW, OR OTHER LOCAL, STATE, OR FEDERAL REVIEW CONDUCTED FOR THE PROJECT. (CSW PERMIT ITEMS 2.8, 2.9, AND 5.16)

2.5 KARST AREAS OR DRINKING WATER SUPPLY MANAGEMENT AREAS: THIS PROJECT DOES NOT INCLUDE ANY KARST OR DRINKING WATER SUPPLY MANAGEMENT AREAS. (CSW PERMIT ITEMS 16.19, 16.20, AND 18.10)

#### 3.0 PROJECT PLANS AND SPECIFICATIONS:

# REQUIRED FEATURE • PROJECT LOCATION AND CONSTRUCTION LIMITS EXISTING AND FINAL GRADES, INCLUDING DRAINAGE AREA BOUNDARIES, DIRECTIONS OF FLOW AND ALL DISCHARGE POINTS WHERE STORMWATER IS LEAVING THE SITE OR

ENTERING A SURFACE WATER SOIL TYPES AT THE SITE

- LOCATIONS OF IMPERVIOUS SURFACES LOCATIONS OF AREAS NOT BE BE DISTURBED (E.G., BUFFER ZONES, WETLANDS, ETC.) LOCATIONS OF AREAS OF STEEP SLOPES
- LOCATIONS OF AREAS WHERE CONSTRUCTION WILL BE PHASED TO MINIMIZE DURATION
- PORTIONS OF THE SITE THAT DRAIN TO A PUBLIC WATER WITH DNR WORK IN WATER RESTRICTIONS FOR FISH SPAWNING TIMEFRAMES
- LOCATIONS OF ALL TEMPORARY AND PERMANENT EROSION AND SEDIMENT CONTROL BMPS AS REQUIRED IN PERMIT SECTIONS 8 THROUGH 10 AND 14 THROUGH 19 BUFFER ZONES AS REQUIRED IN PERMIT ITEMS 9.17 AND 23.11
- LOCATIONS OF POTENTIAL POLLUTION-GENERATING ACTIVITIES IDENTIFIED IN PERMIT SECTION 12 STANDARD DETAILS FOR EROSION AND SEDIMENT CONTROL BMPS TO BE INSTALLED
- 4.0 BEST MANAGEMENT PRACTICES (BMPS):

- 4.1 EROSION PREVENTION PRACTICES:

  1. BEFORE LAND DISTURBING ACTIVITIES BEGIN, THE LIMITS OF THE AREAS TO BE DISTURBED DURING CONSTRUCTION WILL BE DELINEATED WITH FLAGS, STAKES, SIGNS, SILT FENCE, ETC.
- 2. TEMPORARY STABILIZATION OF SOILS AND SOIL STOCKPILES: (CSW PERMIT ITEMS 8.4, 8.5, AND 23.9)
- AREAS OF EXPOSED SOIL WILL BE STABILIZED WITH EROSION CONTROL BLANKET OR EQUIVALENT MEASURES. IF PRESENT, SOIL STOCKPILES WILL BE STABILIZED WITH FAST GROWING COVER CORP, MULCH SUCH AS STRAW MULCH OR EQUIVALENT MEASURES
- TEMPORARY STOCKPILES WITHOUT SIGNIFICANT SILT, CLAY, OR ORGANIC COMPONENTS (E.G., CLEAN AGGREGATE STOCKPILES, DEMOLITION CONCRETE STOCKPILES, SAND STOCKPILES) AND THE CONSTRUCTED BASE COMPONENTS OF ROADS, PARKING LOTS, AND SIMILAR SURFACES ARE EXEMPT FROM THESE STABILIZATION REQUIREMENTS.
- 2. STABILIZATION OF DITCH AND SWALE WETTED PERIMETERS: (CSW PERMIT ITEMS 8.6 THROUGH 8.8)
  - a. IF SOILS WITHIN EXISTING STORMWATER DITCHES OR SWALES ARE DISTURBED, THEY WILL BE STABILIZED WITH [CHANNEL EROSION CONTROL BLANKET, RIPRAP, TURF REINFORCEMENT MAT] OR EQUIVALENT MEASURES. MULCH, HYDROMULCH, TACKIFIER, POLYACRYLAMIDE, OR SIMILAR EROSION PREVENTION PRACTICES WILL NOT
  - BE USED TO STABILIZE ANY PART OF AN EXISTING STORMWATER DITCH OR SWALE WITH A CONTINUOUS SLOPE OF GREATER THAN 2 PERCENT.
  - THE LAST 200 LINEAL FEET OF LENGTH OF THE NORMAL WETTED PERIMETER OF ANY TEMPORARY OR PERMANENT DITCH OR SWALE THAT DRAINS WATER FROM ANY PORTION OF THE CONSTRUCTION SITE, OR DIVERTS WATER AROUND THE SITE, WITHIN 200 LINEAL FEET FROM THE PROPERTY EDGE, OR FROM THE POINT OF DISCHARGE INTO ANY SURFACE WATER WILL BE STABILIZED WITHIN 24 HOURS AFTER CONNECTING TO A SURFACE WATER OR PROPERTY EDGE.
  - d. STABILIZATION OF THE REMAINING PORTIONS OF ANY TEMPORARY OR PERMANENT DITCHES OR SWALES WILL BE COMPLETED WITHIN 14 CALENDAR DAYS AFTER CONNECTING TO A SURFACE WATER OR PROPERTY EDGE AND CONSTRUCTION IN THAT PORTION OF THE DITCH HAS TEMPORARILY OR PERMANENTLY CEASED.
- ENERGY DISSIPATION AT PIPE OUTLETS: ENERGY DISSIPATION AT PIPE OUTLETS WILL BE PROVIDED WITH ONE OR MORE OF THE FOLLOW METHODS: RIP RAP, SPLASH PADS, GABIONS, OR EQUIVALENT MEASURES. (CSW PERMIT ITEM
- EROSION PREVENTION IMPLEMENTATION TIMELINES: (CSW PERMIT ITEMS 5.4, 8.4 THROUGH 8.6, AND 23.9)
   STABILIZATION OF EXPOSED SOIL AREAS (INCLUDING STOCKPILES) WILL BE INITIATED IMMEDIATELY TO LIMIT
  - SOIL EROSION WHENEVER ANY CONSTRUCTION ACTIVITY HAS PERMANENTLY OR TEMPORARILY CEASED ON ANY PORTION OF THE SITE AND WILL NOT RESUME FOR A PERIOD EXCEEDING 14 CALENDAR DAYS. IF THE EXPOSED SOIL AREAS DRAIN TO A DISCHARGE POINT THAT IS WITHIN ONE MILE (AERIAL RADIUS
  - MEASUREMENT) OF A SPECIAL OR IMPAIRED WATER (SEE SECTION 2.0), STABILIZATION OF EXPOSED SOIL AREAS (INCLUDING STOCKPILES) WILL BE INITIATED IMMEDIATELY TO LIMIT SOIL EROSION WHENEVER ANY CONSTRUCTION ACTIVITY HAS PERMANENTLY OR TEMPORARILY CEASED ON ANY PORTION OF THE SITE AND WILL NOT RESUME FOR A PERIOD EXCEEDING 7 CALENDAR DAYS.
    THE FOLLOWING ACTIVITIES CAN BE TAKEN TO INITIATE STABILIZATION: PREPPING THE SOIL FOR VEGETATIVE
  - OR NON-VEGETATIVE STABILIZATION, APPLYING MULCH OR OTHER NON-VEGETATIVE PRODUCT TO THE EXPOSED SOIL AREA, OR SEEDING OR PLANTING THE EXPOSED AREA.
- ADDITIONAL EROSION PREVENTION MEASURES: THE FOLLOWING ADDITIONAL EROSION PREVENTION METHODS WILL BE IMPLEMENTED AT THE SITE DURING CONSTRUCTION: (CSW PERMIT ITEMS 8.2, 8.3, AND 8.10)
- CONSTRUCTION PHASING WILL BE UTILIZED TO MINIMIZE THE AREA OF SOIL EXPOSED AT ANY ONE TIME
- SOIL DISTURBANCE WILL BE MINIMIZED WHEREVER POSSIBLE TO AID IN EROSION PREVENTION. EXISTING VEGETATION WILL BE PRESERVED WHEREVER POSSIBLE TO LIMIT EXPOSED SOIL AND THUS WILL
- SERVE AS NATURAL VEGETATIVE BUFFERS. EXPOSED SOIL ON STEEP SLOPES (≤3H:1V) WILL BE STABILIZED USING EROSION CONTROL BLANKETS AND
- SEEDING
- HORIZONTAL SLOPE GRADING WILL BE UTILIZED TO MINIMIZE EROSION POTENTIAL
- TERRACING WILL BE USED TO MINIMIZED EROSION POTENTIAL

SHEET NUMBER

C-07,C-09,C-14,C-15

C-01, C-02, C-14, C-15

C-07, C-09, C-14, C-15

C-01, C-02, C-11, C-12

C-04, C-05, C-06

C-04, C-05, C-06

NA

C-01, C-02

C-07, C-09

C-03, C-13

- 4.2 SEDIMENT CONTROL PRACTICES:

  1. DOWNGRADIENT PERIMETER CONTROLS: (CSW PERMIT ITEMS 9.2 THROUGH 9.6)
  - a. SEDIMENT CONTROL PRACTICES WILL BE ESTABLISHED ON ALL DOWNGRADIENT PERIMETERS AND LOCATED UPGRADIENT OF ANY BUFFER ZONES. PERIMETER SEDIMENT CONTROLS WILL INCLUDE: [SILT FENCE, SEDIMENT CONTROL LOGS / BIOROLLS (FILLED WITH COMPOST, WOOD CHIPS, ROCK, ETC.), VEGETATIVE BUFFERS (RETAIN EXISTING VEGETATION WHERE POSSIBLE) OR EQUIVALENT MEASURES.
  - PERIMETER SEDIMENT CONTROL PRACTICES MUST BE INSTALLED BEFORE ANY UPGRADIENT LAND-DISTURBING ACTIVITIES BEGIN AND REMAIN IN PLACE UNTIL PERMANENT COVER HAS BEEN ESTABLISHED.
  - IF SEDIMENT CONTROL PRACTICES HAVE BEEN ADJUSTED OR REMOVED TO ACCOMMODATE SHORT-TERM ACTIVITIES (SUCH AS CLEARING, GRUBBING, OR PASSAGE OF VEHICLES), THE CONTROLS MUST BE RE-INSTALLED IMMEDIATELY AFTER THE SHORT-TERM ACTIVITY HAS BEEN COMPLETED. SEDIMENT CONTROL PRACTICES MUST BE RE-INSTALLED BEFORE THE NEXT PRECIPITATION EVENT, EVEN IF THE SHORT-TERM
  - d. IF THE DOWNGRADIENT SEDIMENT CONTROLS ARE OVERLOADED (BASED ON FREQUENT FAILURE OR EXCESSIVE MAINTENANCE REQUIREMENT), INSTALL ADDITIONAL UPGRADIENT SEDIMENT CONTROL PRACTICES OR REDUNDANT BMPS TO ELIMINATE THE OVERLOADING AND AMEND THE SWPPP TO IDENTIFY THESE ADDITIONAL PRACTICES.
- SOIL STOCKPILE PERIMETER CONTROLS: TEMPORARY SOIL STOCKPILES WILL BE SURROUNDED BY: SEDIMENT CONTROL LOGS / BIOROLLS (FILLED WITH COMPOST, WOOD CHIPS, ROCK, ETC.) OR EQUIVALENT MEASURES, AND SHALL NOT BE PLACED IN ANY NATURAL BUFFERS OR SURFACE WATERS. (CSW PERMIT ITEMS 9.9 AND 9.10)

  3. STORM DRAIN INLET PROTECTION: (CSW PERMIT ITEMS 9.7 AND 9.8)
  - a. INLET PROTECTION BMPS WILL BE INSTALLED AROUND ALL STORM DRAIN INLETS DOWNGRADIENT OF CONSTRUCTION ACTIVITIES.
  - STORM DRAIN INLETS WILL BE PROTECTED UNTIL ALL SOURCES WITH POTENTIAL FOR DISCHARGING TO THE INLET HAVE BEEN STABILIZED.
  - INLET PROTECTION BMPS WILL BE: [SEDIMENT CONTROL LOG, FILTER SACK, ROCK WITH FILTER FABRIC, FILTER FENCE BOXLOR EQUIVALENT MEASURES.
- 4. VEHICLE TRACKING BMPS: (CSW PERMIT ITEMS 9.11 AND 9.12)
- a. VEHICLE TRACKING BMPS WILL BE INSTALLED TO MINIMIZE THE TRACKING OUT OF SEDIMENT FROM THE CONSTRUCTION AREA AND WILL INCLUDE: ROCK PADS OR AN EQUIVALENT SYSTEM
- IF SUCH VEHICLE TRACKING BMPS ARE NOT ADEQUATE TO PREVENT SEDIMENT FROM BEING TRACKED ONTO THE PAVED ROAD, STREET SWEEPING WILL ALSO BE EMPLOYED. SEDIMENT WILL BE REMOVED BY SWEEPING WITHIN 24 HOURS.
- PROTECTION OF INFILTRATION AREAS: IF NECESSARY, ADDITIONAL SEDIMENT CONTROLS (E.G., DIVERSION BERMS) WILL BE INSTALLED TO KEEP RUNOFF AWAY FROM PLANNED INFILTRATION AREAS WHEN EXCAVATED PRIOR TO ESTABLISHING PERMANENT COVER WITHIN THE CONTRIBUTING DRAINAGE AREA. (CSW PERMIT ITEMS 16.4 AND 16.5)
- MINIMIZATION OF SOIL COMPACTION AND PRESERVATION OF TOPSOIL: SOIL COMPACTION WILL BE MINIMIZED AND TOPSOIL WILL BE PRESERVED WHERE POSSIBLE. (CSW PERMIT ITEMS 5.24, 9.14, AND 9.15)
- PRIORITIZATION OF ONSITE INFILTRATION AND SEDIMENT REMOVAL: (CSW PERMIT ITEM 9.16)
   PRIOR TO OFFSITE DISCHARGE, INFILTRATION AND SEDIMENT REMOVAL WILL BE IMPLEMENTED ONSITE WHERE
  - DISCHARGES FROM BMPS WILL BE DIRECTED TO VEGETATED AREAS OF THE SITE (INCLUDING ANY NATURAL
- BUFFERS) IN ORDER TO INCREASE SEDIMENT REMOVAL AND MAXIMIZE STORMWATER INFILTRATION. IF EROSION IS NOTED TO OCCUR AS THE RESULT OF SUCH A DISCHARGE, VELOCITY DISSIPATION BMPS WILL BE CONSIDERED AND INSTALLED AS NECESSARY TO PREVENT EROSION.

  8. BUFFER ZONE OR REDUNDANT SEDIMENT CONTROLS TO PROTECT SURFACE WATERS: (CSW PERMIT ITEM 9.17)
- a. A 50-FOOT NATURAL BUFFER WILL BE PRESERVED IN CONSTRUCTION AREAS DISCHARGING TO A NON-SPECIAL/NON-IMPAIRED SURFACE WATER OR WETLAND, IF A NON-SPECIAL/NON-IMPAIRED SURFACE WATER OR WETLAND IS LOCATED WITHIN 50 FEET OF THE PROJECT'S EARTH DISTURBANCES AND STORMWATER FLOWS TO THE SURFACE WATER, OR WHEN A BUFFER IS INFEASIBLE, REDUNDANT SEDIMENT
- CONTROLS WILL BE PROVIDED. A 100-FOOT NATURAL BUFFER WILL BE PRESERVED IN CONSTRUCTION AREAS DISCHARGING TO A SPECIAL OR IMPAIRED SURFACE WATER. IF A SPECIAL OR IMPAIRED SURFACE WATER IS LOCATED WITHIN 100 FEET OF THE PROJECT'S EARTH DISTURBANCES AND STORMWATER FLOWS TO THE SURFACE WATER, OR WHEN A BUFFER IS INFEASIBLE, REDUNDANT SEDIMENT CONTROLS WILL BE PROVIDED.
- REDUNDANT PERIMETER CONTROLS WILL BE INSTALLED AT LEAST 5 FEET APART UNLESS LIMITED BY LACK OF AVAILABLE SPACE.
- SEDIMENTATION TREATMENT CHEMICALS: NOT APPLICABLE; USE OF SEDIMENTATION TREATMENT CHEMICALS (E.G., POLYMERS, FLOCCULANTS, ETC.) IS NOT ANTICIPATED AS PART OF THE PROJECT. (CSW PERMIT ITEMS 5.22 AND 9.18)
- 10. TEMPORARY SEDIMENT BASIN(S): THE PROJECT WILL NOT INCLUDE 10 OR MORE ACRES OF DISTURBED SOIL DRAINING TO A COMMON LOCATION OR 5 OR MORE ACRES DRAINING TO A COMMONLOCATION WITHIN 1 MILE OR A SPECIAL OR IMPAIRED WATER THEREFORE TEMPORARY SEDIMENT BASINS ARE NOT REQUIRED. (CSW PERMIT ITEMS 5.6. 9.13. AND 23.10 AND SECTION 14)
- 4.3 DEWATERING AND BASIN DRAINING: NO DEWATERING OR BASIN DRAINING WILL OCCUR AS PART OF THIS PROJECT.
- 4.4 BMP DESIGN FACTORS: THE FOLLOWING BMP DESIGN FACTORS HAVE BEEN CONSIDERED IN DESIGNING THE TEMPORARY EROSION PREVENTION AND SEDIMENT CONTROL BMPS:
- EXPECTED AMOUNT, FREQUENCY, INTENSITY, AND DURATION OF PRECIPITATION:
- NATURE OF STORMWATER RUNOFF AND RUN-ON AT THE SITE, INCLUDING FACTORS SUCH AS EXPECTED FLOW FROM IMPERVIOUS SURFACES, SLOPES, AND SITE DRAINAGE FEATURES:
- STORMWATER VOLUME, VELOCITY, AND PEAK FLOW RATES TO MINIMIZE DISCHARGE OF POLLUTANTS IN STORMWATER AND TO MINIMIZE CHANNEL AND STREAMBANK EROSION AND SCOUR IN THE IMMEDIATE VICINITY OF DISCHARGE POINTS:
- 4. RANGE OF SOIL PARTICLE SIZES EXPECTED TO BE PRESENT:

 $4.5\,$  BMP QUANTITIES; ANTICIPATED EROSION PREVENTION AND SEDIMENT CONTROL BMP QUANTITIES NEEDED FOR THE LIFE OF THE PROJECT: ARE INCLUDED IN THE BID DOCUMENTS

(SEE PAGE 2 OF 2)

ISSUED FOR BID

PORT WAS PREPARED BY ME OR UNDER MY DIREC SUPERVISION AND THAT I AM A DULY LICENSED ROSESSIONAL ENGINEER LINDER THE LAWS OF TH STATE OF MINNESOTA RINTED NAME JESSICA OLSON ISSUED FOR BID REVISION DESCRIPTION ATE 06/25/2021 LICENSE #

A B C D 0 1 2 RELEASED

BARR ENGINEERING CO. 4300 MARKETPOINTE DRIVE MINNEAPOLIS, MN 55435

AS SHOWN 06/25/2021 EPF SAB2 BARR

RILEY PURGATORY BLUFF CREEK WD CHANHASSEN. MN

MIDDLE RILEY CREEK STABILIZATION & BEARPATH GOLF COURSE RENOVATION

23/27-0053.14

STORMWATER POLLUTION PREVENTION PLAN (SWPPP)

5.1 A PERMANENT STORMWATER TREATMENT SYSTEM IS NOT REQUIRED. (CSW PERMIT ITEMS 5.15, 15.4-15.9, AND

5.2 THIS IS NOT A LINEAR PROJECT WITH LACK OF RIGHT OR WAY. (CSW PERMIT ITEM 15.9)

5.3 THIS PROJECT DOES NOT DISCHARGE TO A TROUT STREAM (OR A TRIBUTARY TO A TROUT STREAM). (CSW PERMIT ITEM 23.12)

#### 6.0 INSPECTION AND MAINTENANCE ACTIVITIES:

6.1 PERSONS WITH REQUIRED TRAINING: TRAINED INDIVIDUALS INCLUDE THOSE PARTIES RESPONSIBLE FOR INSTALLING, SUPERVISING, REPAIRING, INSPECTING, AND MAINTAINING EROSION PREVENTION AND SEDIMENT CONTROL BMPS AT THE SITE. TRAINED INDIVIDUALS ARE ALSO RESPONSIBLE FOR IMPLEMENTATION OF THE SWPPP AND COMPLIANCE WITH THE GENERAL PERMIT UNTIL THE CONSTRUCTION ACTIVITIES ARE COMPLETE, PERMANENT COVER HAS BEEN ESTABLISHED, AND A NOTICE OF TERMINATION (NOT) HAS BEEN SUBMITTED. (CSW PERMIT ITEMS 5.20, 5.21, AND 11.9 AND SECTION 21)

THESE INDIVIDUALS WILL BE TRAINED IN ACCORDANCE WITH THE REQUIREMENTS OF THE GENERAL PERMIT INCLUDING THE REQUIREMENT THAT THE CONTENT AND EXTENT OF TRAINING WILL BE COMMENSURATE WITH THE INDIVIDUAL'S JOB DUTIES AND RESPONSIBILITIES.

BELOW IS A LIST OF PEOPLE RESPONSIBLE FOR THIS PROJECT WHO ARE KNOWLEDGEABLE AND EXPERIENCED IN THE APPLICATION OF EROSION PREVENTION AND SEDIMENT CONTROL BMPS

TRAINED INDIVIDUAL ERIC FITZGERALD	RESPONSIBILITY PREPARATION OF THE SWPPP	TRAINING ENTITY* UNIVERSITY OF MINNESOTA	TRAINING DATE MARCH 2021
TBD	OVERSIGHT OF SWPPP IMPLEMENTA- TION, REVISION, AND AMMENDMENT	TBD	TBD
TBD	PERFORMANCE OF SWPPP INSPECTIONS	TBD	TBD
TBD	PERFORMANCE OR SUPERVISION OF INSTALLATION, MAINTENANCE, AND REPAIR OF BMPS	TBD	TBD

<sup>\*</sup>TRAINING DOCUMENTATION AVAILABLE UPON REQUEST

6.2 FREQUENCY OF INSPECTIONS: A TRAINED PERSON WILL ROUTINELY INSPECT THE ENTIRE CONSTRUCTION SITE.

- AT LEAST ONCE EVERY 7 DAYS DURING ACTIVE CONSTRUCTION
- WITHIN 24 HOURS AFTER A RAINFALL EVENT GREATER THAN 0.5 INCHES IN 24 HOURS

INSPECTION FREQUENCY MAY BE ADJUSTED UNDER THE FOLLOWING CIRCUMSTANCES:

- WHERE PARTS OF THE CONSTRUCTION AREAS HAVE PERMANENT COVER, BUT WORK REMAINS ON OTHER PARTS OF THE SITE. INSPECTIONS OF THE AREAS WITH PERMANENT COVER MAY BE REDUCED TO ONCE PER MONTH.
- WHERE CONSTRUCTION AREAS HAVE PERMANENT COVER AND NO CONSTRUCTION ACTIVITY IS OCCURRING ON THE SITE, INSPECTIONS CAN BE REDUCED TO ONCE PER MONTH AND, AFTER 12 MONTHS, MAY BE SUSPENDED COMPLETELY UNTIL CONSTRUCTION ACTIVITY RESUMES.
- WHERE CONSTRUCTION ACTIVITY HAS BEEN SUSPENDED DUE TO FROZEN GROUND CONDITIONS. THE INSPECTIONS MAY BE SUSPENDED. THE REQUIRED INSPECTIONS AND MAINTENANCE SCHEDULE MUST BEGIN WITHIN 24 HOURS AFTER RUNOFF OCCURS AT THE SITE OR UPON RESUMING CONSTRUCTION, WHICHEVER

6.3 INSPECTION REQUIREMENTS: EACH CONSTRUCTION STORMWATER SITE INSPECTION WILL INCLUDE INSPECTION OF THE FOLLOWING AREAS: (CSW PERMIT ITEMS 11.3 THROUGH 11.8)

- ALL EROSION PREVENTION AND SEDIMENT CONTROL BMPS AND POLLUTION PREVENTION MANAGEMENT
- SURFACE WATERS FOR EVIDENCE OF EROSION AND SEDIMENT DEPOSITION
- CONSTRUCTION SITE VEHICLE EXIT LOCATIONS FOR EVIDENCE OF OFFSITE SEDIMENT TRACKING
- STREETS AND OTHER AREAS ADJACENT TO THE PROJECT FOR EVIDENCE OF OFF SITE ACCUMULATIONS OF

4 MAINTENANCE REQUIREMENTS: MAINTENANCE OF THE FOLLOWING AREAS AND BMPS WILL BE PERFORMED AS FOLLOWS: (CSW PERMIT ITEMS 11.3 THROUGH 11.8)

- NONEUNCTIONAL BMPS WILL BE REPAIRED, REPLACED, OR SUPPLEMENTED WITH FUNCTIONAL BMPS BY THE END OF THE NEXT BUSINESS DAY AFTER DISCOVERY OR AS SOON AS FIELD CONDITIONS ALLOW ACCESS.
- PERIMETER CONTROL DEVICES WILL BE REPAIRED, REPLACED, OR SUPPLEMENTED WHEN THEY BECOME NONFUNCTIONAL OR THE SEDIMENT REACHES 1/2 OF THE HEIGHT OF THE DEVICE.
- TEMPORARY AND PERMANENT SEDIMENTATION BASINS WILL BE DRAINED AND THE SEDIMENT REMOVED WHEN THE DEPTH OF SEDIMENT COLLECTED IN THE BASIN REACHES 1/2 THE STORAGE VOLUME.
- DELTAS AND SEDIMENT DEPOSITED IN SURFACE WATERS WILL BE REMOVED, AND THE AREAS WHERE SEDIMENT REMOVAL RESULTS IN EXPOSED SOIL WILL BE RE-STABILIZED. THE REMOVAL AND STABILIZATION WILL BE COMPLETED WITHIN 7 CALENDAR DAYS OF DISCOVERY UNLESS PRECLUDED BY LEGAL, REGULATORY, OR PHYSICAL ACCESS CONSTRAINTS. IF PRECLUDED DUE TO ACCESS CONSTRAINTS, REASONABLE EFFORTS TO OBTAIN ACCESS WILL BE USED, REMOVAL AND STABILIZATION WILL TAKE PLACE WITHIN 7 CALENDAR DAYS OF **OBTAINING ACCESS**
- TRACKED SEDIMENT ON PAVED SURFACES WILL BE REMOVED WITHIN 1 CALENDAR DAY OF DISCOVERY. AREAS UNDERGOING STABILIZATION WILL BE RESTABILIZED AS NECESSARY TO ACHIEVE REQUIRED COVER.

- 6.5 RECORDICEPING REQUIREMENTS: (CSW PERMIT ITEMS 11.11 AND 24.5 AND SECTIONS 6 AND 20)

  1. ALL INSPECTIONS AND MAINTENANCE ACTIVITIES WILL BE RECORDED IN WRITING WITHIN 24 HOURS OF BEING
- CONDUCTED AND THESE RECORDS WILL BE RETAINED WITH THE SWPPP. RECORDS OF EACH INSPECTION AND MAINTENANCE ACTIVITY WILL INCLUDE THE DATE AND TIME; NAME OF INSPECTOR(S); FINDINGS OF INSPECTIONS; CORRECTIVE ACTIONS (INCLUDING DATES, TIMES, AND PARTY COMPLETING MAINTENANCE ACTIVITIES); AND DATE OF ALL RAINFALL EVENTS GREATER THAN 0.5 INCHES IN 24 HOURS AND THE AMOUNT OF RAINFALL FOR **FACH EVENT**
- a. IF ANY DISCHARGE IS OBSERVED DURING THE INSPECTION, THE LOCATION AND APPEARANCE OF THE DISCHARGE (I.E., COLOR, ODOR, SETTLED OR SUSPENDED SOLIDS, OIL SHEEN, AND OTHER OBVIOUS INDICATORS OF POLLUTANTS) WILL BE DOCUMENTED AND A PHOTOGRAPH WILL BE TAKEN.
- 2. THE SWPPP WILL BE AMENDED TO INCLUDE ADDITIONAL OR MODIFIED BMPS TO CORRECT PROBLEMS OR ADDRESS SITUATIONS WHENEVER THERE IS A CHANGE IN DESIGN, CONSTRUCTION, OPERATION, MAINTENANCE, WEATHER. OR SEASONAL CONDITIONS THAT HAS A SIGNIFICANT EFFECT ON THE DISCHARGE OF POLLUTANTS TO SURFACE WATERS OR GROUNDWATER.
  - a. THE SWPPP WILL BE AMENDED WHEN INSPECTIONS OR INVESTIGATIONS BY THE SITE OWNER, OPERATOR. OR CONTRACTORS OR BY USEPA/MPCA OFFICIALS INDICATE THAT THE SWPPP IS NOT EFFECTIVE IN ELIMINATING OR MINIMIZING THE DISCHARGE OF POLLUTANTS TO SURFACE WATERS OR GROUNDWATER; THE DISCHARGES ARE CAUSING WATER QUALITY STANDARD EXCEEDANCES; OR THE SWPPP IS NOT CONSISTENT WITH A USEPA APPROVED TMDL.
  - ANY AMENDMENTS TO THE SWPPP PROPOSED AS A RESULT OF THE INSPECTION WILL BE DOCUMENTED AS REQUIRED WITHIN 7 CALENDAR DAYS.
  - AMENDMENTS WILL BE COMPLETED BY AN APPROPRIATELY TRAINED INDIVIDUAL. CHANGES INVOLVING THE USE OF A LESS STRINGENT BMP WILL INCLUDE A JUSTIFICATION DESCRIBING HOW THE REPLACEMENT BMP IS EFFECTIVE FOR THE SITE CHARACTERISTICS.
- RECORDS RETENTION: THE SWPPP, INCLUDING ALL CHANGES TO IT, AND INSPECTION AND MAINTENANCE RECORDS WILL BE KEPT AT THE SITE DURING CONSTRUCTION BY THE PERMITTEE WHO HAS OPERATIONAL CONTROL OF THE SITE. THE SWPPP CAN BE KEPT IN EITHER A FIELD OFFICE OR IN AN ON SITE VEHICLE DURING NORMAL WORKING HOURS
- RECORD AVAILABILITY: THE PERMITTEES WILL MAKE THE SWPPP, INCLUDING INSPECTION REPORTS MAINTENANCE RECORDS, AND TRAINING RECORDS, AVAILABLE TO FEDERAL, STATE, AND LOCAL OFFICIALS WITHIN THREE DAYS UPON REQUEST FOR THE DURATION OF THE PERMIT COVERAGE AND FOR THREE YEARS FOLLOWING THE NOTICE OF TERMINATION.

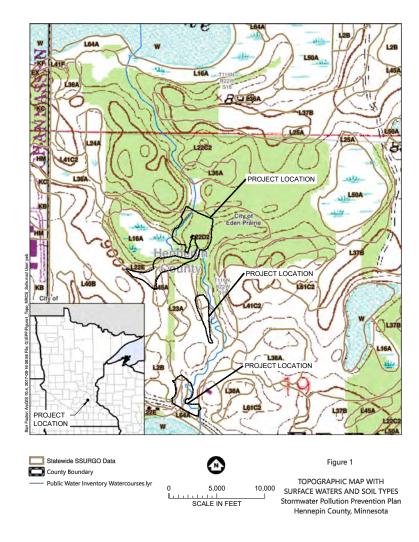
#### 7.0 POLLUTION PREVENTION MEASURES:

- ANY CONSTRUCTION PRODUCTS AND LANDSCAPE MATERIALS THAT HAVE THE POTENTIAL TO LEACH POLLUTANTS WILL BE STORED UNDER COVER (E.G., PLASTIC SHEETING OR TEMPORARY ROOFS) TO PREVENT DISCHARGE OF POLLUTANTS THROUGH MINIMIZATION OF CONTACT WITH STORMWATER. STORAGE OF SUCH MATERIALS WITHIN THE PROJECT AREA WILL BE MINIMIZED TO THE EXTENT POSSIBLE (CSW PERMIT ITEM 12.2)
- PESTICIDES, FERTILIZERS, AND TREATMENT CHEMICALS WILL BE STORED UNDER COVER (E.G., PLASTIC SHEETING, TEMPORARY ROOFS, WITHIN A BUILDING, OR IN WEATHER-PROOF CONTAINERS) TO PREVENT DISCHARGE OF POLLUTANTS THROUGH MINIMIZATION OF CONTACT WITH STORMWATER. STORAGE OF SUCH MATERIALS WITHIN THE PROJECT AREA WILL BE MINIMIZED TO THE EXTENT POSSIBLE. (CSW PERMIT ITEM 12.3)
- HAZARDOUS MATERIALS AND TOXIC WASTE (E.G., OIL, DIESEL FUEL, GASOLINE, HYDRAULIC FLUIDS, PAINT SOLVENTS, PETROLEUM-BASED PRODUCTS, WOOD PRESERVATIVES, ADDITIVES, CURING COMPOUNDS, AND ACIDS) WILL BE STORED AND DISPOSED OF IN COMPLIANCE WITH MINNESOTA RULES CHAPTER 7045, INCLUDING SECONDARY CONTAINMENT (AS APPLICABLE). HAZARDOUS MATERIALS WILL BE PROPERLY STORED IN SEALED CONTAINERS TO PREVENT SPILLS, LEAKS, OR OTHER DISCHARGES AND PREVENT PRECIPITATION FROM FALLING ONTO THE CONTAINERS OR STORED HAZARDOUS MATERIALS. (CSW PERMIT ITEMS 2.3 AND 12.4)
- SOLID WASTE WILL BE COLLECTED, STORED, AND DISPOSED OF PROPERLY IN COMPLIANCE WITH MINNESOTA RULES CHAPTER 7035. THIS INCLUDES STORAGE WITHIN COVERED TRASH CONTAINERS AND DAILY REMOVAL OF LITTER AND DEBRIS. STORAGE OF SOLID WASTE WITHIN THE PROJECT AREA WILL BE MINIMIZED TO THE EXTENT POSSIBLE. (CSW PERMIT ITEM 12.5)
- PORTABLE TOILETS WILL BE LOCATED AWAY FROM SURFACE WATERS AND POSITIONED AND SECURED TO THE GROUND SO THEY WILL NOT BE TIPPED OR KNOCKED OVER. SANITARY WASTE WILL BE DISPOSED OF IN ACCORDANCE WITH MINNESOTA RULES, CHAPTER 7041. PORTABLE TOILETS WILL BE PERIODICALLY EMPTIED AND THE WASTE HAULED OFF-SITE BY A LICENSED HAULER. (CSW PERMIT ITEM 12.6)
- VEHICLE FUELING WILL ONLY OCCUR IN DESIGNATED AREAS. SPILL KITS SIZED APPROPRIATELY FOR THE AMOUNT OF REFUELING TAKING PLACE WILL BE LOCATED. SPILL KITS WILL BE CLEARLY LABELED AND CONTAIN MATERIALS TO ASSIST IN SPILL CLEANUP INCLUDING ABSORBENT PADS BOOMS FOR CONTAINING SPILLS AND HEAVY-DUTY PROTECTIVE GLOVES. SPILLS WILL BE REPORTED TO THE MINNESOTA DUTY OFFICER AS REQUIRED BY MINNESOTA STATUTES, SECTION 115.061. (CSW PERMIT ITEMS 2.3 AND 12.7)
  - ANY FUEL TANKS BROUGHT ON-SITE WILL HAVE PROPERLY SIZED CONTAINMENT AND WILL NOT BE TOPPED OFF TO AVOID SPILLS FROM OVERFILLING, FUEL TANKS WILL MEET INDUSTRY STANDARDS (DESIGNED TO HOLD FUEL TYPE, PROPERLY MAINTAINED, NOT ILLEGALLY MODIFIED, NOT MISSING LEAK INDICATOR FLOATS FOR DOUBLE WALLED TANKS, SIGHT GAUGES NOT USED, ETC.) OR BE REMOVED FROM THE WORK
  - b. GUIDELINES FOR SPILL PREVENTION AND RESPONSE INCLUDE:
    - TAKE REASONABLE STEPS TO PREVENT THE DISCHARGE OF SPILLED OR LEAKED CHEMICALS, INCLUDING FUEL, FROM ANY AREA WHERE CHEMICALS OR FUEL WILL BE LOADED OR UNLOADED, INCLUDING THE USE OF DRIP PANS OR ABSORBENTS UNLESS INFEASIBLE:
    - PERFORM REGULAR PREVENTATIVE MAINTENANCE ON TANKS AND FUEL LINES:
    - INSPECT PUMPS, CYLINDERS, HOSES, VALVES, AND OTHER MECHANICAL EQUIPMENT ON-SITE FOR DAMAGE OR DETERIORATION
    - DO NOT WASH OR RINSE FUELING AREAS WITH WATER;
    - MAINTAIN ADEQUATE SUPPLIES TO CLEAN UP DISCHARGED MATERIALS AND PROVIDE AN APPROPRIATE DISPOSAL METHOD FOR RECOVERED SPILLED MATERIALS;
    - REPORT AND CLEAN UP SPILLS IMMEDIATELY AS REQUIRED BY MINNESOTA STATUTES, SECTION
    - 115.061, USING DRY CLEAN UP MEASURES WHERE POSSIBLE; AND MAINTAIN COPIES OF SAFETY DATA SHEETS (SDSS) FOR HAZARDOUS MATERIALS ON-SITE IN LOCATIONS READILY AVAILABLE TO EMERGENCY RESPONDERS.
- IF VEHICLE AND EQUIPMENT WASHING IS NECESSARY, A VEHICLE WASH STATION WILL BE LOCATED IN A DESIGNATED AREA. RUNOFF FROM THE WASHING AREA WILL BE CONTAINED IN A SEDIMENT BASIN AND WASTE FROM THE WASHING ACTIVITY WILL BE PROPERLY DISPOSED OF, ANY SOAPS, DETERGENTS, OR SOLVENTS WILL BE PROPERLY USED AND STORED. ANY DETERGENTS AND OTHER CLEANERS NOT PERMITTED FOR DISCHARGE WILL NOT BE USED. (CSW PERMIT ITEMS 2.3 AND 12.8)
- THE PROJECT WILL NOT RESULT IN CONCRETE OR OTHER WASHOUT ACTIVITIES. IF NECESSARY, A DESCRIPTION OF THE STORAGE AND DISPOSAL OF CONCRETE AND OTHER WASHOUT WASTES SO THAT WASTES DO NOT CONTACT THE GROUND WILL BE ADDED. (CSW PERMIT ITEMS 2.3 AND 12.9)

#### 8.0 PERMANENT COVER AND PERMIT TERMINATION CONDITIONS:

- 1. THE AREAS DISTURBED DURING CONSTRUCTION WILL BE STABILIZED WITH PERMANENT COVER UPON COMPLETION OF WORK. PERMANENT COVER MAY BE VEGETATIVE OR NON-VEGETATIVE, AS APPROPRIATE. ESTABLISHMENT OF PERMANENT COVER MAY INCLUDE THE FOLLOWING ACTIVITIES: SEEDING, MULCHING, EROSION CONTROL BLANKETS, (CSW PERMIT ITEM 5.17)
- 2. FOR A CONSTRUCTION-SITE TO ACHIEVE "PERMANENT COVER", THE FOLLOWING REQUIREMENTS MUST BE COMPLETED PRIOR TO TERMINATION OF PERMIT COVERAGE: (CSW PERMIT SECTIONS 4 AND 13)
  - ALL SOIL DISTURBING CONSTRUCTION ACTIVITIES HAVE BEEN COMPLETED AND PERMANÉNT COVER HAS BEEN INSTALLED OVER ALL AREAS. VEGETATIVE COVER CONSISTS OF A UNIFORM PERENNIAL VEGETATION WITH A DENSITY OF 70% OF ITS EXPECTED FINAL GROWTH. VEGETATION IS NOT REQUIRED WHERE THE FUNCTION OF A SPECIFIC AREA DICTATES NO VEGETATION (SUCH AS IMPERVIOUS SURFACES OR THE BASE OF A SAND FILTER).
  - ALL SEDIMENT HAS BEEN REMOVED FROM CONVEYANCE SYSTEMS, INCLUDING CULVERTS.
  - ALL TEMPORARY SYNTHETIC EROSION PREVENTION AND SEDIMENT CONTROL BMPS HAVE BEEN REMOVED. BMPS DESIGNED TO DECOMPOSE ON-SITE MAY BE LEFT IN PLACE.

WITHIN 30 DAYS AFTER THE TERMINATION CONDITIONS ARE COMPLETE, A NOTICE OF TERMINATION (NOT) FORM WILL BE SUBMITTED TO THE MPCA



ISSUED FOR BID

ISSUED FOR BID REVISION DESCRIPTION

EPARED BY ME OR UNDER MY DIRECT AND THAT I AM A DULY LICENSED ENGINEER LINDER THE LAWS OF THE RINTED NAME JESSICA OLSON RELEASED ATE 06/25/2021 LICENSE #

A B C D 0 1 2

BARR ENGINEERING CO. 4300 MARKETPOINTE DRIVE MINNEAPOLIS, MN 55435

AS SHOWN 06/25/2021 EPF SAB2 BARR

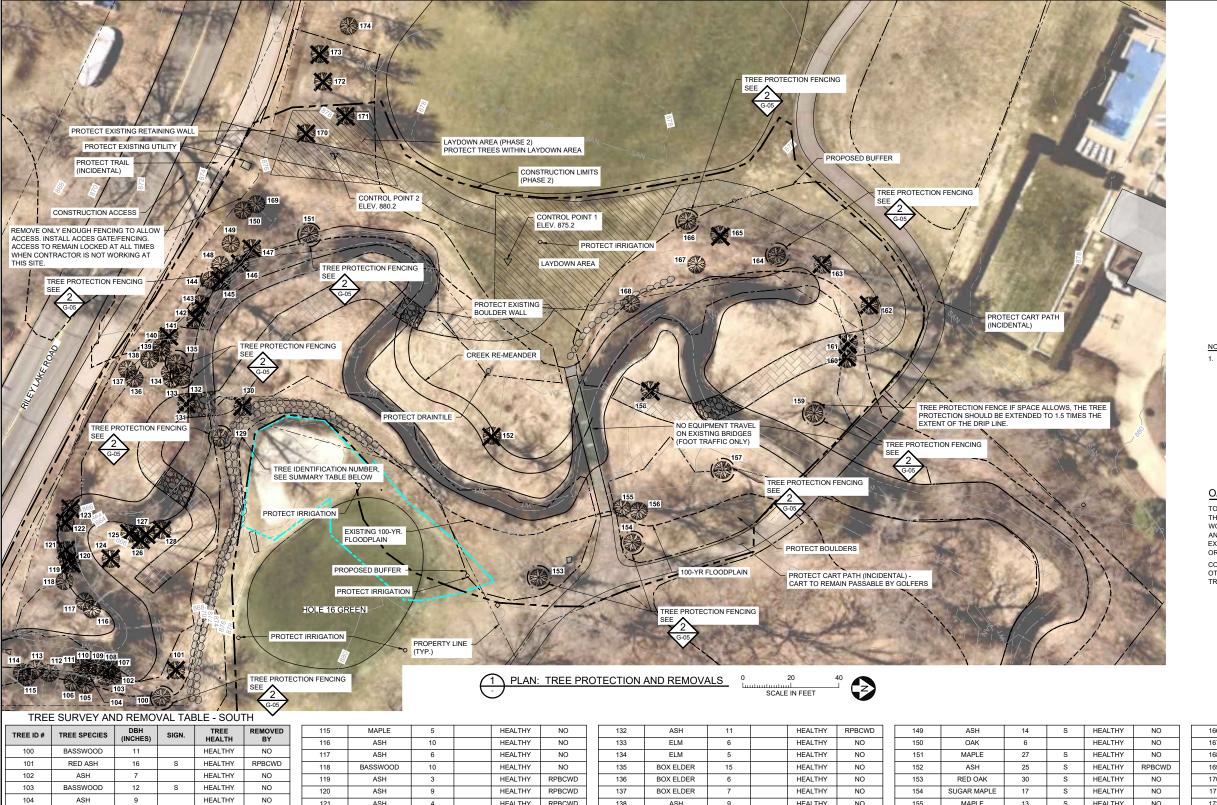
RILEY PURGATORY BLUFF CREEK WD CHANHASSEN, MN

MIDDLE RILEY CREEK STABILIZATION & BEARPATH GOLF COURSE RENOVATION

23/27-0053.14

STORMWATER POLLUTION PREVENTION PLAN (SWPPP)

G-03



## SYMBOL AND PATTERN LEGEND EXISTING 10' CONTOUR EXISTING 2' CONTOUR EXISTING STORM SEWER EXISTING SANITARY SEWER EXISTING WETLAND DELINEATION ---- EXISTING 100-YR FLOODPLAIN CONSTRUCTION LIMITS (PHASE 1) CONSTRUCTION LIMITS (PHASE 2) PROPOSED BUFFER \* EXISTING TREE TO REMAIN, PROTECT IN PLACE REMOVE EXISTING CONIFEROUS OR DECIDUOUS TREE TREE PROTECTION FENCE, SEE SHEET G-09 TREE IDENTIFICATION NUMBER, SEE TABLE FOR TREE SURVEY AND TREE REMOVAL SUMMARY

#### NOTES:

1. ASH TREES MUST BE REMOVED BETWEEN OCTOBER 1ST AND APRIL 30TH AND TAKEN TO AN APPROVED SITE FOR DISPOSAL. CONTRACTOR MUST PROVIDE ASSURANCE THAT ASH TREES DO NOT LEAVE QUARANTINED AREA.

#### OAK WILT

TO PROTECT AGAINST OAK WILT ALL PRUNING, ROOT CUTTING, OR DAMAGE TO THE OAK TREES SHALL BE AVOIDED BETWEEN APRIL 1ST AND JULY 31ST ANY WOUNDING OR ROOT CUTTING WILL REQUIRE THE SEALING OF ALL WOUNDS WITH AN APPROVED PAINT OR SHELLAC AND AN INSPECTION BY THE CITY FORESTER. EXPOSED, CUT, OR DAMAGED ROOTS MUST BE IMMEDIATELY COVERED WITH SOIL OR SEALED AND INSPECTED BY THE CITY FORESTER.

CONTRACTOR SHALL CONTACT THE CITY FORESTER, PRIOR TO DEMOLITION OR OTHER LAND DISTURBANCE ASSOCIATED WITH SITE CONSTRUCTION, TO VERIFY TREE PROTECTION MEASURES.

HEALTHY NO HEALTHY RPBCWD HEALTHY NO 122 UNKNOWN DEAD RPBCWD HEALTHY NO 123 BUCKTHORN DEAD RPBCWD DEAD RPBCWD 124 ASH 10 HEALTHY RPBCWD HEAI THY NO 125 ASH HEALTHY RPBCWD DEAD NO 126 ASH RPBCWD HEALTHY HEALTHY NO 127 ASH HEALTHY RPRCWD HEALTHY NO 128 12 UNHEALTHY RPBCWD NO HEALTHY 129 OAK HEALTHY NO HEALTHY NO 130 ASH 27 HEALTHY RPBCWD

ASH

138 HEALTHY NO 139 MAPLE 3 HEALTHY NO 140 ASH HEALTHY NO ASH HEALTHY RPBCWD 141 142 ASH HEALTHY RPBCWD 143 ASH HEALTHY RPBCWD 144 BASSWOOD 28 UNHEAL THY NO 145 HEALTHY RPBCWD MAPLE 146 ASH HEALTHY RPBCWD 147 OAK HEALTHY RPBCWD 148 ASH HEALTHY NO 9

HEALTHY NO 156 MAPLE 15 S UNHEALTHY NO 157 ASH S HEALTHY NO 158 ASH 13 S HEALTHY RPBCWD BOX ELDER HEALTHY NO 160 ELM HEALTHY 161 RED ASH HEALTHY RPRCWD ASH HEALTHY 162 22 SYCAMORE HEALTHY RPBCWD 164 CHERRY S HEALTHY S HEALTHY BEARPATH 165 RED ASH 14

166	MAPLE	13	S	UNHEALTHY	NO
167	BOX ELDER	16		HEALTHY	NO
168	BASSWOOD	15	S	HEALTHY	NO
169	ASH	9		HEALTHY	RPBCWD
170	ASH	10		HEALTHY	RPBCWD
171	ASH	12		HEALTHY	RPBCWD
172	ASH	8		HEALTHY	BEARPATH
173	ASH	14		HEALTHY	BEARPATH
174	CEDAR	8	S	HEALTHY	NO

NOTE: SIGNIFICANT TREES DENOTED BY 'S'

ISSUED FOR BID

CAD 2011V							I HEREBY CERTIFY THAT T REPORT WAS PREPARED SUPERVISION AND TH PROFESSIONAL ENGINES STATE OF
M:\Auto							PRINTED NAME JESSICA
ď	0	EPF	SAB2	JCO	06/25/2021	ISSUED FOR BID	SIGNATURE Q GIOL
. ¥	NO.	BY	CHK.	APP.	DATE	REVISION DESCRIPTION	DATE 06/25/2021 L

HEALTHY

NO

131

13

15

14

10

105

106

107

108

109

110

111

112

113

114

ASH

ASH

ASH

BASSWOOD

ASH

ASH

ASH

MAPLE

ASH

THIS PLAN, SPECIFICATION, OR	CLIENT	07/15/20	08/06/20		05/11/21	_	_	l	
D BY ME OR UNDER MY DIRECT	BID					06/25/21			
EER UNDER THE LAWS OF THE	CONSTRUCTION								
OF MINNESOTA.	PERMITTING			03/12/21					IB/
CA OLSON						_			
IL.	RELEASED	Α	В	С	D	0	1	2	Corporate I Minneapoli
LICENSE # 43102	TO/FOR	DATE RELEASED						Ph: 1-800-6	

HEALTHY

NO

Ph: 1-800-632-2277 Fax: (952) 832-2601

AS SHOWN BARR ENGINEERING CO. 06/25/2021 4300 MARKETPOINTE DRIVE EPF SAB2 MINNEAPOLIS, MN 55435 BARR JCO

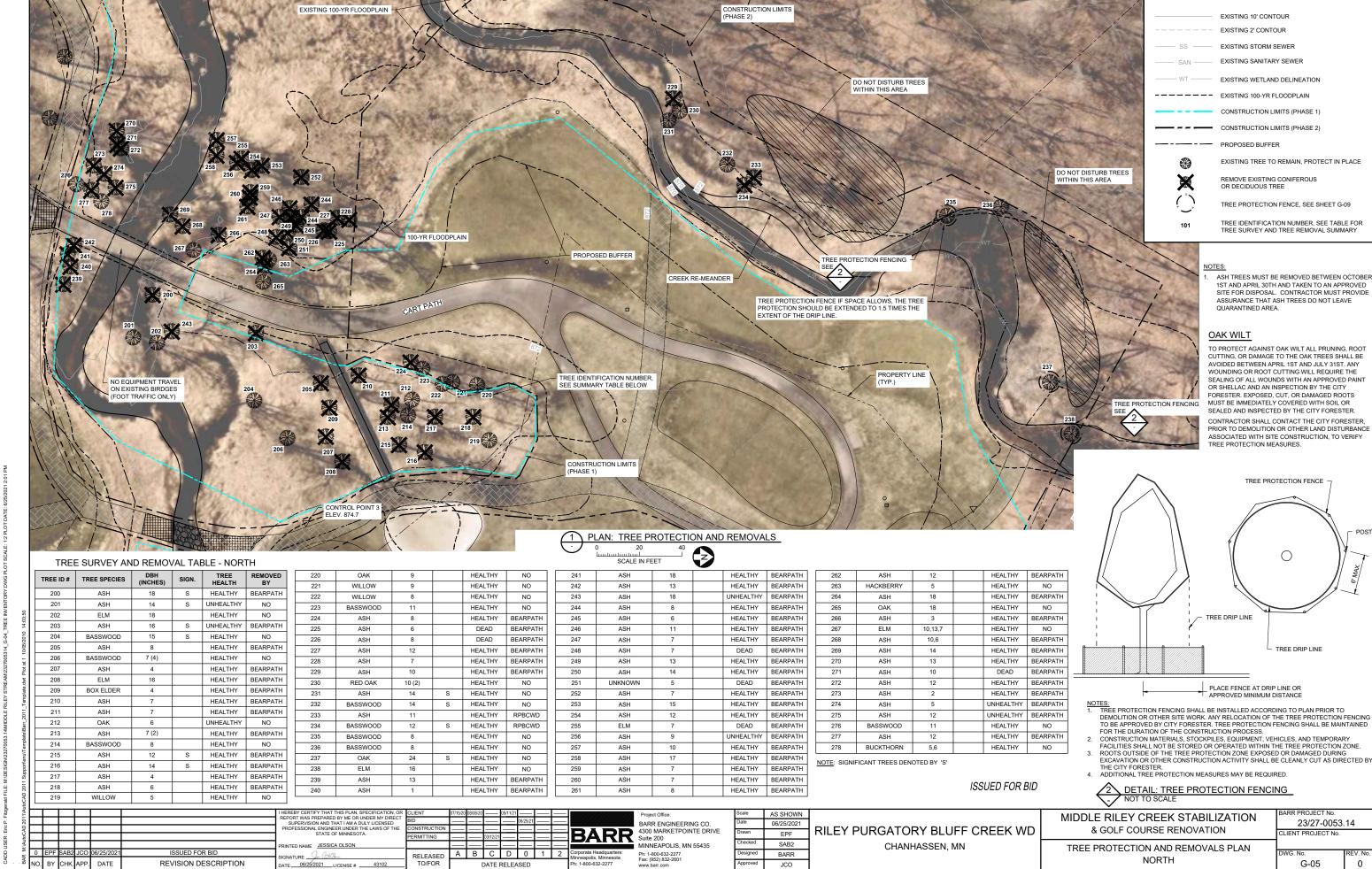
RILEY PURGATORY BLUFF CREEK WD CHANHASSEN, MN

MIDDLE RILEY CREEK STABILIZATION & BEARPATH GOLF COURSE RENOVATION

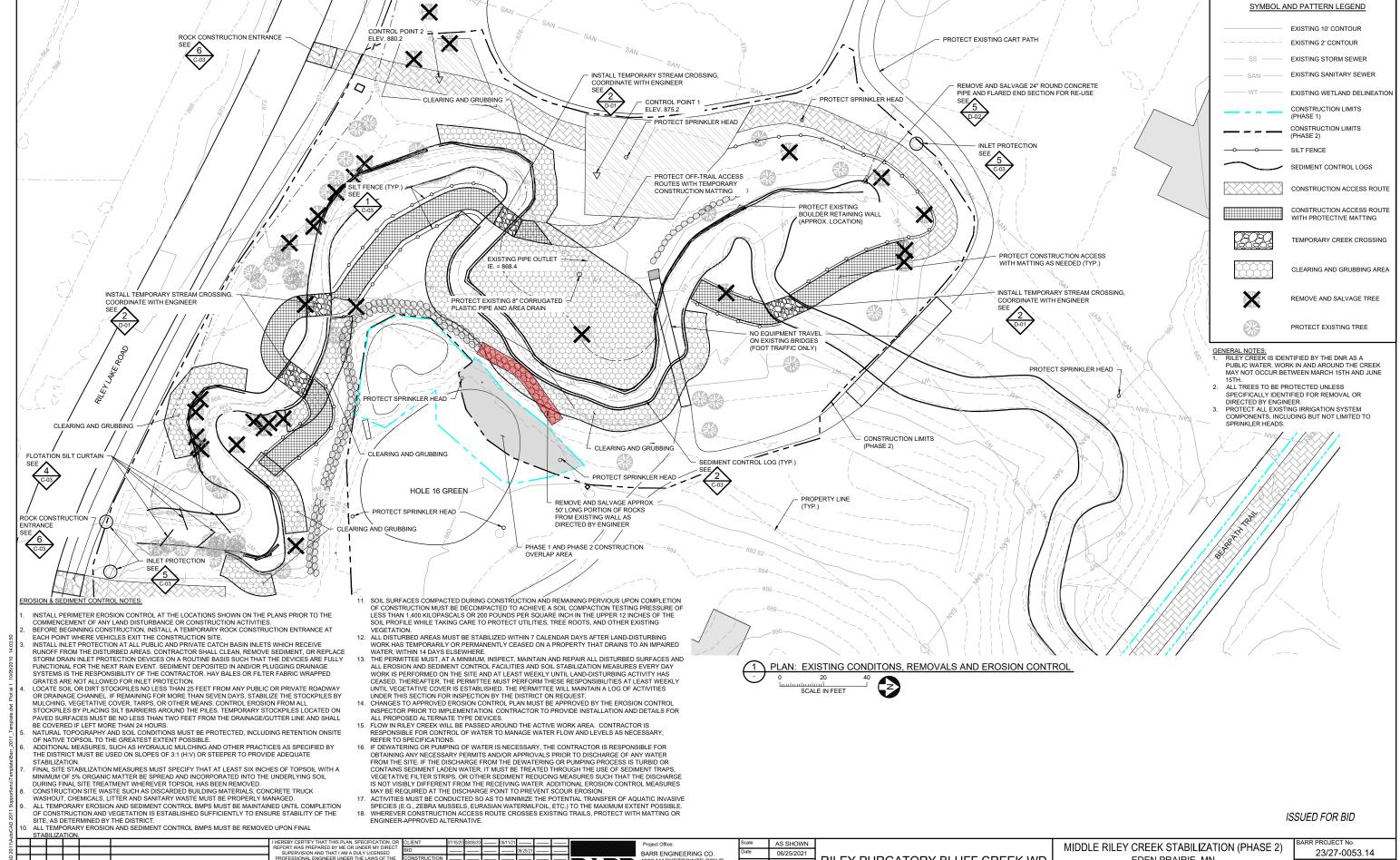
TREE PROTECTION AND REMOVALS PLAN SOUTH

BARR PROJECT No.
23/27-0053.14
CLIENT PROJECT No.

G-04



SYMBOL AND PATTERN LEGEND



4300 MARKETPOINTE DRIVE

MINNEAPOLIS, MN 55435

A B C D 0 1 2

RELEASED

EPF SAB2

BARR

RILEY PURGATORY BLUFF CREEK WD

CHANHASSEN, MN

EDEN PRAIRIE, MN

EXISTING CONDITIONS, REMOVALS & EROSION CONTROL PLAN

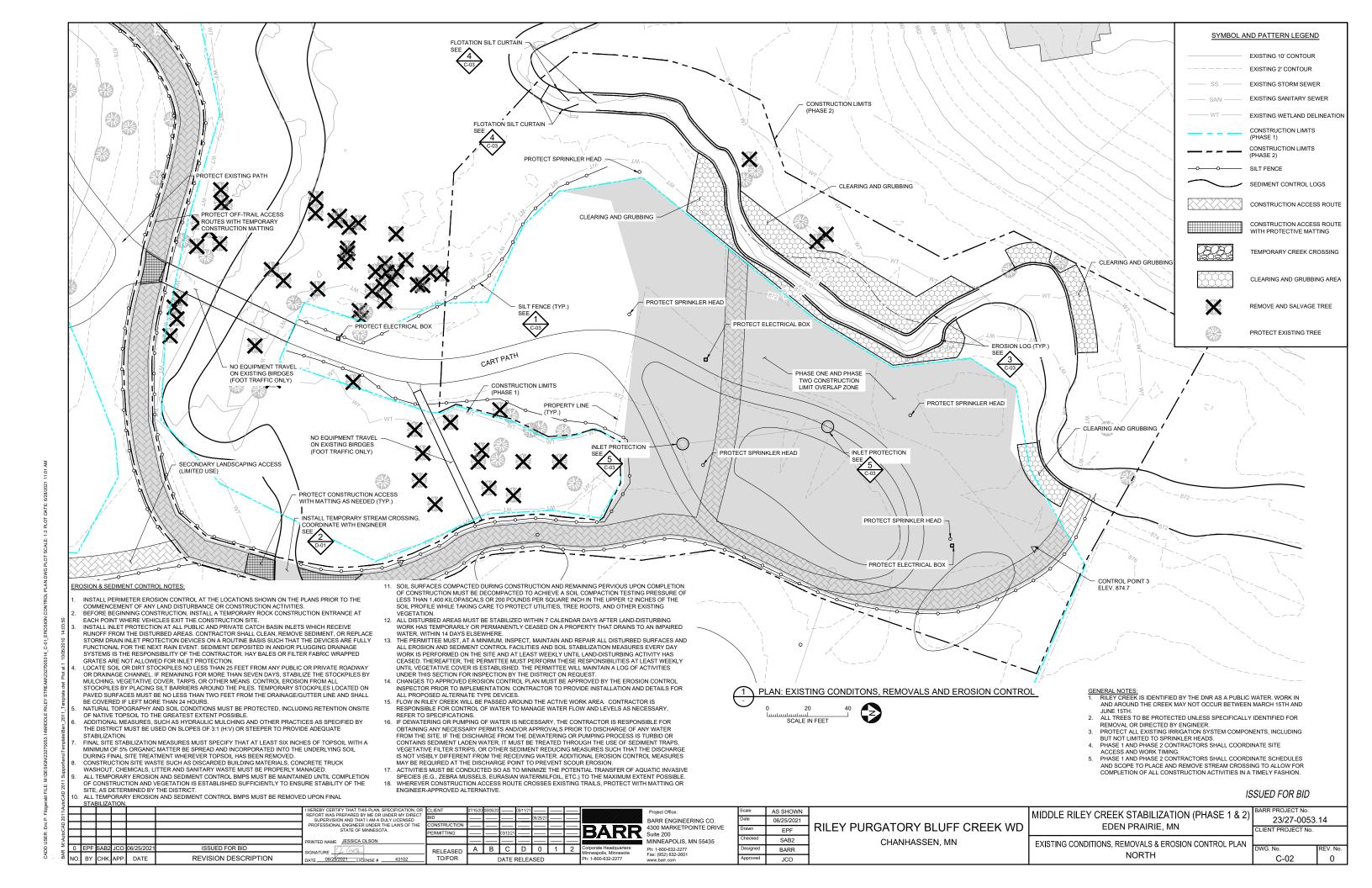
SOUTH

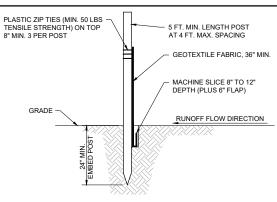
RINTED NAME JESSICA OLSON

ATE 06/25/2021 LICENSE #

ISSUED FOR BID

REVISION DESCRIPTION





#### DOWNSTREAM VIEW

OPEN WATER

GALVANIZED ANCHOR CABLE (FOR DEPTHS >3 FT OR

CURTAIN LENGTH >100 LF) 1-24 LB (MIN)

ANCHOR @ 100' SPACING (MAX)

PREVENT BENDING AND PULL-OUT.

(PROTECTED SIDE)

5. SILT CURTAIN MATERIALS SHALL CONFORM TO MN/DOT SPECIFICATION 3887.

7. REMOVE ANY ACCUMULATED SEDIMENT PRIOR TO REMOVAL OF SILT CURTAIN

8. REMOVE SILT CURTAIN FOLLOWING SITE STABILIZATION OR AS DIRECTED BY ENGINEER

#### SECTION VIEW

- SILT FENCE SHALL BE INSTALLED PRIOR TO ANY GRADING WORK IN THE AREA TO BE PROTECTED AND SHALL BE MAINTAINED THROUGHOUT THE CONSTRUCTION PERIOD. SILT FENCE AND ANY ACCUMULATED SEDIMENT SHALL BE REMOVED IN CONJUNCTION WITH THE FINAL GRADING AND SITE STABILIZATION.
- 2. SILT FENCE INSTALLATION AND MATERIALS SHALL MEET THE REQUIREMENTS OF MN/DOT SPECIFICATIONS 2573 AND 3886
- 3. NO HOLES OR GAPS SHALL BE PRESENT INJUNDER SILT FENCE. PREPARE AREA AS NEEDED TO SMOOTH SURFACE OR REMOVE DEBRIS.

SECTION 1. INSTALL SILT CURTAIN PRIOR TO ANY CONSTRUCTION ACTIVITIES IN AREAS DRAINING TO OPEN WATER OR WORK IN 2. ANCHOR TENSION CABLE AT SHORE AT BOTH END WITH STEEL POSTS OF DIAMETER AND LENGTH SUFFICIENT TO

3. ELIMINATE ANCHOR AND CABLE FOR WATER DEPTHS LESS THAN 3'-0" OR DISTANCE BETWEEN SHORE ANCHORS FOR TENSION CABLE OF LESS THAN 100' 4. CURTAIN WEIGHT SHALL BE HEAVY ENOUGH TO HOLD CURTAIN VERTICAL IN CURRENT AND WAVES TYPICAL FOR THE

**DETAIL: FLOTATION SILT CURTAIN** 

6. MAINTAIN SILT CURTAIN AND REPAIR OR REPLACE AS REQUIRED TO PREVENT DISCHARGE OF SEDIMENT TO

- 4. WHEN SEDIMENT BUILD UP REACHES 1/3 OF FENCE HEIGHT. THE SILT FENCE SHOULD BE REMOVED OR A SECOND SILT FENCE INSTALLED UPSTREAM OF THE EXISTING FENCE AT A SUITABLE DISTANCE.
- 5. WHEN SPLICES ARE NECESSARY MAKE SPLICE AT POST ACCORDING TO SPLICE DETAIL. PLACE THE END POST OF THE SECOND FENCE INSIDE THE END POST OF THE FIRST FENCE. ROTATE BOTH POSTS TOGETHER AT LEAST 180 DEGREES TO CREATE A TIGHT SEAL WITH THE FABRIC MATERIAL. CUT THE FABRIC NEAR THE BOTTOM OF THE POSTS TO ACCOMMODATE THE 6 INCH FLAP. THEN DRIVE BOTH POSTS AND BURY THE FLAP. COMPACT BACKFILL.

TENSION CABLE

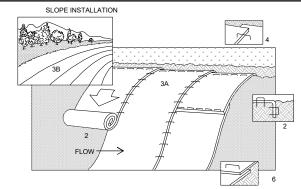
WATER SURFACE

CURTAIN FABRIC

CURTAIN WEIGHT

(MUST REST ON воттом)





SEDIMENT LOG

FLOW

SEDIMENTLOG

SIDE VIEW ON SLOPE

FRONT VIEW

6" MINIMUM

1"-2" WASHED ROCK

MAINTAIN ENTRANCE THROUGHOUT THE CONSTRUCTION PERIOD AND REPAIR OR REPLACE AS REQUIRED TO PREVENT TRACKING

REMOVE ENTRANCE IN CONJUNCTION WITH FINAL GRADING AND SITE STABILIZATION.

DETAIL: CONSTRUCTION ENTRANCE - ROCK

GEOTEXTILE FABRIC (OPTIONAL

REPLACED AS REQUIRED.

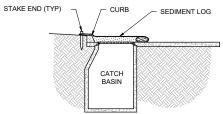
NOTES:

EXPAND FOR TURNING RADIUS AS REQUIRED

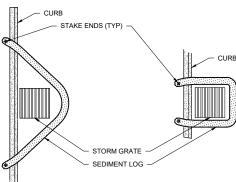
NOTES

- REFER TO MANUFACTURER RECOMMENDATIONS FOR STAPLE PATTERNS FOR SLOPE INSTALLATIONS.
- PREPARE SOIL BY LOOSENING TOP 1-2 INCHES AND APPLY SEED (AND FERTILIZER WHERE REQUIRED) PRIOR TO INSTALLING BLANKETS. GROUND SHOULD BE SMOOTH AND FREE OF DEBRIS.
- BEGIN (A) AT THE TOP OF THE SLOPE AND ROLL THE BLANKETS DOWN OR (B) AT ONE END OF THE SLOPE AND ROLL THE BLANKETS HORIZONTALLY ACROSS THE SLOPE.
- THE EDGES OF PARALLEL BLANKETS MUST BE STAPLED WITH APPROXIMATELY 6" OVERLAP, WITH THE
- WHEN BLANKETS MUST BE SPLICED DOWN THE SLOPE, PLACE BLANKETS END OVER END (SHINGLE STYLE) WITH APPROXIMATELY 6" OVERLAP. STAPLE THROUGH OVERLAPPED AREA, APPROXIMATELY
- 6. BLANKET MATERIALS SHALL BE AS SPECIFIED OR AS APPROVED BY ENGINEER



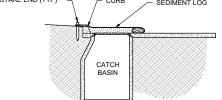


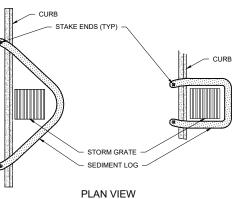
NOTES:



- INLET PROTECTION SHALL BE INSTALLED PRIOR TO ANY GRADING WORK IN THE AREA TO BE
- 2. MATERIALS SHALL BE SUFFICIENT TO ALLOW FLOW WHILE BLOCKING SEDIMENT. NO HOLES OR GAPS SHALL BE PRESENT IN/UNDER SEDIMENT LOG.







- PROTECTED OR IMMEDIATELY FOLLOWING CATCHBASIN INSTALLATION, AND SHALL BE MAINTAINED THROUGHOUT THE CONSTRUCTION PERIOD.
- 3. INLET PROTECTION SHALL BE CLEANED AS REQUIRED.
- MATERIALS AND ANY ACCUMULATED SEDIMENT SHALL BE REMOVED IN CONJUNCTION WITH THE FINAL GRADING AND SITE STABILIZATION.



MIDDLE RILEY CREEK STABILIZATION (PHASE 2)

23/27-0053.14 LIENT PROJECT No

ISSUED FOR BID

ISSUED FOR BID REVISION DESCRIPTION

INTED NAME JESSICA OLSON RELEASED ATE 06/25/2021 LICENSE # 43102

06/25/2021 BARR ENGINEERING CO 4300 MARKETPOINTE DRIVE EPF Suite 200 MINNEAPOLIS, MN 55435 SAB2 BARR

AS SHOWN

RILEY PURGATORY BLUFF CREEK WD CHANHASSEN, MN

EDEN PRAIRIE, MN **EROSION CONTROL DETAILS** 

SEDIMENT LOG

FLOW

SIDE VIEW FLAT

MINIMUM

**TOP VIEW** 

WOOD STAKE TO ONLY PENETRATE NETTING.

WOOD STAKE

WOOD STAKE TO ONLY PENETRATE NETTING

1. INSTALL SEDIMENT LOG ALONG CONTOURS (CONSTANT ELEVATION)

3. REMOVE ACCUMULATED SEDIMENT WHEN REACHING 1/3 OF LOG HEIGHT.

2. NO GAPS SHALL BE PRESENT UNDER SEDIMENT LOG. PREPARE AREA AS NEEDED TO SMOOTH SURFACE OR REMOVE DEBRIS.

4. MAINTAIN SEDIMENT LOG THROUGHOUT THE CONSTRUCTION PERIOD AND REPAIR OR

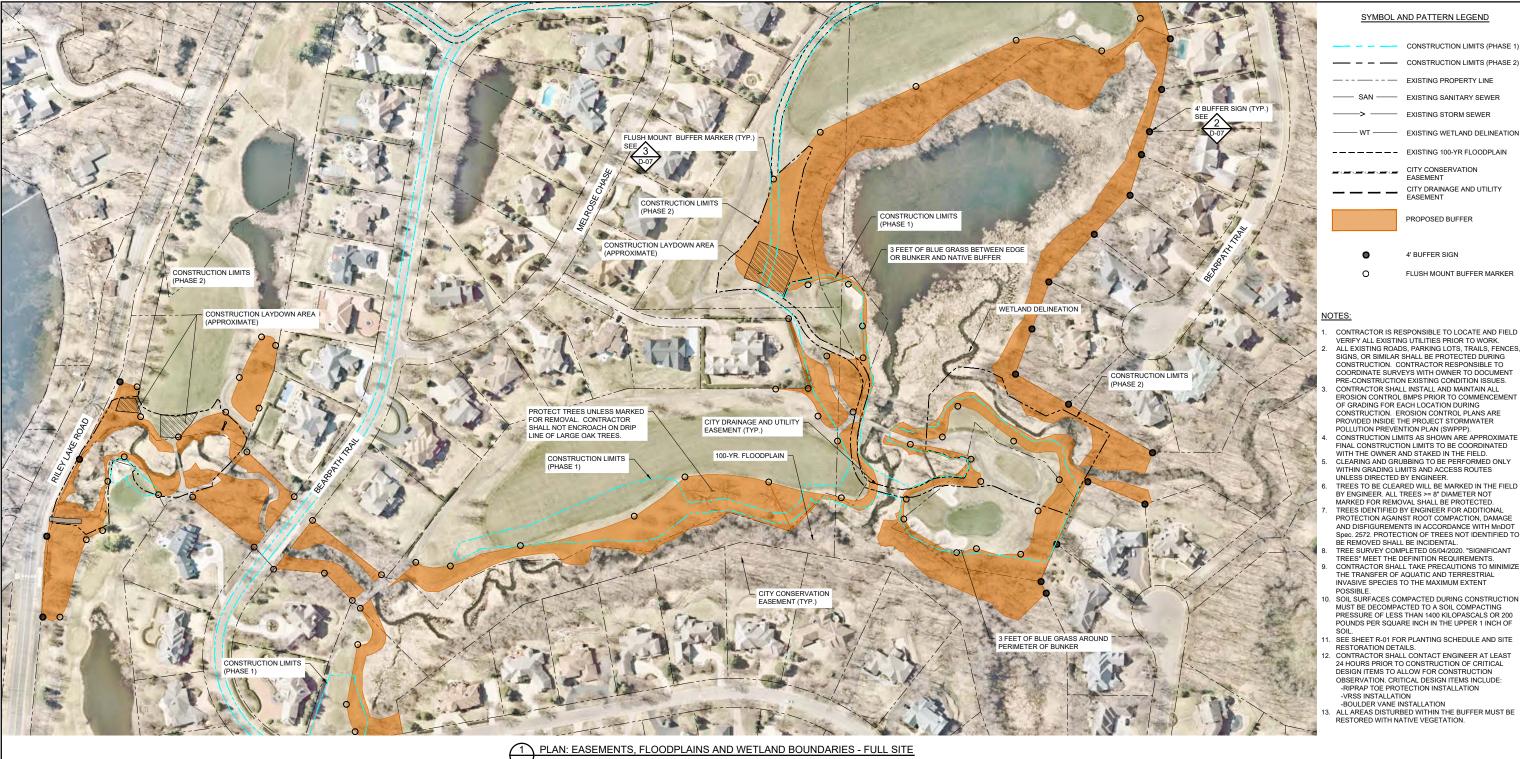
**DETAIL: EROSION LOG - STAKING** 

WOOD STAKE

WOOD STAKE TO ONLY
PENETRATE
NETTING.

WOOD STAKE

SECTION VIEW



100 SCALE IN FEET

ISSUED FOR BID

SYMBOL AND PATTERN LEGEND

CONSTRUCTION LIMITS (PHASE CONSTRUCTION LIMITS (PHASE 2 EXISTING PROPERTY LINE EXISTING SANITARY SEWER EXISTING STORM SEWER EXISTING WETLAND DELINEATION EXISTING 100-YR FLOODPLAIN CITY CONSERVATION EASEMENT

CITY DRAINAGE AND UTILITY EASEMENT

FLUSH MOUNT BUFFER MARKER

PROPOSED BUFFER

4' BUFFER SIGN

AS SHOWN MIDDLE RILEY CREEK STABILIZATION (PHASE 2) 23/27-00534.14 BARR ENGINEERING CO. 06/25/2021 EDEN PRAIRIE, MN RILEY PURGATORY BLUFF CREEK WD 4300 MARKETPOINTE DRIVE EPF SAB2 CHANHASSEN, MN MINNEAPOLIS, MN 55435 RINTED NAME JESSICA OLSON EASEMENTS, FLOODPLAINS & WETLAND BOUNDARIES ISSUED FOR BID BARR Ph: 1-800-632-2277 Fax: (952) 832-2601 RELEASED **FULL SITE** REVISION DESCRIPTION C-04 JCO ATE 06/25/2021 LICENSE # 43102

- CONTRACTOR IS RESPONSIBLE TO LOCATE AND FIELD VERIFY ALL EXISTING UTILITIES PRIOR TO WORK.

  LEXISTING ROADS, PARKING LOTS, TRAILS, FENCES, SIGNS, OR SIMILAR SHALL BE PROTECTED DURING CONSTRUCTION. CONTRACTOR RESPONSIBLE TO COORDINATE SURVEYS WITH OWNER TO DOCUMENT PRE-CONSTRUCTION EXISTING CONDITION ISSUES.
  CONTRACTOR SHALL INSTALL AND MAINTAIN ALL EROSION CONTROL BIMPS PRIOR TO COMMENCEMENT OF GRADING FOR EACH LOCATION DURING CONSTRUCTION. EROSION CONTROL PLANS ARE PROVIDED INSIDE THE PROJECT STORMWATER POLLUTION PREVENTION PLAN (SWPPP).

  CONSTRUCTION LIMITS AS SHOWN ARE APPROXIMATE FINAL CONSTRUCTION LIMITS TO BE COORDINATED WITH THE OWNER AND STAKED IN THE FIELD.
  CLEARING AND GRUBBING TO BE PERFORMED ONLY WITHIN GRADING LIMITS AND ACCESS ROUTES UNLESS DIRECTED BY ENGINEER.
  TREES TO BE CLEARED WILL BE MARKED IN THE FIELD BY ENGINEER. ALL TREES >= 8° DUAMETER NOT MARKED FOR REMOVAL SHALL BE PROTECTED.
  TREES IDENTIFIED BY ENGINEER FOR ADDITIONAL PROTECTION AGAINST ROOT COMPACTION, DAMAGE AND DISFIGUREMENTS IN ACCORDANCE WITH MNDOT Spec. 2572. PROTECTION OF TREES NOT IDENTIFIED TO BE REMOVED SHALL BE INCIDENTAL.

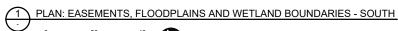
  RESURVEY COMPLETED 05/04/2020. "SIGNIFICANT TREES" MEET THE DEFINITION REQUIREMENTS.
  CONTRACTOR SHALL TAKE PRECAUTIONS TO MINIMIZE THE TRANSFER OF AQUATIC AND TERRESTRIAL INVASIVE SPECIES TO THE MAXIMUM EXTENT POSSIBLE.
  SILL SURFACES COMPACTED DURING CONSTRUCTION MUST BE DECOMPACTED TO A SOIL COMPACTING PRESSURE OF LESS THAN 1400 KILOPASCALS OR 200 POUNDS PER SQUARE INCH IN THE UPPER 1 INCH OF SOIL.
- POUNDS PER SQUARE INCH IN THE UPPER 1 INCH OF SOIL.

  11. SEE SHEET R-01 FOR PLANTING SCHEDULE AND SITE RESTORATION DETAILS.

  12. CONTRACTOR SHALL CONTACT ENGINEER AT LEAST 24 HOURS PRIOR TO CONSTRUCTION OF CRITICAL DESIGN ITEMS TO ALLOW FOR CONSTRUCTION

OBSERVATION. CRITICAL DESIGN ITEMS INCLUDE:
-RIPRAP TOE PROTECTION INSTALLATION
-VRSS INSTALLATION

-BOULDER VANE INSTALLATION ALL AREAS DISTURBED WITHIN THE BUFFER MUST BE RESTORED WITH NATIVE VEGETATION.





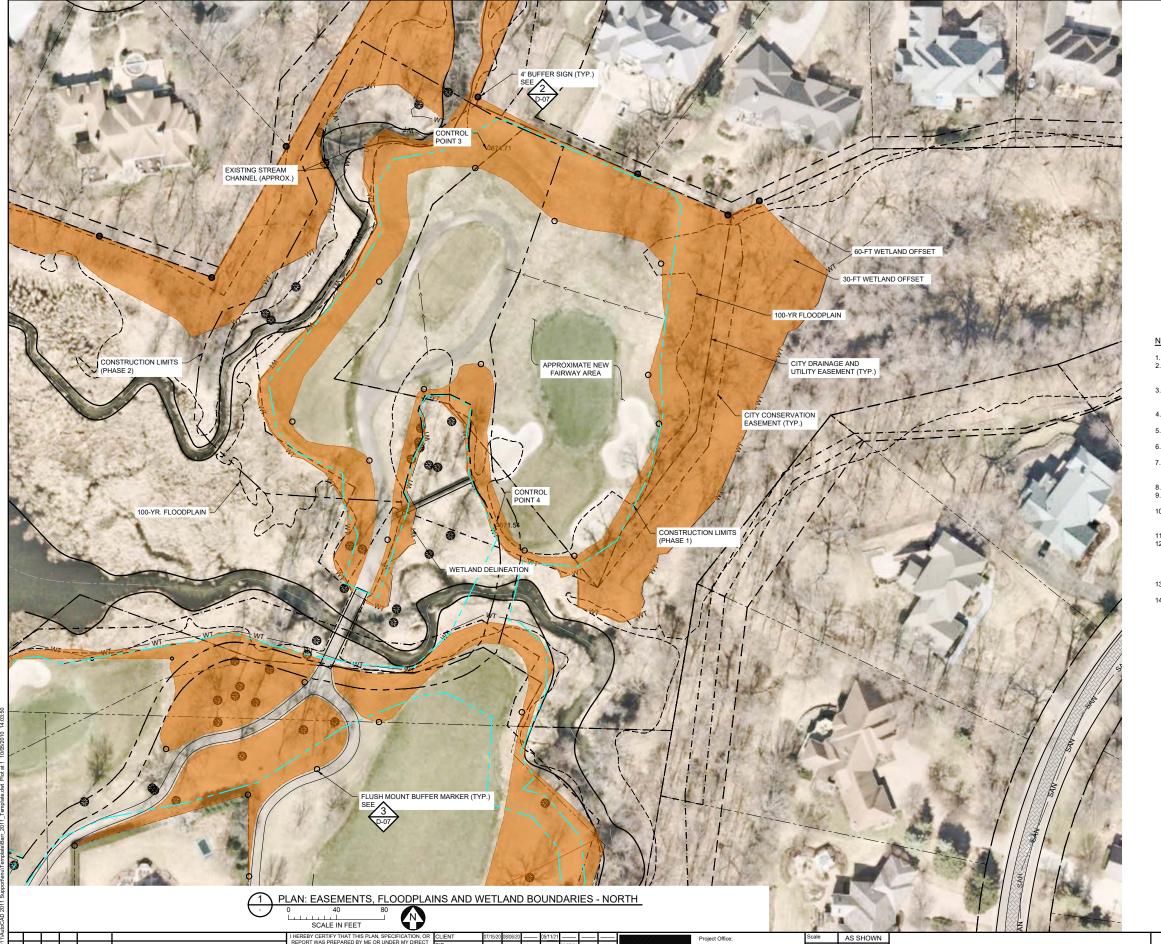
CONTROL POINTS											
POINT #	NORTHING	EASTING	ELEVATION	DESCRIPTION							
1	117922.4829'	465761.5527'	875.23'	VRS SPIKE 1							
2	117850.1325'	465717.6763'	880.15'	VRS SPIKE 2							


#### **GENERAL NOTE:**

BUFFER LINES ARE APPROXIMATE AND WILL BE ADJUSTED IN THE FIELD TO MEET PERMIT AND GOLF COURSE REQUIREMENTS.

ISSUED FOR BID

and P. Fitzge AD 2011/Au			I HEREBY CERTIFY THAT THIS PLAN, SPECIFICATION, OR REPORT WAS PREPARED BY ME OR UNDER MY DIRECT SUPERVISION AND THAT I AM A DULY LICENSED PROFESSIONAL ENGINEER UNDER THE LAWS OF THE	CLIENT BID CONSTRUCTIO	07/15/20 08/06/20 05/11/21		Project Office:  BARR ENGINEERING CO.  4300 MARKETPOINTE DRIVE	-	AS SHOWN 06/25/2021	RILEY PURGATORY BLUFF CREEK WD	MIDDLE RILEY CREEK STABILIZATION (PHASE 2) EDEN PRAIRIE, MN	BARR PROJECT No. 23/27-00534	4.14
JSER: E			STATE OF MINNESOTA.  PRINTED NAME JESSICA OLSON	PERMITTING	03/12/21	BARF	Suite 200 MINNEAPOLIS, MN 55435	Checked	EPF SAB2	CHANHASSEN, MN	EASEMENTS, FLOODPLAINS & WETLAND BOUNDARIES	CLIENT PROJECT No.	
CADD CADD BAR M	0 EPF SAB2 JCO 06/25/2021 NO. BY CHK. APP. DATE	ISSUED FOR BID REVISION DESCRIPTION	SIGNATURE	RELEASED TO/FOR	A B C D 0 1  DATE RELEASED	Corporate Headquarters: Minneapolis, Minnesota Ph: 1-800-632-2277	Ph: 1-800-632-2277 Fax: (952) 832-2601 www.barr.com	Designed Approved	BARR JCO	OTIANTIAGEN, WIN		DWG. No. C-05	REV. N





- CONTRACTOR IS RESPONSIBLE TO LOCATE AND FIELD VERIFY ALL EXISTING UTILITIES PRIOR TO WORK. ALL EXISTING ROADS, PARKING LOTS, TRAILS, FENCES, SIGNS, OR SIMILAR SHALL BE PROTECTED DURING CONSTRUCTION. CONTRACTOR RESPONSIBLE TO COORDINATE SURVEYS WITH OWNER TO DOCUMENT PRE-CONSTRUCTION EXISTING CONDITION ISSUES.
- DUCUMENT PRE-CONSTRUCTION EXISTING CONDITION ISSUES.

  CONTRACTOR SHALL INSTALL AND MAINTAIN ALL EROSION CONTROL BMPS PRIOR TO COMMENCEMENT
  OF GRADING FOR EACH LOCATION DURING CONSTRUCTION. EROSION CONTROL PLANS ARE PROVIDED
  INSIDE THE PROJECT STORMWATER POLLUTION PREVENTION PLAN (SWPPP).

  CONSTRUCTION LIMITS AS SHOWN ARE APPROXIMATE FINAL CONSTRUCTION LIMITS TO BE
  COORDINATED WITH THE OWNER AND STAKED IN THE FIELD.

  CLEARING AND GRUBBING TO BE PERFORMED ONLY WITHIN GRADING LIMITS AND ACCESS ROUTES
  UNLESS DIRECTED BY ENGINEER.
  TREES TO BE CLEARED WILL BE MARKED IN THE FIELD BY ENGINEER ALL TREES AS A PLANFATER WOR

- UNLESS DIRECTED BY ENGINEER.

  6. TREES TO BE CLEARED WILL BE MARKED IN THE FIELD BY ENGINEER. ALL TREES >= 8" DIAMETER NOT MARKED FOR REMOVAL SHALL BE PROTECTED.

  7. TREES IDENTIFIED BY ENGINEER FOR ADDITIONAL PROTECTION AGAINST ROOT COMPACTION, DAMAGE AND DISFIGUREMENTS IN ACCORDANCE WITH MINDOT Spec. 2572. PROTECTION OF TREES NOT INSTITUTED TO BE DEMOVED SHALL BE INCIDENTAL.
- AND DISPIGUEMENTS IN ACCORDANCE WITH MINDOT SPEC. 25/2. PROTECTION OF TREES NOT IDENTIFIED TO BE REMOVED SHALL BE INCIDENTAL.

  8. TREE SURVEY COMPLETED 05/04/2020. "SIGNIFICANT TREES" MEET THE DEFINITION REQUIREMENTS.

  9. CONTRACTOR SHALL TAKE PRECAUTIONS TO MINIMIZE THE TRANSFER OF AQUATIC AND TERRESTRIAL INVASIVE SPECIES TO THE MAXIMUM EXTENT POSSIBLE.

  10. SOIL SURFACES COMPACTED DURING CONSTRUCTION MUST BE DECOMPACTED TO A SOIL COMPACTING PRESSURE OF LESS THAN 1400 KILOPASCALS OR 200 POUNDS PER SQUARE INCH IN THE LIPPER 1 INCH OR SOIL UPPER 1 INCH OF SOIL.
- SEE SHEET R-01 FOR PLANTING SCHEDULE AND SITE RESTORATION DETAILS.
   CONTRACTOR SHALL CONTACT ENGINEER AT LEAST 24 HOURS PRIOR TO CONSTRUCTION OF CRITICAL DESIGN ITEMS TO ALLOW FOR CONSTRUCTION OBSERVATION. CRITICAL DESIGN ITEMS INCLUDE: -RIPRAP TOE PROTECTION INSTALLATION
- -BOULDER VANE INSTALLATION
- CONTRACTOR MUST PROVIDE AREAS A MINIMUM OF 10 FEET WIDE FOR GOLFER ACCESS ACROSS ACCESS ROUTE AS DIRECTED IN THE FIELD.

  14. ALL AREAS DISTURBED WITHIN THE BUFFER MUST BE RESTORED WITH NATIVE VEGETATION.

CONTROL POINTS											
POINT#	NORTHING	ELEVATION	DESCRIPTION								
3	119806.1150'	465879.4807'	874.71'	VRS SPIKE 3							
4	119491.9292'	465886.5323'	871.54'	VRS SPIKE 4							

BUFFER LINES ARE APPROXIMATE AND WILL BE ADJUSTED IN THE FIELD TO MEET PERMIT AND GOLF COURSE REQUIREMENTS.

**ISSUED FOR BID** 

MIDDLE RILEY CREEK STABILIZATION (PHASE 2) EDEN PRAIRIE, MN

23/27-0053.14

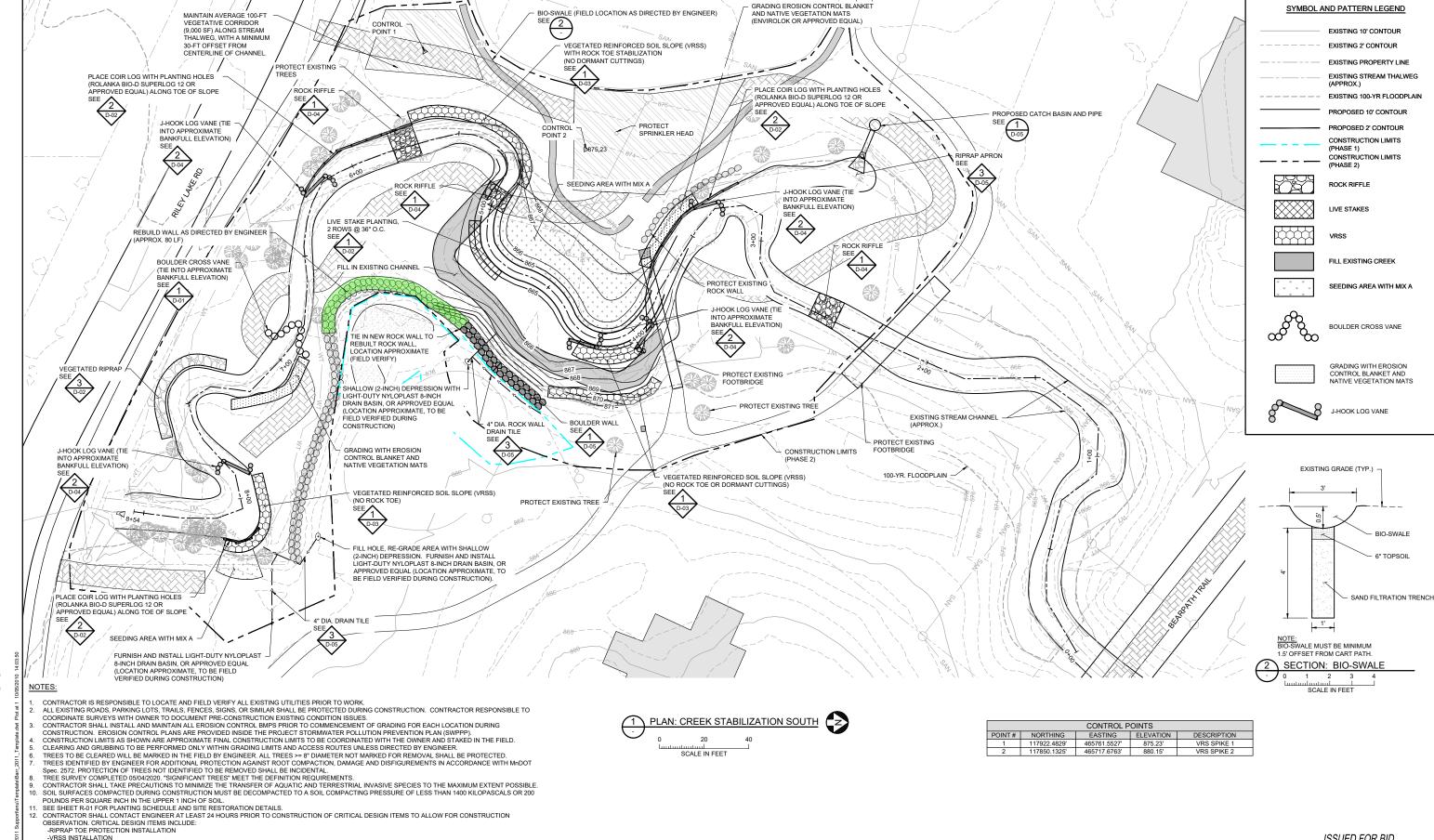
EASEMENTS, FLOODPLAINS & WETLAND BOUNDARIES NORTH

RINTED NAME JESSICA OLSON ISSUED FOR BID RELEASED REVISION DESCRIPTION

ATE 06/25/2021 LICENSE # \_\_

BARR ENGINEERING CO. 06/25/2021 4300 MARKETPOINTE DRIVE EPF SAB2 MINNEAPOLIS, MN 55435 BARR JCO

RILEY PURGATRY BLUFF CREEK WD CHANHASSEN, MN




ISSUED FOR BID

AS SHOWN MIDDLE RILEY CREEK STABILIZATION (PHASE 2) 23/27-0053.14 BARR ENGINEERING CO. 06/25/2021 RILEY PURGATORY BLUFF CREEK WD EDEN PRAIRIE, MN 4300 MARKETPOINTE DRIVE EPF LIENT PROJECT No SAB2 CHANHASSEN, MN RINTED NAME JESSICA OLSON MINNEAPOLIS, MN 55435 STREAM STABILIZATION SOUTH ISSUED FOR BID BARR RELEASED REVISION DESCRIPTION ATE 06/25/2021 LICENSE # \_

-BOULDER VANE INSTALLATION

13. SEE CONSTRUCTION SPECIFICATIONS FOR REQUIRED CONTRACTOR QUALIFICATIONS FOR GOLF COURSE FEATURE RESTORATION AND INSTALLATION.



ISSUED FOR BID REVISION DESCRIPTION

RELEASED DATE 06/25/2021 LICENSE # 43102

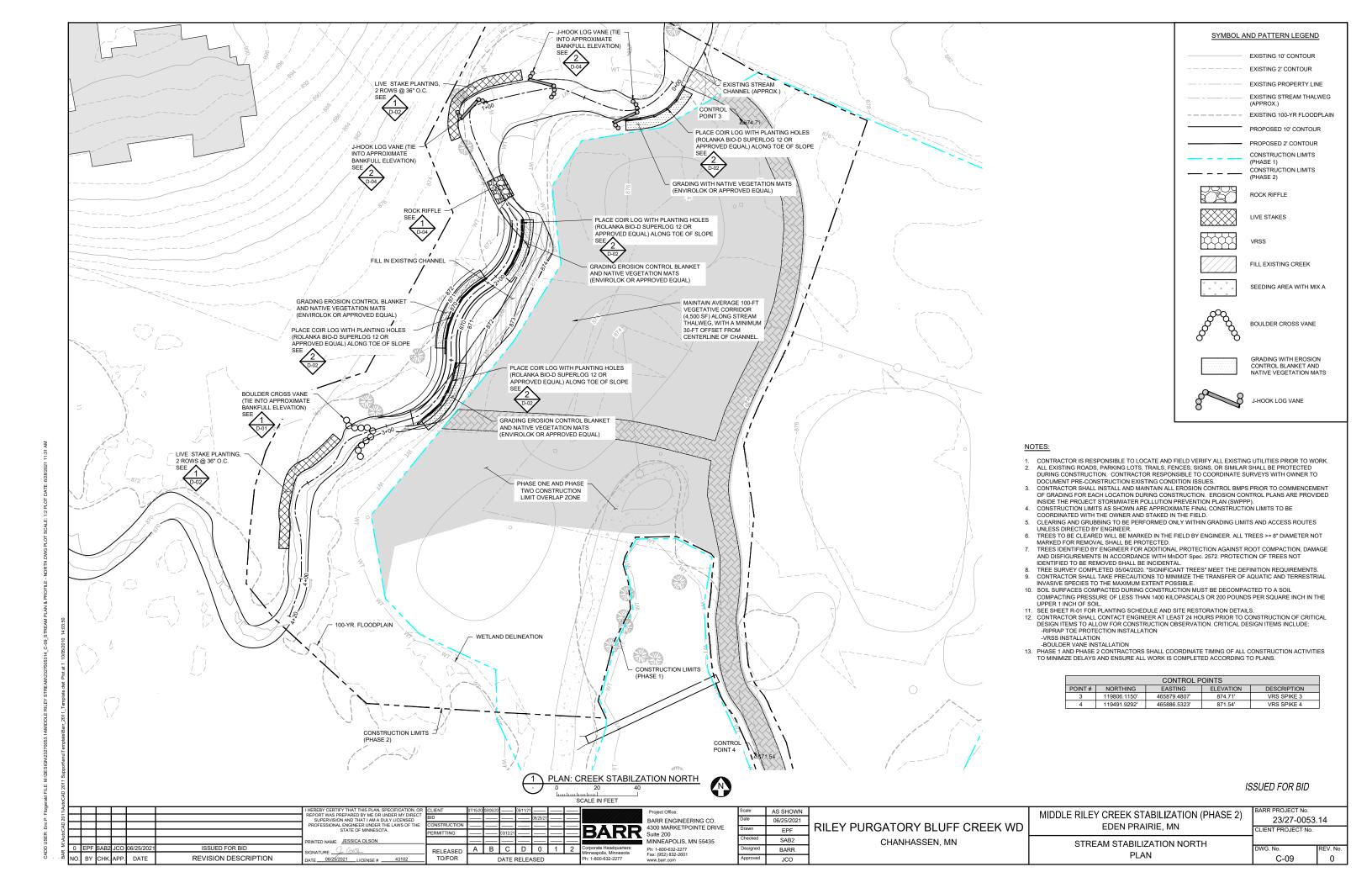
A B C D 0 1 2

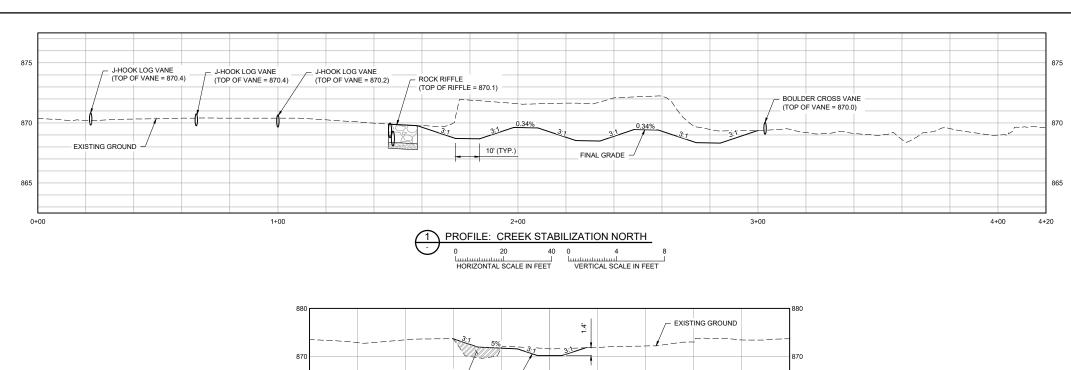
Ph: 1-800-632-2277 Fax: (952) 832-2601

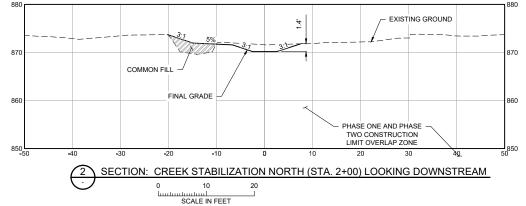
BARR

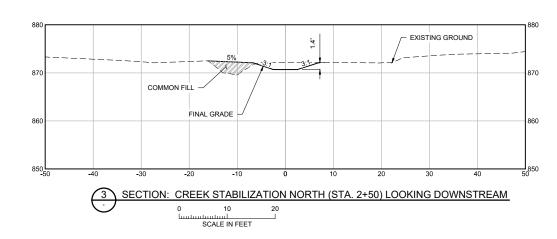
STREAM STABILIZATION SOUTH PROFILE AND SECTIONS

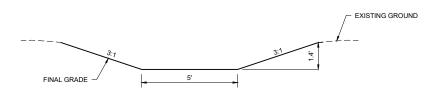
C-08











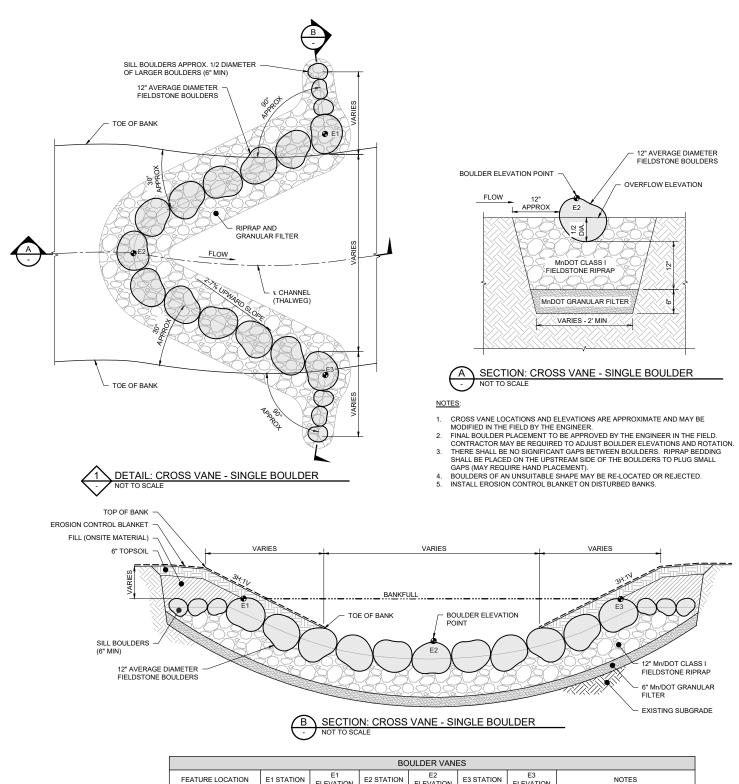
4 SECTION: TYPICAL RIFFLE SECTION

NOT TO SCALE

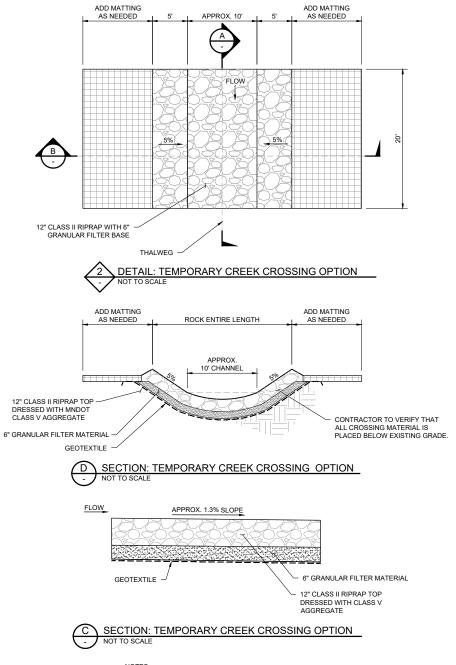
ISSUED FOR BID

IEREBY CERTIFY THAT THIS PLAN, SPECIFICATION, OF EPORT WAS PREPARED BY ME OR UNDER MY DIRECT SUPERVISION AND THAT I AM A DULY LICENSED PROFESSIONAL ENGINEER UNDER THE LAWS OF THE AS SHOWN Project Office: MIDDLE RILEY CREEK STABILIZATION (PHASE 2) BARR ENGINEERING CO. 06/25/2021 23/27-0053.14 RILEY PURGATORY BLUFF CREEK WD EDEN PRAIRIE, MN BARR 4300 MARKETPOINTE DRIVE CLIENT PROJECT No. EPF Suite 200 MINNEAPOLIS, MN 55435 SAB2 RINTED NAME JESSICA OLSON CHANHASSEN, MN STREAM STABILIZATION NORTH ISSUED FOR BID A B C D 0 1 2 Ph: 1-800-632-2277 Fax: (952) 832-2601 BARR RELEASED PROFILE AND SECTIONS REVISION DESCRIPTION JCO DATE 06/25/2021 LICENSE # 43102





BOULDER VANES												
FEATURE LOCATION	E1 ELEVATION	E2 STATION	E2 ELEVATION	E3 STATION	E3 ELEVATION	NOTES						
NORTH STREAM	3+17	872.1	3+03	870.4	3+17	871.7						
SOUTH STREAM	6+94	866.5	6+77	864.0	6+94	866.4						



NOTES:

1. NO DOLOMITE OR LIMESTONE SHALL BE ALLOWED FOR ANY IN-CHANNEL BOULDERS, RIPRAP OR AGGREGATE.

2. THE TEMPORARY CREEK CROSSING SHALL BE PLACED SUCH THAT THE FINISHED GRADE IS AT OR BELOW THE ORIGINAL CREEK GRADE. CONTRACTOR SHALL SURVEY CREEK CROSSING BEFORE AND AFTER PLACEMENT OF RIPRAP TO CONFIRM CORRECT PLACEMENT OF RIPRAP.

ISSUED FOR BID

Fitzg 386.(					I HEREBY CERTIFY THAT THIS PLAN, SPECIFICATION, OR	CLIENT	07/15/20 08/06/20 05/11/21		Project Office:	Scale	AS SHOWN		MIDDLE RILEY CREEK STABILIZATION (PHASE 2)	BARR PROJECT No.	
.P. 701	$\vdash$	$\perp$	_		SUPERVISION AND THAT I AM A DULY LICENSED	BID	06/25/21		BARR ENGINEERING CO.	Date	06/25/2021	]		23/27-0053	3.14
:E	-	_	_		PROFESSIONAL ENGINEER UNDER THE LAWS OF THE STATE OF MINNESOTA.	CONSTRUCTION			4300 MARKETPOINTE DRIVE	Drawn	EPF	RILEY PURGATORY BLUFF CREEK WD	EDEN PRAIRIE, MN	CLIENT PROJECT No.	
Sign SER	-		_		<b>⊣</b>	PERMITTING	03/12/21	DAKK	Suite 200 MINNEAPOLIS, MN 55435	Checked	SAB2				
5 5	0 5	DE CARO	100 00/05/0	21 ISSUED FOR BID	PRINTED NAME JESSICA OLSON			Comprete Headquesters		Designed		CHANHASSEN, MN	STABILIZATION DETAILS	DIMO N	TDEV N
Ā Ž	U E	F SABZ	06/25/2		SIGNATURE	RELEASED	A   B   C   D   0   1   2	Minneapolis, Minnesota	Ph: 1-800-632-2277 Fax: (952) 832-2601	Designed	BARR			DWG. No.	REV. No.
O 1	NO. B	Y CHK.	APP. DATE	REVISION DESCRIPTION	DATE06/25/2021LICENSE #43102	TO/FOR	DATE RELEASED	Ph: 1-800-632-2277	www.barr.com	Approved	JCO			D-01	0

#### GENERAL NOTES:

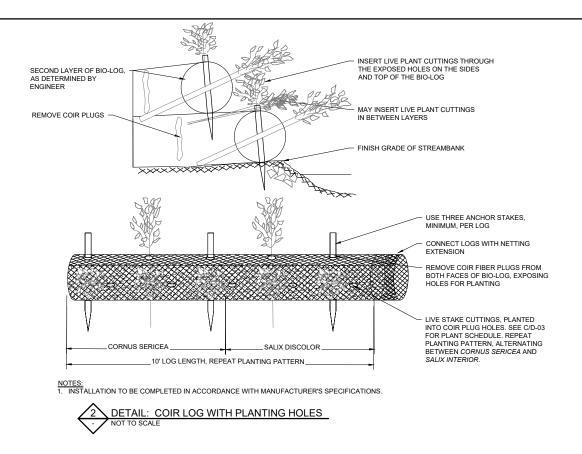
- LIVE STAKE OR CUTTING PLANTED PERPENDICULAR TO GROUND SURFACE.

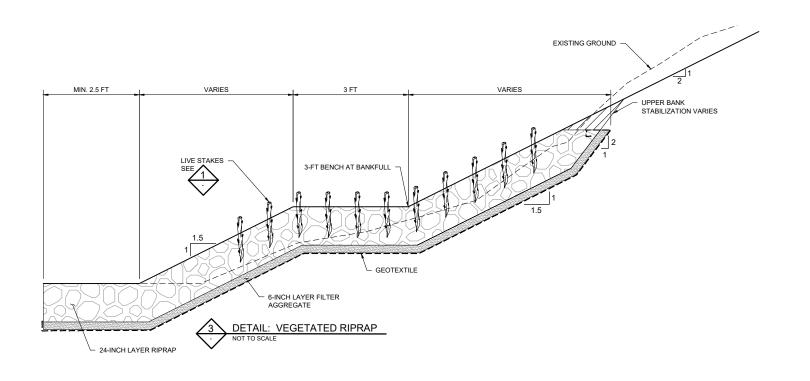
  SEE SHEET D-03 FOR PLANT MATERIAL LIST FOR SPECIES LENGTH AND SPACING.

  LIVE STAKES SHALL BE 3/4" DIAMETER MINIMUM. LIVE CUTTINGS SHALL BE 3/4"

  DIAMETER MINIMUM.

DETAIL: LIVE CUTTINGS OR LIVE STAKES
NOT TO SCALE





ISSUED FOR BID

-itzg,						I HEREBY CERTIFY THAT THIS PLAN, SPECIFICATION, OR	CLIENT	07/15/20 08/06/20	05/11/21	_[[		Project Office:	Scale	AS SHOWN		MIDDLE RILEY CREEK STABILIZATION (PHASE 2)	BARR PROJECT No.	
P. F.		$\perp$				SUPERVISION AND THAT I AM A DULY LICENSED	BID		06/25	5/21 ——		BARR ENGINEERING CO.	Date	06/25/2021			23/27-0053.	14.د
7: Eric	$\vdash$	+				PROFESSIONAL ENGINEER UNDER THE LAWS OF THE STATE OF MINNESOTA.	PERMITTING	1 03/	12/21	==	RARE	4300 MARKETPOINTE DRIVE	Drawn	EPF	RILEY PURGATORY BLUFF CREEK WD	EDEN PRAIRIE, MN	CLIENT PROJECT No.	
JSEF						PRINTED NAME JESSICA OLSON	T EXAMINATION				DAIN	MINNEAPOLIS, MN 55435	Checked	SAB2	CHANHASSEN, MN	STABILIZATION DETAILS	1	
Q (W	0 EP	F SAB2	JCO 06/	25/2021		SIGNATURE QuE GIOLA	RELEASED	A B	C D 0	) 1	2 Corporate Headquarters: Minneanolis Minnesota	Ph: 1-800-632-2277 Fax: (952) 832-2601	Designed	BARR		STABILIZATION DETAILS	DWG. No.	REV. No.
ð ð	NO. BY	CHK.	APP. I	DATE	REVISION DESCRIPTION	DATE 06/25/2021 LICENSE # 43102	TO/FOR	DA	TE RELEASEI	D	Ph: 1-800-632-2277	Fax: (952) 832-2601 www.barr.com	Approved	JCO			D-02	0



CUTTINGS WITH TOPSOIL TO CREATE AN EVEN SURFACE FOR THE CONSTRUCTION OF THE FIRST SOIL LIFT.

6. LAY NATURAL FIBER MATTING ON BOTTOM OF THE BENCH, OVERLAPPING ADJACENT MATTING BY 1 FOOT. THE OUTER EXPOSED FIBER MATTING LAYER OF EACH SOIL LIFT SHALL BE

GEOCOIR/DEKOWE 900 WOVEN COCONUT FIBER MESH, BIOD-MATTM 90, OR AN ENGINEER APPROVED EQUIVALENT.

THE INNER LAYER OF EACH SOIL LIFT SHALL BE BIONET C125BN OR AN ENGINEER APPROVED

STAKES SPACED EVERY THREE FEET AS SHOWN ON THE DRAWINGS.

SHOWN ON THE DRAWINGS.

SOIL LIFT. FABRIC SHOULD BE INSTALLED SMOOTH WITH NO UNNECESSARY FOLDS OR WRINKLES. STAKE THE SHOREWARD END OF THE FIBER MATTING IN PLACE WITH WOODEN

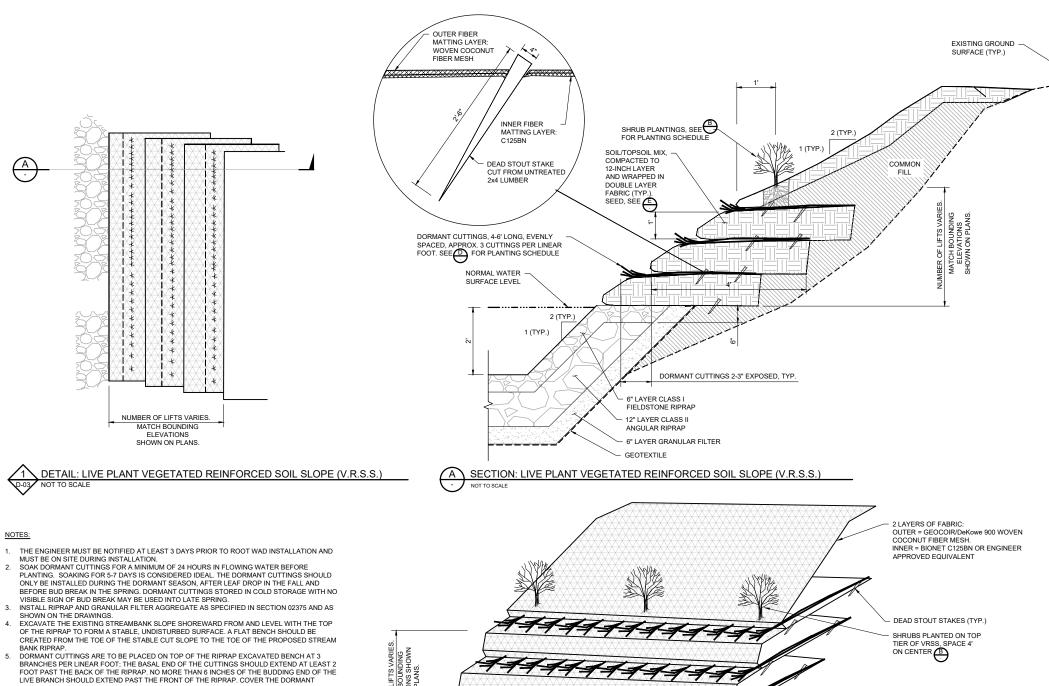
THE FIRST 6 TO 8 INCHES OF THE BOTTOM SOIL LIFT SHALL BE FILLED WITH GRAVEL AND SAND MATERIAL EXCAVATED FROM THE STREAM BED. THE TOP 6 TO 8 INCHES ON THE FRONT OF SURFACE LAYER SHOULD BE COMPRISED OF TOPSOIL MIX AS SHOWN ON THE DRAWINGS.

9. THE TOPSOIL LAYER SHALL BE SEEDED WITH THE VRSS SEED MIX AT 0.7 POUNDS PER 1,000 SQUARE FEET OF LIFT SURFACE AREA AS SHOWN ON THE DRAWINGS.

10. FOLD THE FIBER MATTING OVER THE FILL MATERIAL AND STAKE IN PLACE SO THE FABRIC IS

TAUT AND SMOOTH WITH NO UNNECESSARY FOLDS OR WRINKLES. BACKFILL BEHIND THE

BOTTOM SOIL LIFT WITH GRANULAR FILTER MATERIAL TO MEET THE EXISTING SLOPE AS



DORMANT CUTTINGS WILL NOT BE INSTALLED IN ALL VRSS LOCATIONS. SEE PLAN SHEETS FOR SITE-SPECIFIC VRSS INSTALLATION REQUIREMENTS. DORMANT CUTTINGS, 4-6' LONG, EVENLY SPACED, APPROX. 3 CUTTINGS PER LINEAR FOOT. REPEAT PLANTING PATTERN, ALTERNATING BETWEEN CORNUS SERICEA AND EVENLY DISPERSED SALIX DISCOLOR AND 12' PLANTING SECTION, REPEAT PATTERN

ISSUED FOR BID

Scientific Name

Dicevilla Janicem

Scientific Name

Scientific Name

PLANT SCHEDULE: DORMANT CUTTINGS (4-6')

Coraus serices

Salix discolo

PLANT SCHEDULE: VRSS SEED MIX

Cornus sericea

Salix discolor

Salix interior

PLANT SCHEDULE: LIVE STAKES

\PLANT SCHEDULE: SHRUBS

Quantity Spacing Size

4' O.C.

4" O.C.

4'01

Spacing Per Plan

Per P an

Spacing Per Plan

Per Plan

Per Plan

Rate

0 5C

4 00

4 5C

0.04

5.00 23.2%

4.00

5.50 21.3%

0.30 1.2%

(livae) weight)

15.5%

17.4%

0.2%

15.5%

3.9%

25.84 100%

Quantity

Scientific Name

Elymus riporius

Givcerio striato

Leersia oryzoides

Sportino pectinata

Poa paiustris

Total

Anemone canadensi

Calamagrastis canaden

Euthamia graminifoli

Per Plan

138

#2 Pct

#1 Por

Common Name

NOT TO SCALE

Common Name Red Osier Dogwood

Pussy Willow

Sandbar Willow

NOT TO SCALE

Common Name

Pussy Willow

Sandbar Willow

NOT TO SCALE

nnion Name

Canada Blue Juint Grass

Grass-Leaved Goldenics

iverbank Wild Rye

Fowl Manna Grass

Rice Cur Grass

Wool Grass

Fowl Bluegrass

Prairie Cordgras:

NOT TO SCALE

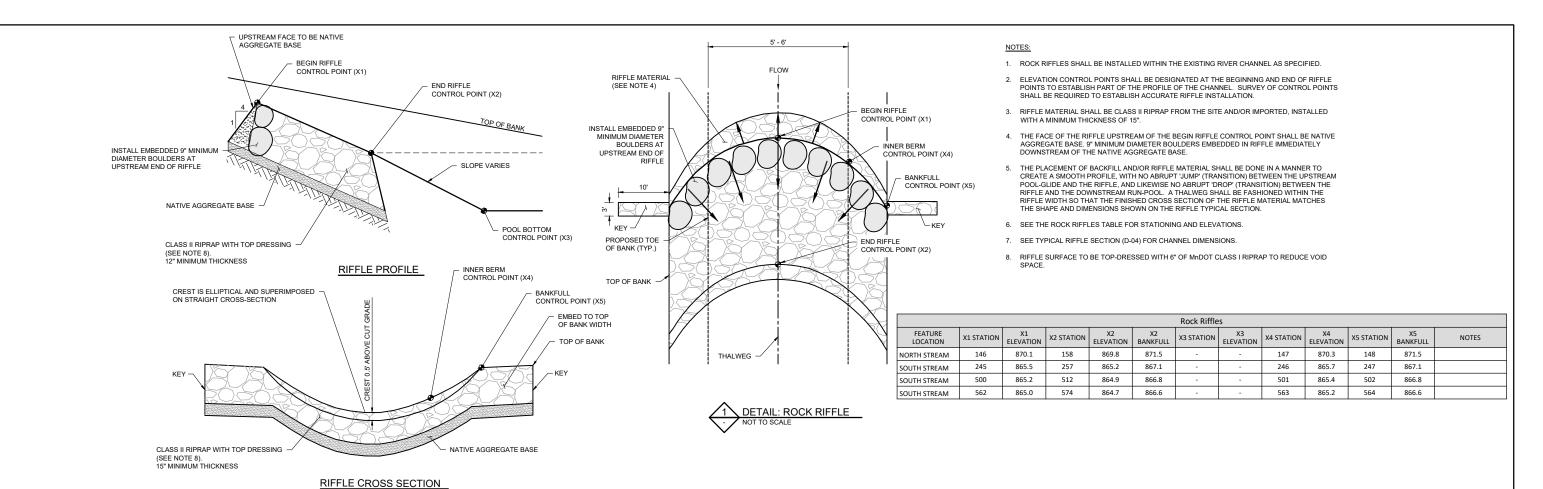
Canada Anemon

Red Osier Dagward

aush Heneysuckle

986.				I HEREBY CERTIFY THAT THIS PLAN, SPECIFICATION, OR	CLIENT	07/15/20 08/06/20	05/11	/21 — —			Project Office:	Scale	AS SHOWN		MIDDLE RILEY CREEK STABILIZATION (PHASE 2)	BARR PROJECT No.	
5 L				SUPERVISION AND THAT I AM A DULY LICENSED	BID			06/25/21 —			BARR ENGINEERING CO.	Date	06/25/2021	1	,	23/27-005	53.14
723				PROFESSIONAL ENGINEER UNDER THE LAWS OF THE STATE OF MINNESOTA.	CONSTRUCTION			_  -		DADE	4300 MARKETPOINTE DRIVE	Drawn	EPF	RILEY PURGATORY BLUFF CREEK WD	EDEN PRAIRIE, MN	CLIENT PROJECT No	
.ig				STATE OF WHITEGOTA.	PERMITTING		3/12/21			DAKE	Suite 200	Chaokad		4	· · · · · · · · · · · · · · · · · · ·	-	J.
ے ق				PRINTED NAME JESSICA OLSON				_			MINNEAPOLIS, MN 55435	Checked	SAB2	CHANHASSEN, MN	STABILIZATION DETAILS		
Ξ	0 EI	PF SAB2 JCO 06/25/2021		SIGNATURE Q- CXC4-	RELEASED	A B	CD	0	1 2	Corporate Headquarters:	Ph: 1-800-632-2277 Fax: (952) 832-2601	Designed	BARR	, ,	o molele miles	DWG. No.	REV. No.
g	NO. E	BY CHK. APP. DATE	REVISION DESCRIPTION	DATE 06/25/2021 LICENSE # 43102	TO/FOR	D	ATE RELI	EASED		Ph: 1-800-632-2277	Fax: (952) 832-2601 www.barr.com	Approved	JCO			D-03	0

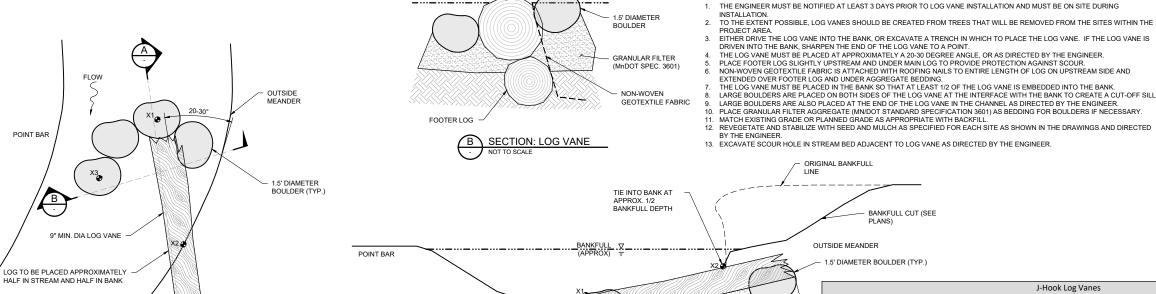
DETAIL: LIVE PLANT VEGETATED REINFORCED SOIL SLOPE (V.R.S.S.)



GENERAL NOTES:

HANNEL THALWEG

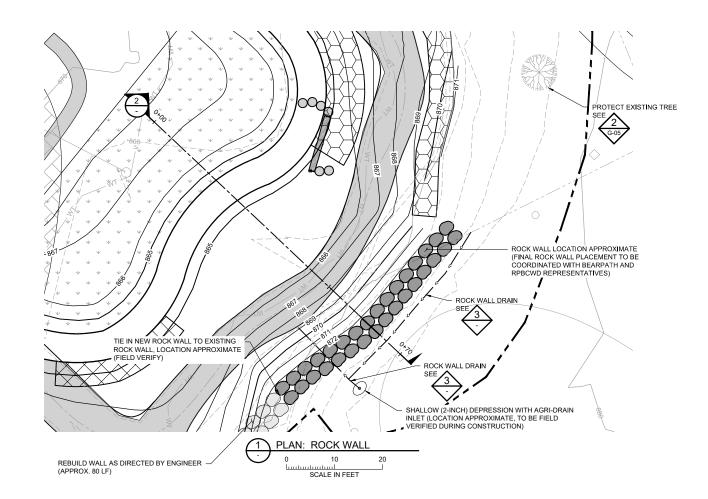
A SECTION: LOG VANE




J-Hook Log Vanes X2 ELEVATION X2 BANKFULL X1 BANKFULL X3 ELEVATION X1 ELEVATION FEATURE LOCATION X1 STATION X2 STATION X3 STATION NOTES NORTH STREAM 870.4 871.8 28 871.1 871.8 24 870.6 870.4 871.8 871.8 870.6 NORTH STREAM 66 78 871.1 68 870.2 871.6 129 870.9 871.6 119 870.4 NORTH STREAM 117 338 865.5 867.1 346 866.3 867.1 340 865.7 SOUTH STREAM 393 404 395 865.7 SOUTH STREAM 865.5 867.1 866.3 867.1 416 865.4 867.0 427 866.2 867.0 418 865.6 SOUTH STREAM

erald FILE: M:\D 0\23701086_D-(	2 DETAIL: J-HOOK LOG VANE NOT TO SCALE	1.5' DIAMETER BOULDER (TYP.)			SOUTH STREAM SOUTH STREAM	615 784	864.9 864.7	866.5 866.3	623 792	865.7 865.5	866.5 866.3	617 786	865.1 864.9	ISSUED FOR BID	)
SER: Eric P. Fitzg ssign\23701086.0		I HEREBY CERTIEY THAT THIS PLAN, SPECIFICATION. REPORT WAS PREPARADE BY MC OR UNDER MY DIREC SUPERVISION AND THAT I AM A DULY LICENSED PROFESSIONAL ENGINEER UNDER THE LAWS OF TH STATE OF MINNESOTA.	BID	BARR ENGINEERING CO. 4300 MARKETPOINTE DRIVE Suite 200	S SHOWN 6/25/2021 EPF SAB2  RILEY				CREEK		MIDDLE	E	REEK STABILIZATION (P DEN PRAIRIE, MN	HASE 2)  BARR PROJECT No. 23/27-005 CLIENT PROJECT No	53.14
CADD US	0 EPF SAB2 JCO 06/25/2021  NO. BY CHK. APP. DATE REVISION DESCRIPTION	PRINTED NAME JESSICA OLSON  SIGNATURE JESSICA OLSON  DATE 06/25/2021 LICENSE # 43102	RELEASED A B C D 0 1 2 Corporate Headquarters: Minneapolis, Minnesota Ph: 1-800-632-2277	WIINNEAFOLIS, WIN 55455	BARR JCO	Cl	HANHASS	SEN, MN				STA	BILIZATION DETAILS	DWG. No. D-04	REV. No.

GRANULAR FILTER

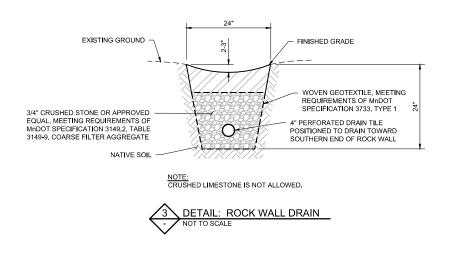




SCALE IN FEET

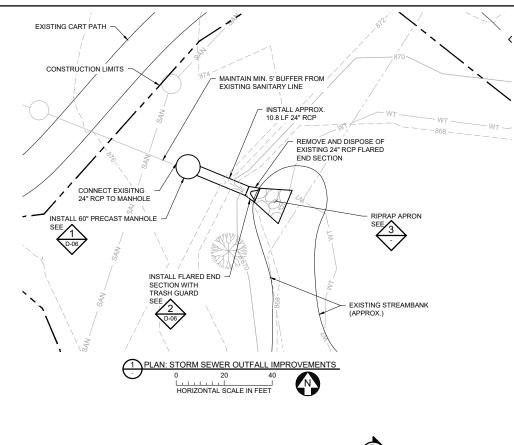


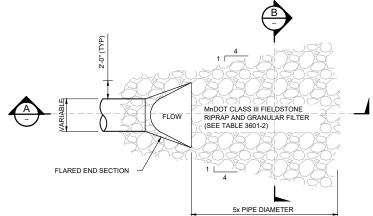
ROCK WALL RENDERING



ISSUED FOR BID

Fitzg	$\Box$	$\blacksquare$	$\bot$			I HEREBY CERTIFY THAT THIS PLAN, SPECIFICATION, OR REPORT WAS PREPARED BY ME OR UNDER MY DIRECT	CLIENT	07/15/20 08/06/20 05/11/21		Project Office:	Scale	AS SHOWN		MIDDLE RILEY CREEK STABILIZATION (PHASE 2)	BARR PROJECT No.	
. P.	$\vdash$	+	+	-		SUPERVISION AND THAT I AM A DULY LICENSED	CONSTRUCTION	06/25/21		BARR ENGINEERING CO.	Date	06/25/2021	DILEV DUDO ATODY DI LIEE ODEEK WD		23/27-0053	3.14
<u> </u>	$\vdash$	+	+	1		STATE OF MINNESOTA.	PERMITTING	03/12/21	RARE	4300 MARKETPOINTE DRIVE	Drawn	EPF	RILEY PURGATORY BLUFF CREEK WD	EDEN PRAIRIE, MN	CLIENT PROJECT No.	).
USE						PRINTED NAME JESSICA OLSON			DAKK	MINNEAPOLIS, MN 55435	Checked	SAB2	CHANHASSEN, MN	ROCK WALL DETAILS	1	
	0 E	PF SA	32 JCC	06/25/2021	ISSUED FOR BID	SIGNATURE Q- GIOL-	RELEASED	A B C D 0 1 2	Corporate Headquarters:	Ph: 1-800-632-2277 Fax: (952) 832-2601	Designed	BARR	0	NOOK WALL DETAILS	DWG. No.	REV. No.
Š Š	NO. E	BY CH	K. APP	. DATE	REVISION DESCRIPTION	DATE 06/25/2021 LICENSE # 43102	TO/FOR	DATE RELEASED	Ph: 1-800-632-2277	Fax: (952) 832-2601 www.barr.com	Approved	JCO			D-05	0





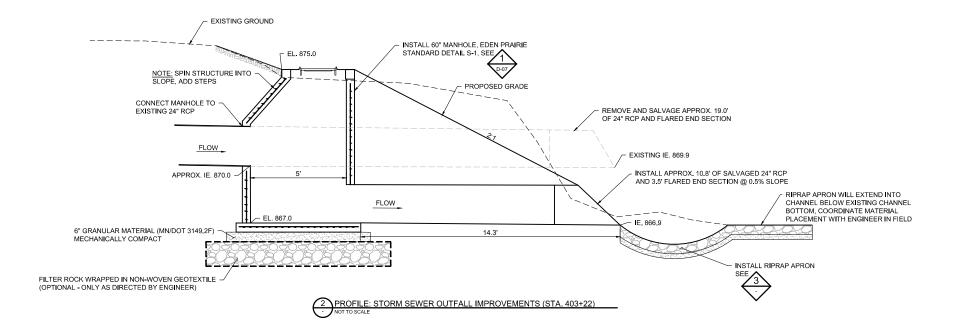
NOTES:

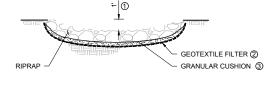
REQUIREMENTS FOR GEOTEXTILE TYPE, RIPRAP SIZE AND THICKNESS SHALL BE DESIGNATED IN THE

PIPE SIZES LARGER THAN THOSE SHOWN REQUIRE A SPECIAL DESIGN.

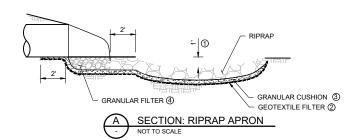
- ① FOR PIPES GREATER THAN OR EQUAL TO 30", USE 1.5'.
- 0 GEOTEXTILE FILTER, SPEC. 3733, SHALL COVER THE BOTTOM AND SIDES OF THE AREA EXCAVATED FOR THE RIPRAP.
- ③ GRANULAR FILTER, SPEC. 3601, USED AS A CUSHION LAYER. PLACE FILTER PER SPEC. 2511. THE CUSHION LAYER IS INCIDENTAL.
- 4 GRANULAR FILTER OR RIPRAP, SPEC. 3601, TO EXTEND UNDER ENTIRE OPEN PORTION OF PIPE APRON. DEPTH OF MATERIAL UNDER APRON SHALL MATCH RIPRAP DEPTH. WHEN USING RIPRAP, INCREASE RIPRAP QUANTITY ACCORDINGLY AND PLACE A 3" LAYER OF 1.5" CRUED ROCK UNDER THE APRON TO AID IN GRADING FOR APRON PLACEMENT. CRUSHED ROCK IS INCIDENTAL.

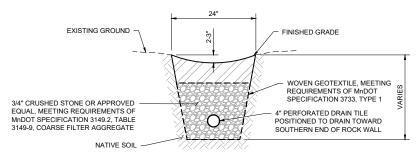






B SECTION: RIPRAP APRON
NOT TO SCALE






4 DETAIL: DRAIN TILE BEDDING
NOT TO SCALE

ISSUED FOR BID

e :																
Fitz	ш	$\bot$				I HEREBY CERTIFY THAT THIS PLAN, SPECIFICATION, OR REPORT WAS PREPARED BY ME OR LINDER MY DIRECT	CLIENT	07/15/20 08/06/20 05/11/21		Project Office:	Scale	AS SHOWN		MIDDLE RILEY CREEK STABILIZATION (PHASE 2)	BARR PROJECT No.	
σ.	ـــــــا ة					SUPERVISION AND THAT I AM A DULY LICENSED	BID	06/25/21		BARR ENGINEERING CO.	Date	06/25/2021		,	23/27-0053	3 14
<u>2</u>						PROFESSIONAL ENGINEER UNDER THE LAWS OF THE	CONSTRUCTION	v		4300 MARKETPOINTE DRIVE		00/20/2021	RILEY PURGATORY BLUFF CREEK WD	EDEN PRAIRIE. MN		
ш.		_	-			STATE OF MINNESOTA.	DEDMITTING	00/40/04		4300 WARRETFOINTE DRIVE	Drawn	EPF	KILET PURGATURT BLUFF CREEK WD	EDEN FRANCE, WIN	CLIENT PROJECT No.	<i>)</i> .
£ .							PERMITTING			Suite 200	01 1 1				4	
SS .						PRINTED NAME JESSICA OLSON				MINNEAPOLIS, MN 55435	Checked	SAB2	CHANHASSEN, MN	OUTLET IMPROVEMENT DETAILS		
8	0 E	PF SAB2	JCO 0	6/25/2021		CICHATURE O GHOL	RELEASED	A B C D 0	1 2 Corporate Headquart	Ph: 1-800-632-2277 Fax: (952) 832-2601	Designed	BARR	OT IT AT IT ROOLLY, MIT	OUTLET IMPROVEMENT DETAILS	DWG. No.	REV. No
₹ '						SIGNATURE			Minneapolis, Minneso	a Fax: (952) 832-2601					D 00	١ ۾
0	NO. E	BY CHK.	APP.	DATE	REVISION DESCRIPTION	DATE06/25/2021LICENSE #43102	TO/FOR	DATE RELEASED	Ph: 1-800-632-2277	www.barr.com	Approved	JCO			D-06	0
								•								

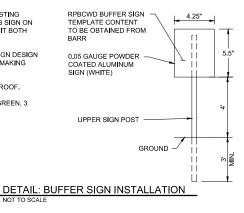
PLAN

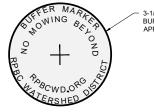
SECTION B-B



#### NOTES:

- 1. SIGNS TO BE INSTALLED AT LOCATIONS ON SHEET C-04.
- 2. SIGNS TO BE ADDED TO EXISTING POSTS RELOCATE EXISTING SIGN ON POSTS AS NECESSARY TO FIT BOTH
- CONTRACTOR TO OBTAIN SIGN DESIGN FROM ENGINEER PRIOR TO MAKING
- 4. BOLTS SHALL BE TAMPER PROOF.
- 5. POSTS SHALL BE PAINTED GREEN, 3





3-1/4" DOMED ALUMINUM BUFFER MARKER OR APPROVED EQUAL

#### NOTES:

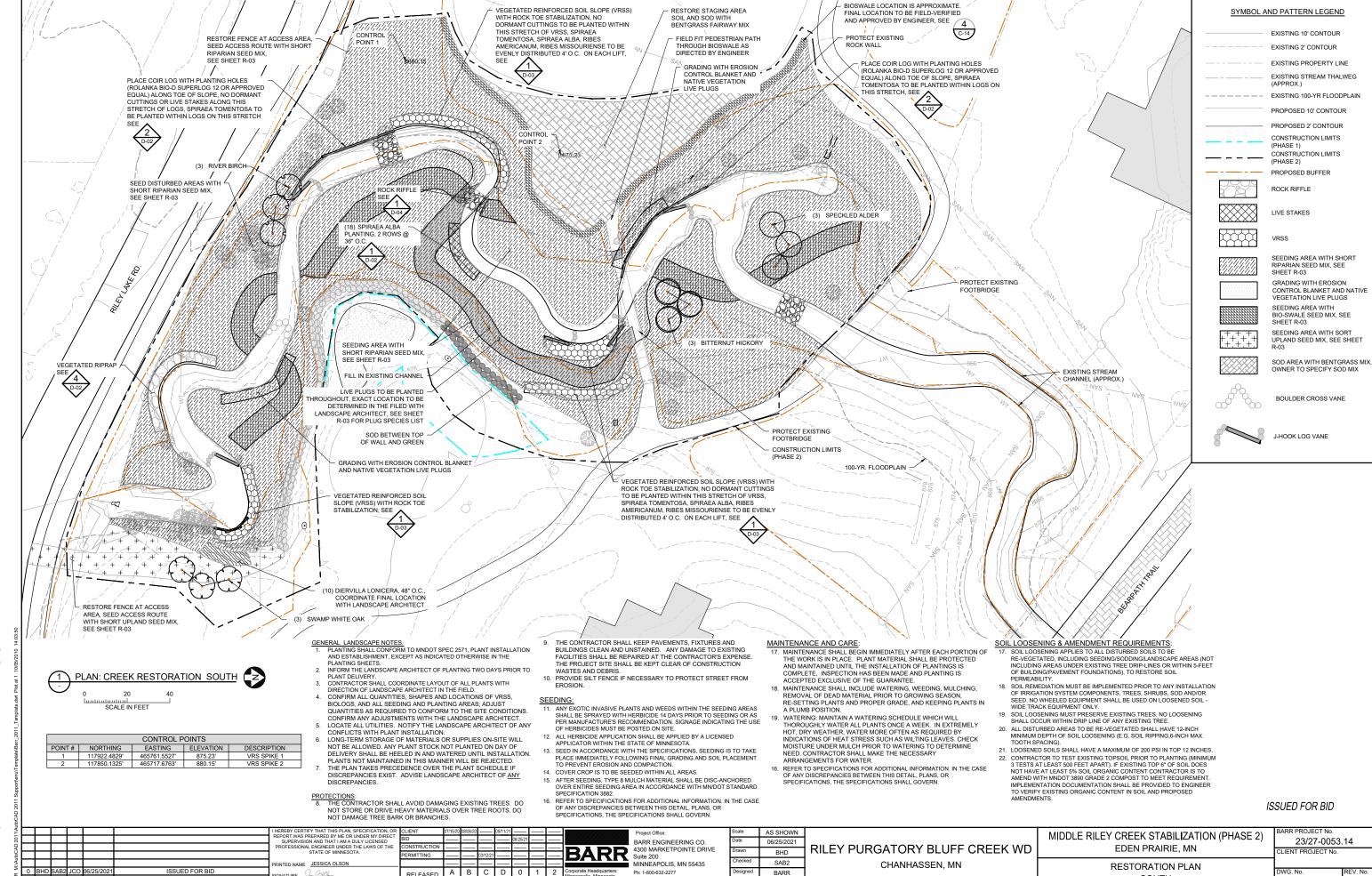
- BUFFER MAKER TO BE IDENTIFIED WITH A DURABLE MARKER OR CAP BEARING INFORMATION SHOWN ON DETAIL WITH A MINIMUM DIAMETER OF 3 INCHES.
- BUFFER MARKER TO BE COMPOSED OF A DURABLE MATERIAL.
   BUFFER MARKER TO DETECTABLE WITH CONVENTIONAL
- INSTRUMENTS FOR FINDING FERROUS OR MAGNETIC
- OBJECTS.

  4. BUFFER MARKER TO BE INSTALLED FLUSH TO THE GROUND SURFACE.
- 5. BUFFER MARKER TO BE MOUNTED TO A BURIED PIECE OF REBAR WITH A MINIMUM LENGTH OF 18 INCHES AND A MINIMUM DIAMETER OF 1/2 INCH (#4 REBAR IS ACCEPTABLE).

DETAIL: FLUSH MOUNT BUFFER MARKERS

ISSUED FOR BID

REBY CERTIFY THAT THIS PLAN, SPECIFICATION, O PORT WAS PREPARED BY ME OR UNDER MY DIREC' SUPERVISION AND THAT I AM A DULY LICENSED ROFESSIONAL ENGINEER UNDER THE LAWS OF THE AS SHOWN MIDDLE RILEY CREEK STABILIZATION (PHASE 2) 23/27-0053.14 BARR ENGINEERING CO. 06/25/2021 EDEN PRAIRIE, MN RILEY PURGATORY BLUFF CREEK WD **BARR** 4300 MARKETPOINTE DRIVE LIENT PROJECT No. EPF Suite 200 SAB2 CHANHASSEN, MN RINTED NAME JESSICA OLSON **OUTLET IMPROVEMENT DETAILS** A B C D 0 1 2 BARR RELEASED REVISION DESCRIPTION D-07 0 JCO DATE 06/25/2021 LICENSE # 43102



JCO

SOUTH

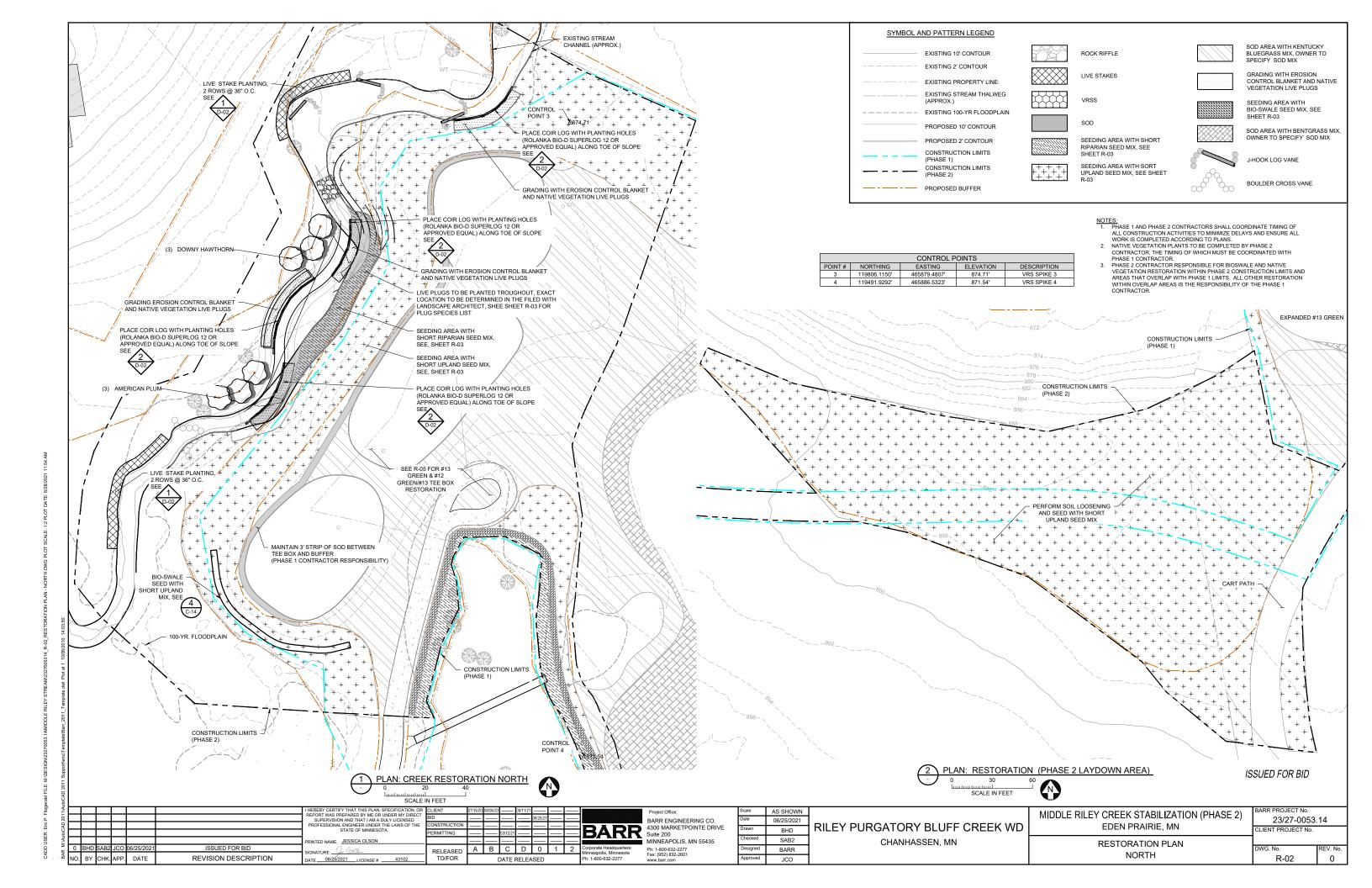
R-01

CADD USER: Erie P. Fitzgerald FILE: M:DESIGN/23270063.14MIDDLE RILEY STREAM/2327006314\_R-01\_RESTORATION PLAN - SOUTH DWG PLOT SCALE: 1.2 PLOT

REVISION DESCRIPTION

ATE 06/25/2021 LICENSE # \_\_

43102



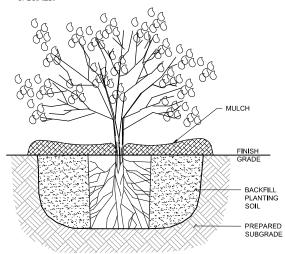
- NOTES:

  1. PREPARE PLANTING SOIL PER PLAN AND AS SPECIFIED.

  2. PROVIDE AND INSTALL PLANTS PER PLANTING SCHEDULE.

  3. DIG PLANT HOLES 18" MIN. LARGER THAN ROOT MASS, ALL SIDES.

  4. SET SHRUB ON LIGHTLY FIRMED BACKFILL SOIL AT THE SAME DEPTH GROWN IN THE NUMBER DAY. THE NURSERY.
- BACKFILL WITH PLANTING SOIL. FIRM SOIL AROUND ROOT MASS TO MAINTAIN PLUMB AND ENSURE NO AIR GAPS IN SOIL REMAIN.
   CONSTRUCT 3" WATERING BASIN. THOROUGHLY WATER WITHIN 3 HOURS OF
- PLANTING.
- PLAVING.
  APPLY MULCH OVER SOIL SURFACE (SOIL PREPARED AS PER PLAN).
  NO MULCH SHALL BE ALLOWED TO BE IN CONTACT WITH PLANT.
  NOTIFY OWNER FOR ALL INSPECTIONS FOR PLANTING AND REPLACEMENTS, AS SPECIFIED.





- NOTES:

  1. PREPARE PLANTING SOIL PER PLAN AND AS SPECIFIED.

  2. PROVIDE AND INSTALL PLANTS PER PLANTING SCHEDULE.

  3. DIG PLANTING HOLES 18" MIN. LARGER THAN ROOT MASS, ALL SIDES.

  4. SET PERENNAL OR GRASS ON LIGHTLY FIRMED BACKFILL SOIL AT THE SAME DEPTH GROWN IN THE NURSERY.

  5. BACKFILL WITH PLANTING SOIL. FIRM SOIL AROUND ROOT MASS TO MAINTAIN PLUMB AND ENSURE NO AIR GAPS IN SOIL REMAIN.

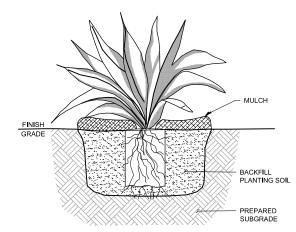
  6. CONSTRUCT 3" WATERING BASIN. THOROUGHLY WATER WITHIN 3 HOURS OF PLANTING.
- PLANTING.

- PLANTING.

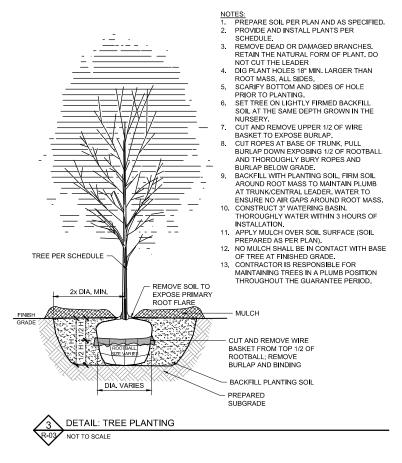
  APPLY MULCH OVER SOIL SURFACE (SOIL PREPARED AS PER PLAN).

  NO MULCH SHALL BE ALLOWED TO BE IN CONTACT WITH PLANT.

  NOTIFY OWNER FOR ALL INSPECTIONS FOR PLANTING AND REPLACEMENTS, AS SPECIFIED.







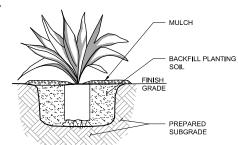
- NOTES:

  1. EXCAVATE HOLE 3 TIMES WIDTH OF ROOTBALL.

  2. BREAK BOTTOM OF ROOTBALL TO LOOSEN ROOTS.
- 2. BREAR BOTTOM OF RODI BALL TO LOUSEN ROUS:

  3. PLANT THROUGH MULCH AND EROSION CONTROL BLANKET, ALIGNING TOP OF ROOTBALL EVEN WITH SOIL FINISH GRADE, FIRM SOIL TO ENSURE GOOD CONTACT WITH ROOTS.

  4. WATER THOROUGHLY AFTER PLANTING.
- 5. SEE SPECIFICATIONS FOR FURTHER INSTRUCTION REGARDING PLANTING LAYOUT AND





Middle Riley Creek Short Upland Mix

Common Name	Scientific Name	PLS Rate (Ildae)	% of Min (by weight)
Sideouts Gorna	Honteliaia vartipendula	314	7·1°«
Plac Gama	Bottelowa graethy	2.50	5100
Paple Love Glass	Energiestes spectability	111/3	1170
June Chass	Kocleria macrantha	0.25	115%
Fowl PLograss	Pou palusiro	0.04	11160
Little Ploestein	S. Anzae byruani seo parum	100	8 1ºu
Frante Dropseed	Sporabolies heteralejas	0.94	1 000
	Grasses Subtotal	10.59	21%
Porcopine Sedge	Caree by tors ma	0.04	11,5% o
Long-beaked Sedge	Carex sprengelit	0.18	0.3%
Prown Fox Sodge	Carex entperonden	0.24	1150 a
	Sedges & Rushes Subtotal	0.66	1%
Canada Anemone	Ingmore gangalgusis		11.2%
Columbiate	Ayntlegia vanadensis	100	111%
Durintly Millowed	4scJeptus raberosa	1006	11100
Whorksi Milkwessi	ly Jepany verticillara	0.00	11160
Partridge Pea	Chamaeerista faseiculata	19	1.00
Puple France "Note:	United programant	0.00	11100
Nanow-Leave-D Oneflower	bs hinacoa angustifaba		0.00%
Prome Minnig Star	Listers py enostachy a	0.02	11070
Wiki Dipine	Lupinus pergonis	0.30	11600
Sported Bee Born	Monardo provetata	0.01	11160
Large-flowered Decastrongue	Penstemon grandolicans	0.00	11100
Plack-Pyel Sosan	Padhes kia huta	0.11	112%
Aronotic aster	Symphyoteselium ablansyfatoan	0.00	11  %
Asia's Rife	Егрікала упуштала	0.90	1.00
Prane Spalerwort	Tradescantia Frantesta	mg	11170
Golden Niesender	Аста инкел	0.3	11.4%
	Forths Subtotal	3.15	6%
outs	Avena sativa	35	1, 18 <sub>4</sub>
	Cover Crop Subtotal	35	70.9%
	Total	49,40	100%

111	er ala.	C	3.15.

Содыция Харие	Scientific Name	PLS Rate (lb/ac)	% of Ni (by weight)
Blue China	Bantelona graedis	2.9.	6.64
Ivory Sedge	Carexolstimoa	0.9	1.2%
Only-Styled Wood Sedge	Carex rosea	1.25	3.00
Flains Cyal Sedge	Caren Servior	1.9	3.000
Path Rosh	Janens temos	0.16	11.7%
Pomavkanu Sedge	Carex pensylvanica	0.75	1.8%
	Subtotal	6.60	16%
esus.	Avenu satista	35	8407 a
	Coser Crop Subtistal	35.00	84%
	Total	41.66	100%

Middle Riley Creek Short Riparian Mix

Common Name	Scientific Name	PLS Rate (lbs/ac)	% of Mi (by weight)
Place Fount virase	Calumagnostis canadensis	000	me <sub>o</sub>
Vigoria Wild Rye	Flymus reparents	IIN.	1.5%
Kattlesnake (has)	Обедены ганадения	0.12	11,30 0
Lowf Manna virasa	Olycema strtata	0.25	ii Pa
Kied Ca Grass	Learon myzondes	0.16	11,30 0
Switchgiass	Pantenn engatum	0.15	11,3%
howl Bhagnasa	Pria palastris	7.86	$\simeq 80^{4}\mathrm{n}$
Frante Cordgrass	Spartina pogtonala	100	2.3%
Parpletop	Pendons flavore	0.21	1169 g
	Gresses Subtotal	4.94	11.2%
Postly Sedge	Caretsomera	0.18	11.170
Porcopine Sedge	Caree by stem, one	1006	0.2%
Awl-Emited Sedigo	Carex stepato	0.17	11.400
Wesdsines	Scorpus experious	040	112%
	Sedges & Rushes Subtotal	0.54	1.2%
Stanada Amenione	Aremore canadensis	0.14	11,30 0
Poke Milkweed	Aschepius exaltatu	0.21	$1162\mu$
Swings Vallaveed	Asclepias invarinta	0.21	11250
Tommor: Peggartigks	Hulens frondera	1114	11144
Nanow Leave, D. Griotkowei	Echinacea angustikilia	0.16	11 (24
Plue Play his	Just very pendor	10.	2.3%
Mondow Phrane, Star	Leaters legality for	1104	0.125
Panne Blazing Star	Listen pyenostachya	004	11/9
hear Blue Lobelia	Labelai systatitica	0003	11100
Monkey Flower	Miniality (inspires	991	11   9 4
Wild Regumot	Manarda fisudosa	0.00	11   %
Virginiae monistani mini	Pysnauthernun vorginsaum	0.12	$11.82_{10}$
Willew Aster	Symphy ourseliam pracalitim	0.16	11.7%
Solden Nescoders	Zizia inwen	0.42	1.00
	Forbs Subtotal	2.75	6.4%
sits	Ivena sativa	35	81:64
	Cover Crop Subtotal	35	\$1.0%
	Total	43.23	100%

D. e. maial	Dina
Perennial	Taug

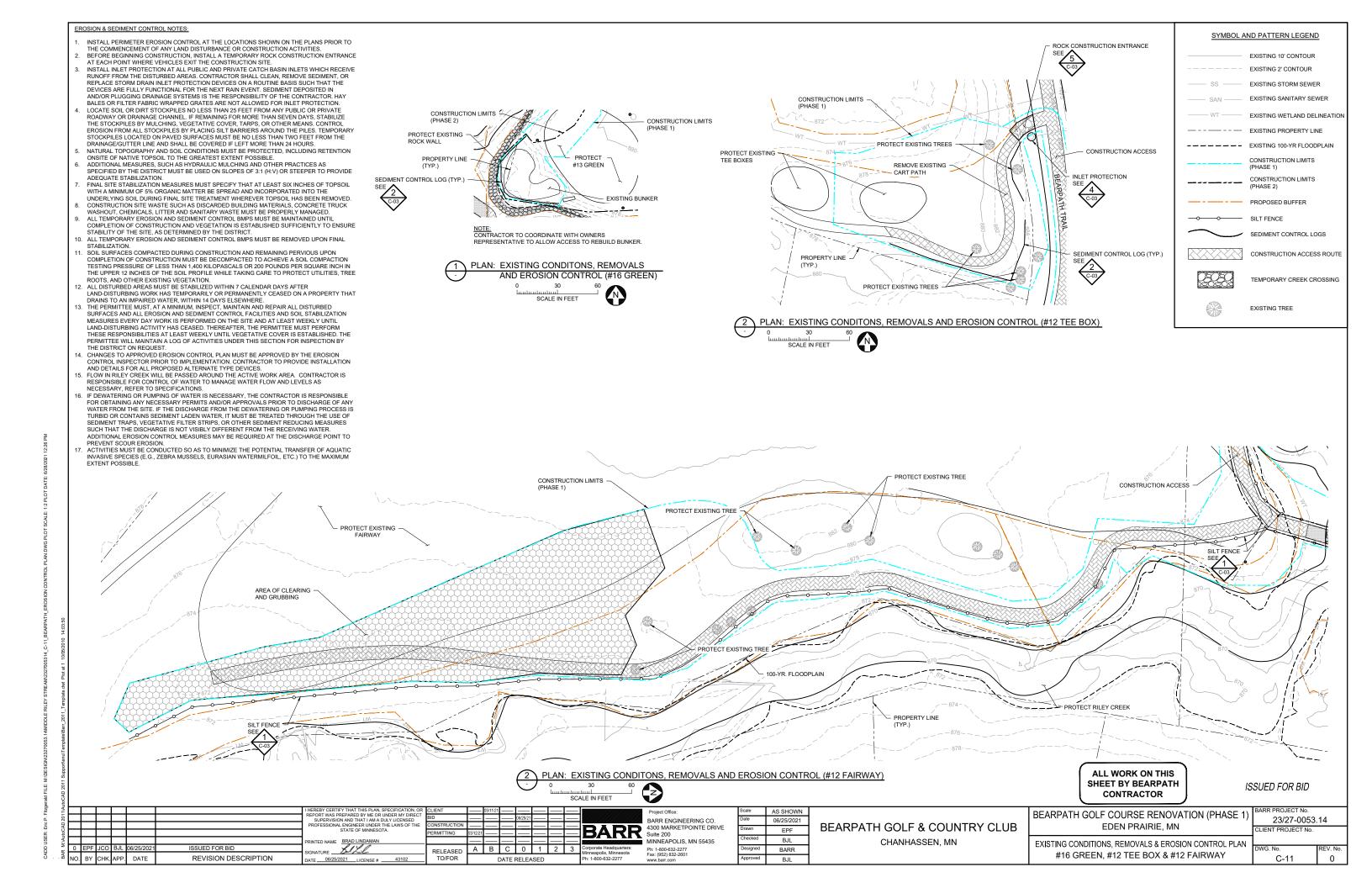
Common Name	Scientific Name	Quantity	Spacing	Size
Sweet Flag	Acorus americanus	43	field Fit	Plug
Butterfly Milkweed	Asriepin tuberasa	36	Field Fit	Plug
Swamp M1 kweed	Ascieptas incarnara	48	Field Fit	Plug
Willowhite Indigo	Boptisia alba	24	Field Fit	Flug
Porcupi ne Serige	Carex hystericina	120	Sigld Fit	Plug
Lake Sedge	Carex lacustris	120	Freld Fit	Plug
Pennsylvania Sedge	Carex pensylvanica	188	Field I 't	Plug
Sprengel's Sedge	Carex sprengehi	60	Field Fit	Plug
Common Fox Sedge	Corex stigata	200	Field Fit	Plug
Fox Sedge	Carex verisinoidea	120	Sigld Fit	Plug
Turtlehead	Cheione glabra	82	Freld F t	Plug
Prairie Coreopsis	Coreopsis paimota	36	Field I 't	Plug
Sneezeweed	Helenium autominale	7.4	Field Fit	Plug
Bue Flagins	Iris versicolor	120	Field Fit	Plug
Meadow Biazing Star	Catris rigulistylis	36	Field Fit	Plug
Dotted Blazing Star	Liatris punctata	24	Field Fit	Plug
Cardinal Flower	(obelia cardinalis	48	Sield Fit	Plug
Great Blue Lobelia	Lobelia siphilitica	84	Field fit	Plug
Wild Jupine	Lupinus perennis	60	Field Fit	Plug
Sported Bee Ballin	Monarda punctata	74	Field Fit	Plug
Foxglove Seardtongue	Pensternas digitaiis	48	Field Fit	Plug
Wild Blue Phlox	Phiex divaritata	48	Sigld Fit	Plug
Mountain Mint	Pycnantheman) virginianum	42	Field Fit	Plug
Little Bluestern	Schlachyrium scoparium	200	Field Fit	Plug
Giant Burneed	Sparganium eurycarpum	74	Field Fit	Plug
Cord Grass	Spartina pectinala	60	Field Fit	Plug
Aromatic Aster	Symphyetr:chum obiong:folium	36	Sigld Fit	Plug
Ohio Spiderwort	tradescantia oniensis	48	Field I 't	Plug
:	Tota	1 2000		

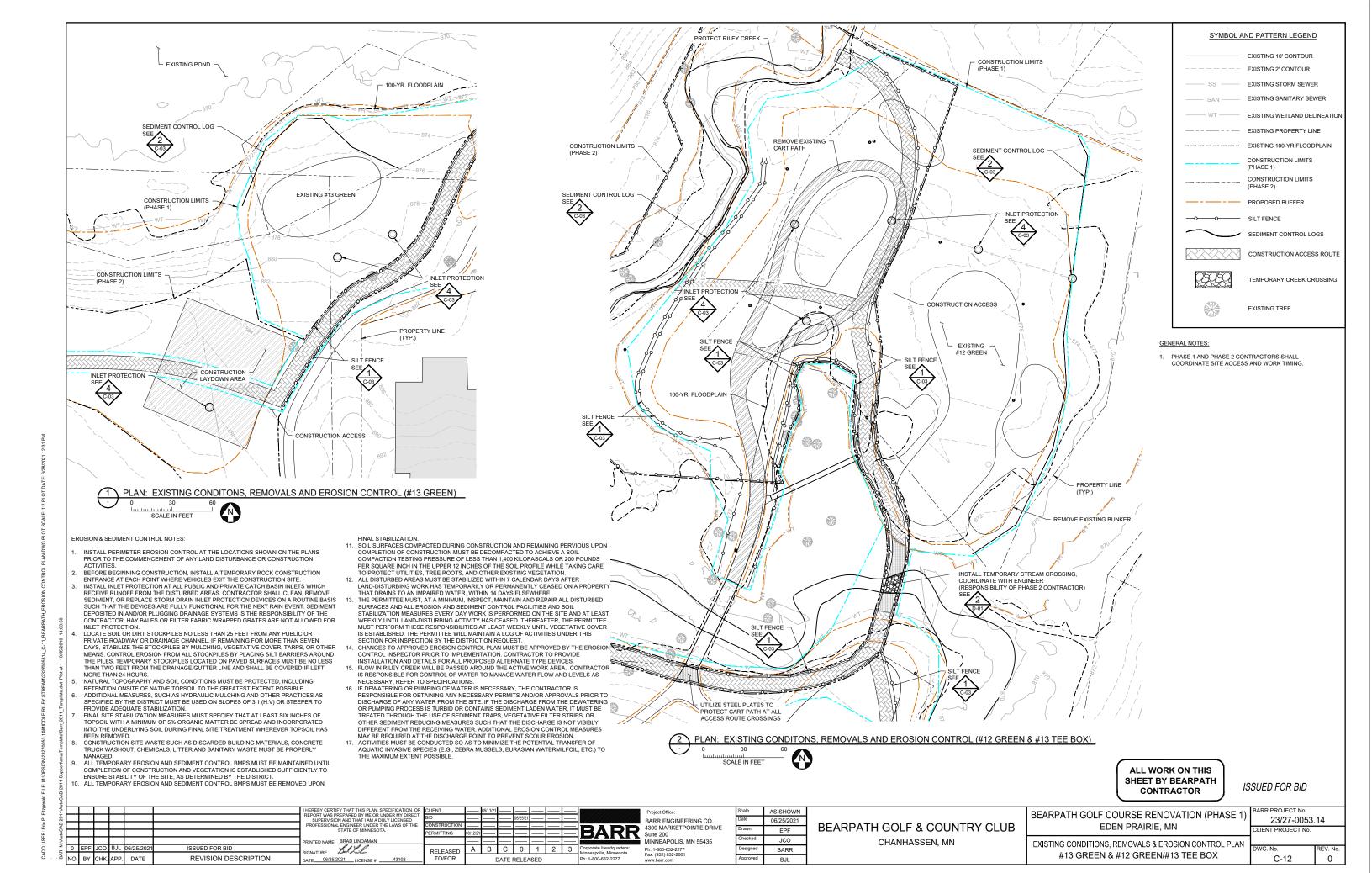
T	rec	١

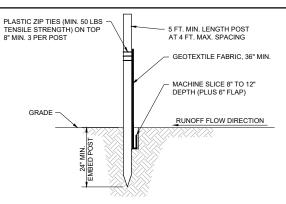
Common Name	Scientific Name	Quantity	Spacing	Size
Speckled Alder	Alners rugosa	3	Per Plan	# 10 Pct
River Birch	Betula nigra	3	Per Plan	# 10 Pot
Bilternul Hickory	Cary cardifornis	3	Per Plan	≠ 10 Pct
Downy Hawthorne	Cratacqus mollis	3	Per Plan	# 10 Pct
American Pium	Prunus americana	3	Per Plan	# 10 Pot
Swamp White Oak	Quercus bicalor	3	Per Plan	# 10 Pct

ISSUED FOR BID

, ₹		$\bot$			I HEREBY CERTIFY THAT THIS PLAN, SPECIFICATION, OR	CLIENT	07/15/20 08/06/20 05/11/21		Project Office:	Scale	AS SHOWN		MIDDLE RILEY CREEK STABILIZATION (PHASE 2)	BARR PROJECT No.	
0.20	+	+	$\rightarrow$		SUPERVISION AND THAT I AM A DULY LICENSED	BID			BARR ENGINEERING CO.	Date	06/25/2021			23/70-0053.	.29
oc A	-	+ +	+ +		STATE OF MINNESOTA.	PERMITTING	03/12/21	RARR	4300 MARKETPOINTE DRIVE	Drawn	BHD	RILEY PURGATORY BLUFF CREEK WD	EDEN PRAIRIE, MN	CLIENT PROJECT No.	
:\Ant					PRINTED NAME JESSICA OLSON			BAIN	MINNEAPOLIS, MN 55435	Checked	SAB2	CHANHASSEN, MN	RESTORATION DETAILS	1	
≥	0 BH	HD SAB2 J	CO 06/25/2021	ISSUED FOR BID	SIGNATURE Q. CHOL.	RELEASED	A B C D 0 1 2	Corporate Headquarters:	Ph: 1-800-632-2277	Designed	BARR	01 % 441 % (SOLIA, MIN	RESTORATION DETAILS	DWG. No.	REV. No.
≦	NO. B	Y CHK.	PP. DATE	REVISION DESCRIPTION	DATE 06/25/2021 LICENSE # 43102	TO/FOR	DATE RELEASED	Ph: 1-800-632-2277	Fax: (952) 832-2601 www.barr.com	Approved	JCO			R-03	0





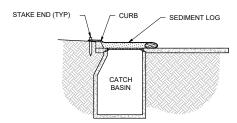


## DOWNSTREAM VIEW

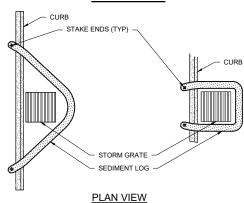
#### SECTION VIEW

- SILT FENCE SHALL BE INSTALLED PRIOR TO ANY GRADING WORK IN THE AREA TO BE PROTECTED AND SHALL BE MAINTAINED THROUGHOUT THE CONSTRUCTION PERIOD. SILT FENCE AND ANY ACCUMULATED SEDIMENT SHALL BE REMOVED IN CONJUNCTION WITH THE FINAL GRADING AND SITE STABILIZATION.
- 2. SILT FENCE INSTALLATION AND MATERIALS SHALL MEET THE REQUIREMENTS OF MN/DOT SPECIFICATIONS 2573 AND 3886
- 3. NO HOLES OR GAPS SHALL BE PRESENT INJUNDER SILT FENCE. PREPARE AREA AS NEEDED TO SMOOTH SURFACE OR REMOVE DEBRIS.
- 4. WHEN SEDIMENT BUILD UP REACHES 1/3 OF FENCE HEIGHT. THE SILT FENCE SHOULD BE REMOVED OR A SECOND SILT FENCE INSTALLED UPSTREAM OF THE EXISTING FENCE AT A SUITABLE DISTANCE
- 5. WHEN SPLICES ARE NECESSARY MAKE SPLICE AT POST ACCORDING TO SPLICE DETAIL. PLACE THE END POST OF THE SECOND FENCE INSIDE THE END POST OF THE FIRST FENCE. ROTATE BOTH POSTS TOGETHER AT LEAST 180 DEGREES TO CREATE A TIGHT SEAL WITH THE FABRIC MATERIAL. CUT THE FABRIC NEAR THE BOTTOM OF THE POSTS TO ACCOMMODATE THE 6 INCH FLAP. THEN DRIVE BOTH POSTS AND BURY THE FLAP. COMPACT BACKFILL.





# SECTION VIEW



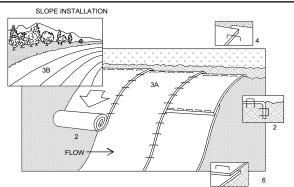
#### NOTES

- INLET PROTECTION SHALL BE INSTALLED PRIOR TO ANY GRADING WORK IN THE AREA TO BE PROTECTED OR IMMEDIATELY FOLLOWING CATCHBASIN INSTALLATION, AND SHALL BE MAINTAINED THROUGHOUT THE CONSTRUCTION PERIOD.
- MATERIALS SHALL BE SUFFICIENT TO ALLOW FLOW WHILE BLOCKING SEDIMENT. NO HOLES OR GAPS SHALL BE PRESENT IN/UNDER SEDIMENT LOG.
- 3. INLET PROTECTION SHALL BE CLEANED AS REQUIRED.

ATE 06/25/2021 LICENSE # \_

4. MATERIALS AND ANY ACCUMULATED SEDIMENT SHALL BE REMOVED IN CONJUNCTION WITH THE FINAL GRADING AND SITE STABILIZATION.

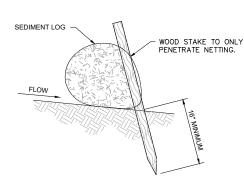


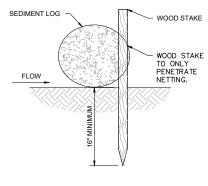


- REFER TO MANUFACTURER RECOMMENDATIONS FOR STAPLE PATTERNS FOR SLOPE INSTALLATIONS.
- PREPARE SOIL BY LOOSENING TOP 1-2 INCHES AND APPLY SEED (AND FERTILIZER WHERE REQUIRED) PRIOR TO INSTALLING BLANKETS. GROUND SHOULD BE SMOOTH AND FREE OF DEBRIS.
- BEGIN (A) AT THE TOP OF THE SLOPE AND ROLL THE BLANKETS DOWN OR (B) AT ONE END OF THE SLOPE AND ROLL THE BLANKETS HORIZONTALLY ACROSS THE SLOPE.
- 4. THE EDGES OF PARALLEL BLANKETS MUST BE STAPLED WITH APPROXIMATELY 6" OVERLAP, WITH THE
- 5. WHEN BLANKETS MUST BE SPLICED DOWN THE SLOPE, PLACE BLANKETS END OVER END (SHINGLE STYLE) WITH APPROXIMATELY 6" OVERLAP. STAPLE THROUGH OVERLAPPED AREA, APPROXIMATELY
- 6. BLANKET MATERIALS SHALL BE AS SPECIFIED OR AS APPROVED BY ENGINEER

NOTES:

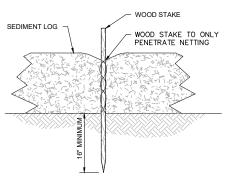


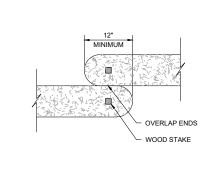




SIDE VIEW ON SLOPE







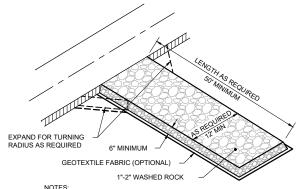
FRONT VIEW

## **TOP VIEW**

#### NOTES:

- 1. INSTALL SEDIMENT LOG ALONG CONTOURS (CONSTANT ELEVATION).
- 2. NO GAPS SHALL BE PRESENT UNDER SEDIMENT LOG. PREPARE AREA AS NEEDED TO SMOOTH SURFACE OR REMOVE DEBRIS.
- 3. REMOVE ACCUMULATED SEDIMENT WHEN REACHING 1/3 OF LOG HEIGHT.
- 4. MAINTAIN SEDIMENT LOG THROUGHOUT THE CONSTRUCTION PERIOD AND REPAIR OR REPLACED AS REQUIRED.





# NOTES:

- 1. MAINTAIN ENTRANCE THROUGHOUT THE CONSTRUCTION PERIOD AND REPAIR OR REPLACE AS REQUIRED TO PREVENT TRACKING
- 2. REMOVE ENTRANCE IN CONJUNCTION WITH FINAL GRADING AND SITE STABILIZATION.

DETAIL: CONSTRUCTION ENTRANCE - ROCK

AS SHOWN

**ALL WORK ON THIS** SHEET BY BEARPATH CONTRACTOR

ISSUED FOR BID

SSUED FOR BID REVISION DESCRIPTION

STATE OF MINNESOTA BRAD LINDA

RELEASED 43102

BARR ENGINEERING CO. 4300 MARKETPOINTE DRIVE Suite 200 MINNEAPOLIS, MN 55435

06/25/2021 EPF JCO BARR

BEARPATH GOLF & COUNTRY CLUB CHANHASSEN, MN

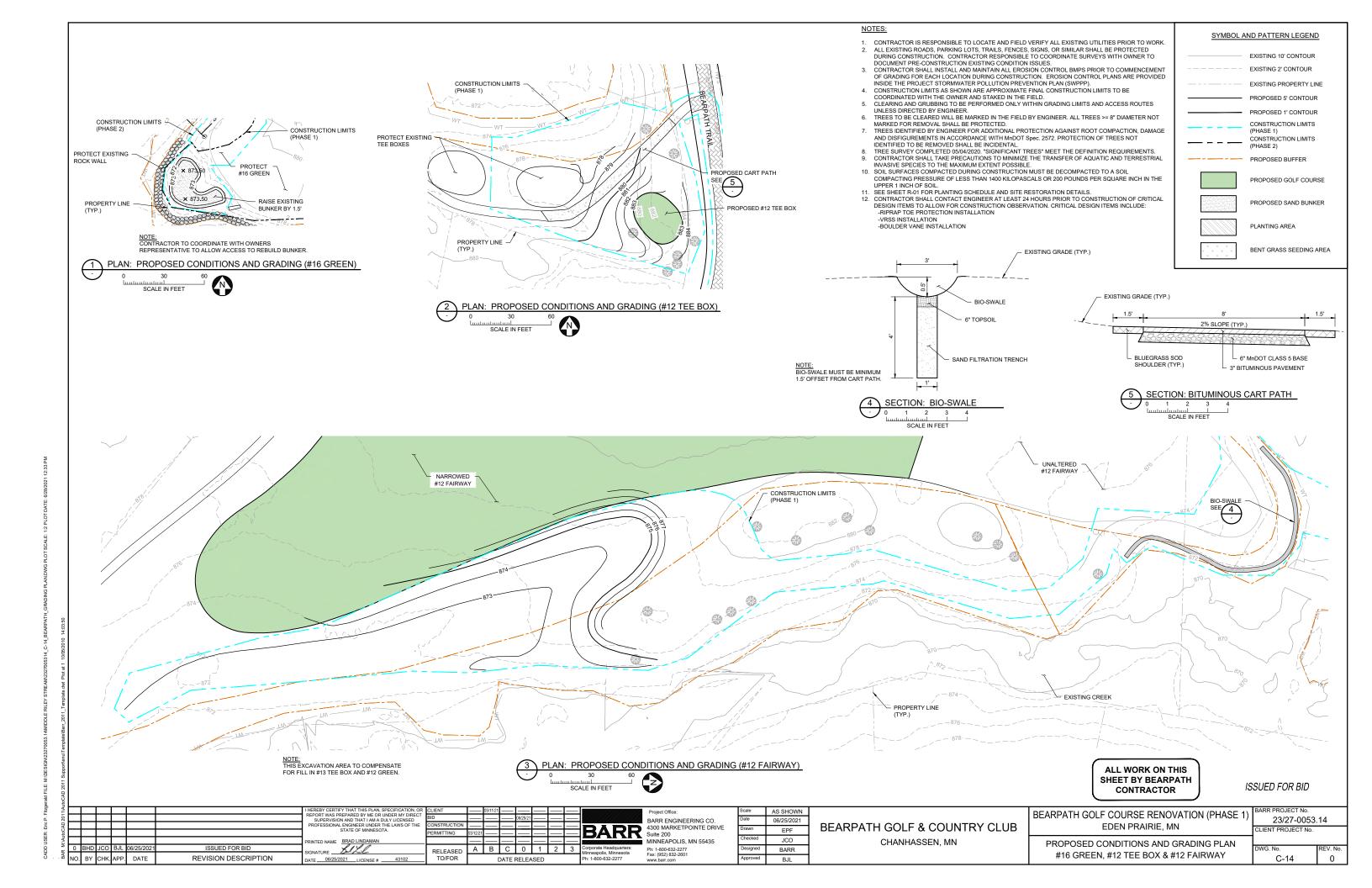
BEARPATH GOLF COURSE RENOVATION (PHASE 1) EDEN PRAIRIE, MN

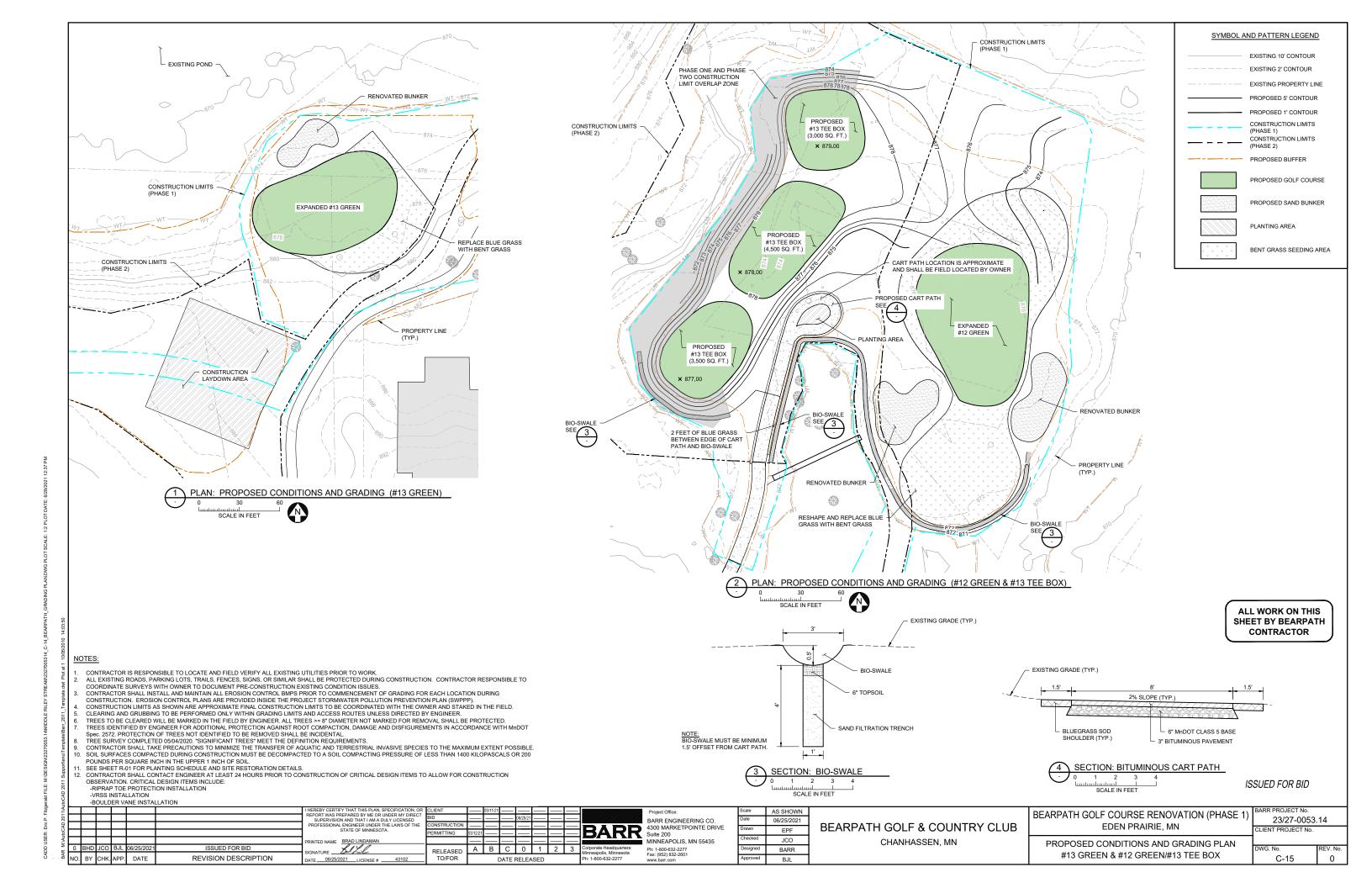
23/27-0053.14 LIENT PROJECT No

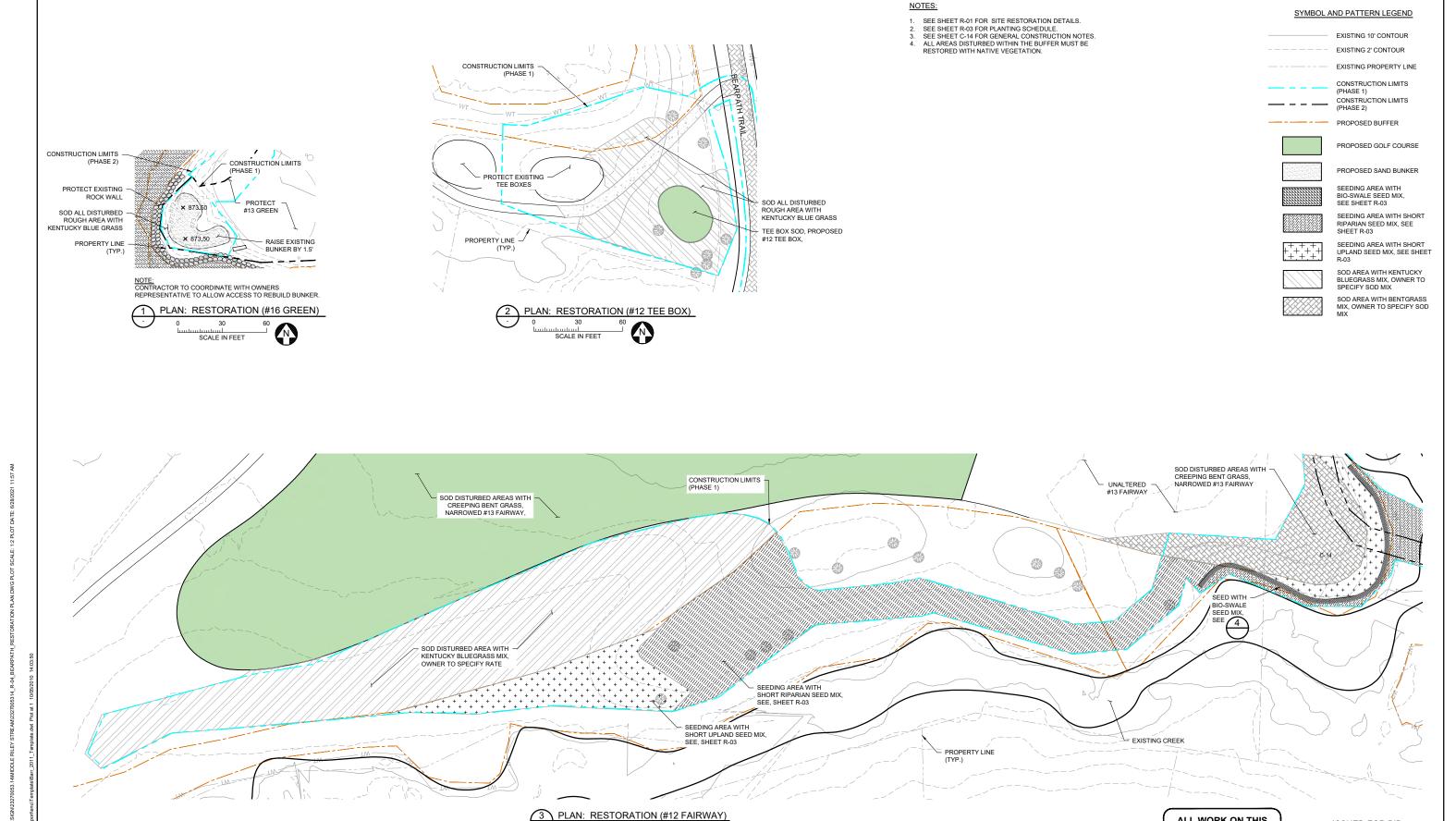
PORT WAS PREPARED BY ME OR UNDER MY DIREC SUPERVISION AND THAT I AM A DULY LICENSED ROSESSIONAL ENGINEER LINDER THE LAWS OF TH

**EROSION CONTROL DETAILS** 

C-13







A B C 0 1 2 3

REBY CERTIFY THAT THIS PLAN, SPECIFICATION, O PORT WAS PREPARED BY ME OR UNDER MY DIREC' SUPERVISION AND THAT I AM A DULY LICENSED ROFESSIONAL ENGINEER UNDER THE LAWS OF THE

RELEASED

RINTED NAME BRAD LINDA GNATURE

DATE \_\_\_\_06/25/2021 \_\_LICENSE # \_\_

ISSUED FOR BID

REVISION DESCRIPTION

BARR ENGINEERING CO. 4300 MARKETPOINTE DRIVE MINNEAPOLIS, MN 55435

AS SHOWN 06/25/2021 BHD JCO BARR

BEARPATH GOLF & COUNTRY CLUB CHANHASSEN, MN

BEARPATH GOLF COURSE RENOVATION (PHASE 1) EDEN PRAIRIE, MN

23/27-0053.14 LIENT PROJECT No.

ISSUED FOR BID

RESTORATION PLAN #16 GREEN, #12 TEE BOX & #12 FAIRWAY

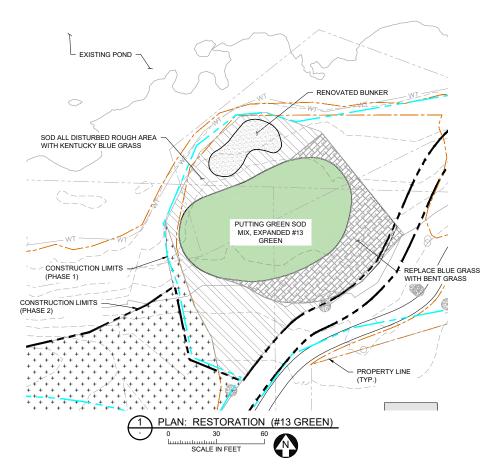
**ALL WORK ON THIS** 

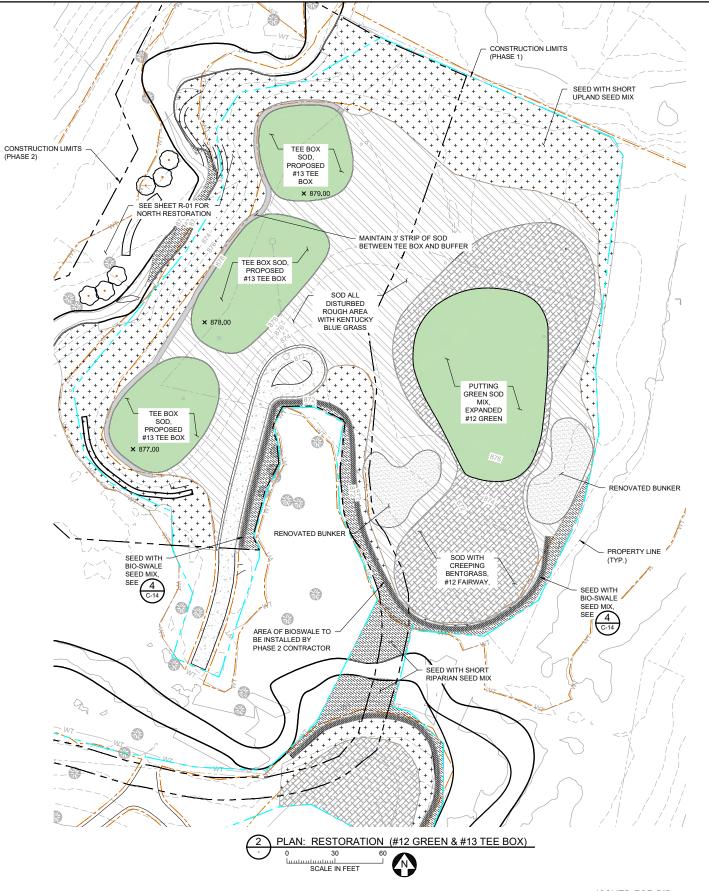
SHEET BY BEARPATH CONTRACTOR



- 1. SEE SHEET R-01 FOR SITE RESTORATION

- . SEE SHEET R-01 FOR SITE RESTORATION DETAILS.
  . SEE SHEET R-03 FOR PLANTING SCHEDULE.
  . SEE SHEET C-14 FOR GENERAL
  . CONSTRUCTION NOTES.
  . ALL AREAS DISTURBED WITHIN THE BUFFER MUST BE RESTORED WITH NATIVE VEGETATION.
  . PHASE 2 CONTRACTOR RESPONSIBLE FOR BIOSWALE AND NATIVE VEGETATION RESTORATION WITHIN PHASE 2
  . CONSTRUCTION LIMITS AND AREAS THAT OVERLAP WITH PHASE 1 LIMITS. ALL OTHER RESTORATION WITHIN OVERLAP AREAS IS THE RESPONSIBILITY OF THE PHASE 1 THE RESPONSIBILITY OF THE PHASE 1 CONTRACTOR.





ISSUED FOR BID

ISSUED FOR BID

REVISION DESCRIPTION

REBY CERTIFY THAT THIS PLAN, SPECIFICATION, O PORT WAS PREPARED BY ME OR UNDER MY DIREC' SUPERVISION AND THAT I AM A DULY LICENSED ROFESSIONAL ENGINEER UNDER THE LAWS OF THE RINTED NAME BRAD LINDA

ATE \_\_\_\_06/25/2021 \_\_ LICENSE # \_

A B C 0 1 2 3 RELEASED

AS SHOWN 06/25/2021 BARR ENGINEERING CO. 4300 MARKETPOINTE DRIVE EPF JCO MINNEAPOLIS, MN 55435 BARR

BEARPATH GOLF & COUNTRY CLUB CHANHASSEN, MN

BEARPATH GOLF COURSE RENOVATION (PHASE 1) EDEN PRAIRIE, MN RESTORATION PLAN #13 GREEN & #12 GREEN/#13 TEE BOX

23/27-0053.14 LIENT PROJECT No.

# **EXHIBIT D Maintenance Agreement**

Bearpath will be assigned the primary responsibility for Project inspection and maintenance of stream bank stabilization measure shown on Exhibit C according to the following inspection and maintenance procedure.

Bearpath will conduct an annual inspection of the Project during the growing season each year. All inspections will include the tasks listed below, along with any other visual observation necessary. In addition, stream bank erosion issues often develop following high flow events; therefore the inspection tasks listed below should also be performed following storm events exceeding a 10-year return period for storm events with durations of 12 hours or greater, as defined by Atlas 14 (3.96 inches) and as recorded at the National Weather Service station in Chanhassen.

- Inspect the condition of each of the stream bank protection locations throughout the Project Area. Criteria to note include but are not limited to the following:
  - o For areas with riprap protection, should note:
    - The general condition of the riprap.
    - Observed displacement of riprap material.
  - o For areas with rock vanes, log vanes, and cross vanes for bank protection, should note:
    - Displacement of boulders used to construct the vanes.
    - Potential undermining of the vanes due to scour immediately downstream of the vanes.
    - Flow patterns that appear to be eroding around the vane.
    - Any bank erosion within approximately 10 feet of the vane.
  - o For areas with vegetated reinforced soil slope (VRSS) for bank protection, should note:
    - The general condition of the VRSS (moved, rotted, etc.).
    - Any bank erosion within approximately 10 feet of the VRSS.
  - o For areas with planted coir log, should note:
    - The general condition of the coir log.
    - The survival rates of vegetative plantings.
    - Any scour behind the coir log.
    - Any bank erosion within approximately 10 feet of the coir log.
  - For areas with re-established vegetation, should note:
    - The general condition of seeded areas and vegetative plantings.
    - The survival rates of vegetative plantings.
    - The percent cover by grasses and forbs in seeded areas.
- Document significant bank erosion locations, as defined as areas with raw, unvegetated banks greater than approximately two feet tall and with bank angles steeper than approximately 45 degrees.
- Note any observed changes in the stream flow pattern or direction throughout the Project, and note other locations where bank protection may be required;
- Examine storm sewer outlets for undermining, blockage and scour at the outlet and erosion;
- Record location of accumulated debris, downed trees and branches that may adversely redirect the stream flow into the stream banks;
- Take photographs to document the inspection findings in the preceding inspection tasks.

The inspection results will be summarized in a brief inspection report

# Maintenance

Routine maintenance activities may include removal of fallen trees that may impede the flow of water, revegetating exposed soils, replacement of boulders for cross vanes, repair of displaced riprap and maintenance of buffer areas as identified through the inspection report. Maintenance will consist of activities to ensure that the flow of water is not impeded. All maintenance activities will comply with RPBCWD's standard buffer maintenance requirements as summarized below:

- Buffer vegetation must not be cultivated, cropped, pastured, mowed, fertilized, subject to the
  placement of mulch or yard waste, or otherwise disturbed, except for periodic cutting or
  burning that promotes the health of the buffer, actions to address disease or invasive species,
  mowing for purposes of public safety, temporary disturbance for placement or repair of buried
  utilities, or other actions to maintain or improve buffer quality and performance, each as
  approved by RPBCWD in advance in writing or when implemented pursuant to a written
  maintenance plan approved by RPBCWD.
- Diseased, noxious, invasive or otherwise hazardous trees or vegetation may be selectively removed from buffer areas and trees may be selectively pruned to maintain health.
- Pesticides and herbicides may be used in accordance with Minnesota Department of Agriculture rules and guidelines.
- No fill, debris or other material will be placed within a buffer.
- No structure or impervious cover (hard surface) may be created within a buffer area.

Routine Maintenance of the Project is defined as activities that will not require equipment that would adversely impact the Project area, as follows:

- Removing fallen trees that are causing bank erosion;
- Vegetation maintenance, such as vegetation replacement that does not require the use of heavy equipment within the Project area;
- Replacement of cross vane boulders and repair of displaced riprap.

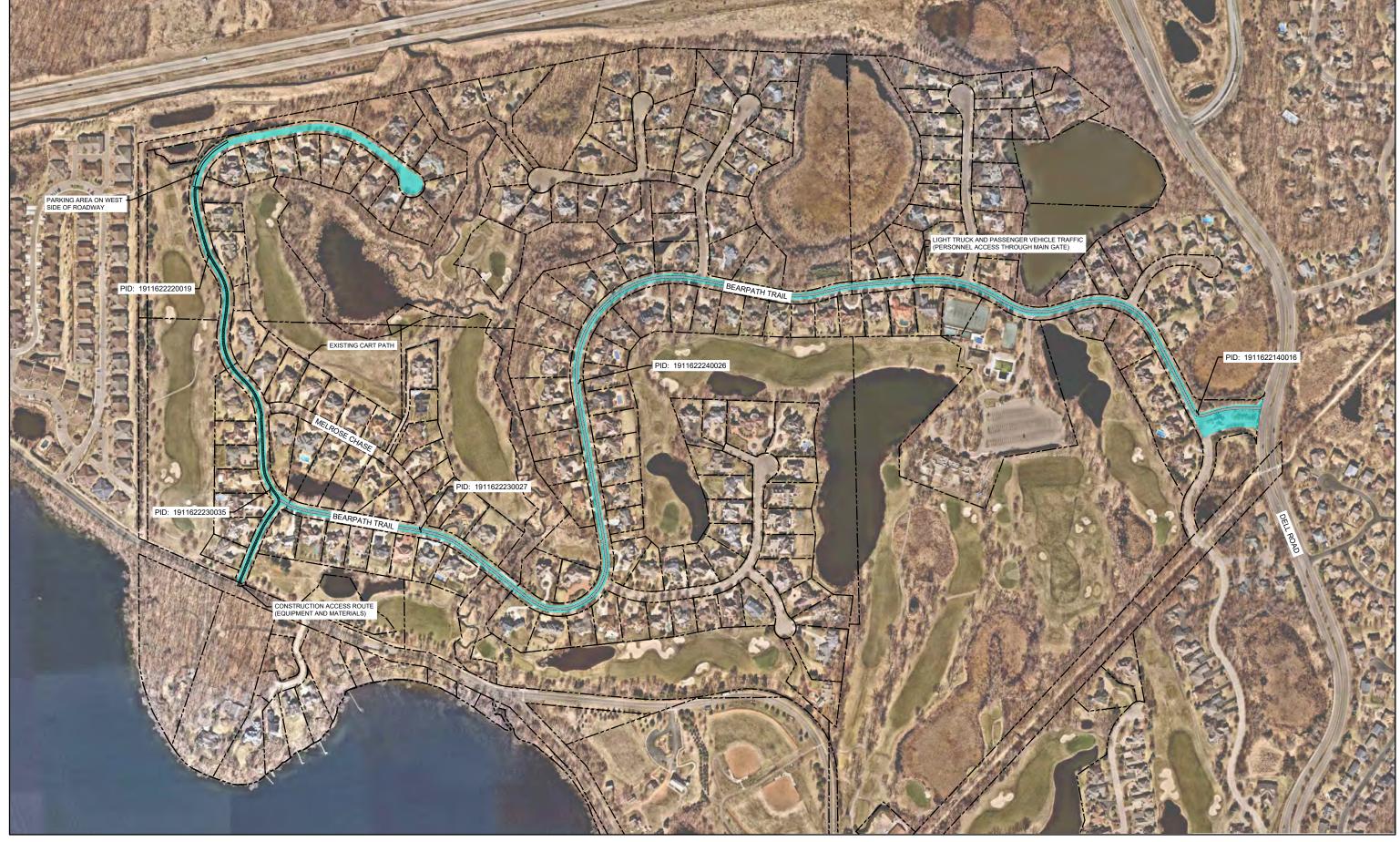
Routine Maintenance does not include reconstruction of failed toe and bank stabilization design elements requiring heavy equipment. Bearpath may solicit the RPBCWD for funding to address these non-Routine Maintenance repairs collaboratively.

Nonroutine maintenance needs and funding availability for nonroutine maintenance will be collaboratively reviewed by Bearpath and RPBCWD on an annual basis.

# **Annual report**

A brief Project inspection and maintenance report will be developed on or before January 31 of each year and shared with RPBCWD. The report will contain the following information:

- A summary of the inspection, including the presence or absence of any and all items specifically mentioned in the Inspections section above.
- Describe any maintenance activities completed for the previous 12-month period ending December 31, including dates and actions.
- A record of the location and quantity of any debris or fallen trees removed from Riley Creek.
- List the type and quantities of materials used to repair bank protection at any repair locations stabilized.









# Memorandum

**To:** RPBCWD Board of Managers

From: Jessica Olson

**Subject**: Middle Riley Creek Project - Request for additional engineering services budget

**Date:** July 28, 2021

**Project**: 23/27-0053.14 029B

# **Requested Board Action**

Barr requests that the RPBCWD Board of Managers consider authorizing Barr Engineering to spend an additional budget of \$49,000 for construction administration and observation services related to the Middle Riley Creek Stabilization Project.

In March 2020, the RPBCWD completed a feasibility study to identify cost effective stabilization options and recommendations for streambank erosion along Middle Riley Creek through the Bearpath community. The feasibility study recommended a set of alternatives to remeander the creek, stabilize eroding banks, raise the channel bed and create a reconnection to the floodplain. At the April 2020 Board meeting, the RPBCWD Board of Managers authorized final design and preparation of construction documents for the Middle Riley Creek stabilization project based on findings in the feasibility study, with the assumption that final design would be completed in 2020 and construction would take place over the winter of 2020/2021. Because the project is entirely on private property owned by Bearpath Golf and Country Club (Bearpath), the design process was completed in partnership with the Bearpath.

The original design and construction observation task order for \$112,900 plus expenses for permit fees and newspaper advertisements was authorized by the Board on April 1, 2020 with an anticipated construction being complete and the project closed out by early 2021. Several factors impacted the schedule that have resulted in an anticipated construction beginning a year later than the original anticipated timeline. Early on we had hoped to absorb these project delay costs and other items summarized below into the project without requesting additional budget but to no avail. As early as June 2020, we communicated with Administrator Bleser of additional work needed to complete the project (tree inventory, compilation of district survey data, additional survey needs). In September of 2020 and again in February 2021 Administrator Bleser was informed of foreseen design budget shortfalls due to extensive coordination efforts with the project partner, unanticipated design iterations, and additional site visits.

After extensive design and coordination efforts that have exceeded the original project expectations, we anticipated a budget shortfall would happen and included the following text in the June engineer's report: "Because of multiple design iterations, ongoing frequent coordination with Bearpath, unanticipated site visits

To: RPBCWD Board of Managers

From: Jessica Olson

Subject: Middle Riley Creek Project - Request for additional engineering services budget

Date: July 28, 2021

Page: 2

to address Bearpath questions and concerns, more than anticipated golf-course requested drawing and specification revisions, coordination and design/specification updates related to prairie establishment, significantly greater effort needed for creek and wetland buffer mapping/permitting, Barr taking on additional project coordination and management due to the prior administrator's departure, anticipated increased time required for additional coordination with Bearpath and construction observation (including an extended vegetation establishment period), Barr has nearly expended the entire authorized engineering budget and will be requesting additional funding for the project bidding and construction administration services. "

As of the June engineering services invoice (thru 6/31) there was \$87 left in Barr's authorized budget for this project (\$112,900+\$6,700+\$9,900= \$129,500, which is comprised of the original task order and Administrator authorized surveying and tree inventory work to date, respectively). Because the entire engineering design, coordination, and construction administration budget is exhausted, Barr is requesting additional project budget for the following reasons:

- Ongoing coordination with Bearpath has involved unanticipated site visits, additional design iterations, drawing and specification revisions, and coordination to address questions and concerns.
  - During the design phase of the project the original task order included up to three site visits and to date Barr has participated in six separate meetings.
  - Seven different drawing sets were provided to Bearpath for review and improved coordination with Bearpath's golf course designer (Nickalaus Group) rather than only the 60%, 90%, and 100% design phases.
  - Task Order 29B included three coordination meetings with Bearpath and/or other stakeholders. To date there have been at least nine coordination meetings discussing design elements, contractor coordination, permitting, project revisions, cooperative agreements, buffer requirements.
  - Extensive coordination related to the cooperative agreement including meetings and negotiations with Bearpath, the development of a draft maintenance plan, and exhibits.
- Creek and wetland buffer mapping and permitting required significantly more effort than anticipated because the buffer area was originally anticipated to be only the area adjacent to the creek stabilization. However, during the detailed design phase of the project, RPBCWD completed wetland delineations identifying additional wetland that would be disturbed by the project, thus requiring buffer to extend further than originally anticipated. Extra work included:
  - o Unanticipated permitting efforts to request variances from minimum buffer width and signage style because of site restrictions related to Beapath's course design.
  - Bearpath's willingness to expand buffer areas and prairie restoration areas to enhance resource protection along a larger creek reach and additional wetland areas.
  - O Development of a bioswale design element to help retain and treat runoff in areas not achieving the minimum buffer widths.
- Barr staff taking on additional project coordination and management activities related to the departure of the prior District Administrator.
- Because of extensive contractor coordination requirements, pavement condition tracking, concerns with site access, and 3-year vegetation management period, construction administration is anticipated to require more oversight and on-site presence than originally anticipated.

To: RPBCWD Board of Managers

From: Jessica Olson

Subject: Middle Riley Creek Project - Request for additional engineering services budget

Date: July 28, 2021

Page: 3

• During design it was discovered that the roadways to access the site are owned by the Bearpath homeowners association. This resulted in the need to coordinate the development of an access license with the HOA.

Task Order 29B anticipated roughly 730 hours for design and permitting but as of July 16 Barr had expended about 1,280 hours. The Task Order 29B allotted 120 hours for construction administration, which has not yet started, and we anticipate construction administration activities will take more time than originally scoped due to increased time required for coordination efforts with Bearpath and an extended vegetation establishment period.

Because the design, permitting, and coordination of the project required significantly more time than originally anticipated in order to facilitate the forward-movement of the project with the District's partner, additional budget is needed to complete construction administration services and close-out activities. The following table summarizes the approved budget, the amount spent as of June 30<sup>th</sup>, and anticipated additional budget to complete the engineering work associated with the Middle Riley Creek Stabilization Project design and construction administration (Task Order 29B). Approximately \$13,500 of additional budget has been expended since June 30<sup>th</sup> for tasks including finalizing specifications in response to legal counsel comments, finalizing drawings, revising site access, coordinating cooperative and HOA agreements, soliciting bids as authorized at the July Board meeting, leading the mandatory pre-bid meeting, and responding to bidder questions. We are anticipating the total construction administration budget at project completion in 2024, assuming no change orders, smooth construction, minimal punch list items, and close-out activities go smoothly, to be roughly \$45,000 - \$55,000:

Task Order 29B	Authorized Budget	Amount Spent Through 6/30/21	Requested Budget Increase
<ul> <li>Design of Restoration Project (Design, Permitting, EAW, Maintenance Plan, Plans and Specifications)</li> <li>Construction Services (Bidding, Construction Oversight and Administration)</li> </ul>	\$129,500	\$129,413	\$49,000
Budget Remaining (as of 6/30/21)		\$87	
Budget Increase Request			\$49,000

<sup>1-</sup>Barr's total authorized budget for this project (\$112,900+\$6,700+\$9,900= \$129,500, which is comprised of the original task order and Administrator authorized surveying and tree inventory work to date, respectively)



18681 Lake Drive East Chanhassen, MN 55317 952-607-6512 www.rpbcwd.org

# Riley Purgatory Bluff Creek Watershed District Permit Application Review

Permit No: 2021-017

Received complete: May 17, 2021 Board Meeting: August 4, 2021

Applicant: Riley Purgatory Bluff Creek Watershed District – Attn: Terry Jeffery, on behalf of itself and

Bearpath Golf and Country Club (Bearpath)

**Consultant:** Barr Engineering

**Project:** Middle Riley Creek Stabilization and Bearpath Golf Course Renovation – The project will

involve the stabilization of two segments of Riley Creek, totaling 970 feet, upstream of Lake Riley. The project includes realigning the existing creek channel, grading to reconnect the creek with its floodplain, installation of rock riffles, cross vanes, and J-hook vanes within the channel at key locations to provide grade control, improve the in-stream and riparian habitat in conjunction with the reduction in sediment load delivered downstream from channel and bank erosion. To accommodate the creek stabilization, Bearpath Golf and Country Club will elevate hole #13 tee boxes, moving them to the east and remove a portion of the existing impervious trail and improve hole #12 green area. In addition, and auxiliary to the creek stabilization, Bearpath will concurrently undertake course

improvements.

Location: Along Riley Creek from Bearpath Trail to Lake Riley Road, Eden Prairie, MN

Reviewer: Bob Obermeyer, PE and Scott Sobiech, PE; Barr Engineering Co.

Potential Board Variance Action
Managermoved and Managerseconded adoption of the following resolutions based on the permit report that follows and the presentation of the matter at the August 4, 2021 meeting of the managers:
Resolved that variance requests 1 and 2 from compliance with Rule D for Permit 2021-017 are approved based on the facts and analysis provided by the RPBCWD engineer below and placed in the record at the August 4, 2021, meeting of the managers, and the managers' findings in the record of the August 4 <sup>th</sup> meeting, and subject to the following conditions: 1. [CONDITION(S)],
Proposed Board Action
Manager moved and Manager seconded adoption of the following resolutions based on the permit report that follows and the presentation of the matter at the August 4, 2021 meeting of the managers:
Resolved that the application for Permit 2021-017 is approved, subject to the conditions and stipulations set forth in the Recommendations section of the attached report;
Resolved that on determination by the RPBCWD administrator that the conditions of approval have been met, the RPBCWD president or administrator is authorized and directed to sign and deliver Permit 2021-017 to the applicant on behalf of RPBCWD.
Upon vote, the resolutions were adopted, [VOTE TALLY].

Page 2

# **Applicable Rule Conformance Summary**

Board Meeting: August 4, 2021

Rule	Issue	Conforms to RPBCWD Rules?	Comments
В	Floodplain Management and Drainage	Yes	
	Alterations		
С	Erosion Control Plan	See Comment	See Rule Specific Permit Condition C1.
D	Wetland and Creek Buffers	See Comment	See Rule Specific Permit Condition D1.
F	Streambank and Shoreline Stabilization	See Comment	See Rule Specific Permit Condition F1.
G	Waterbody Crossings and Structures	Yes	
К	Variances and Exceptions	See Comment	See Rule K Variance Request.
L	Permit Fees	NA	Governmental Agency
M	Financial Assurances	NA	Governmental Agency

# **Project Description and Background**

The proposed project is located on Riley Creek north of Riley Lake Road and entirely within Bearpath Golf Course in Eden Prairie, Minnesota. The project includes the stabilization of two segments of Riley Creek; a southern reach between the Hole #16 fairway and green and a northern reach west of the Hole #13 tee box (580 and 390 feet, respectively). The southern reach includes steep eroding outer bend streambanks that are 4 to 6 feet tall along with streambank undercutting (see Figure 1), while the northern reach includes erosion along outer bend of streambanks as well as a segment that appears to have been straightened (see Figure 2). In addition, the project with restore 0.4 acres of wetland adjacent to Riley Creek, designated about 15.6 acres of wetland and creek buffer, and convert and additional 0.6 acres of mowed turf to native prairie restoration.

The proposed project includes realigning the Middle Riley Creek channel and grading the channel bank and floodplain in portions of the upstream and downstream locations to improve the creek's connection to the floodplain and minimize streambank erosion. The realigned channel shape and capacity have been designed to minimize shear stress for both the stream's baseflow and 100-year design storm. Specific bank stabilization measures placed in the channel at key locations to provide grade control and reduce the risk of future erosion will include J-hook log vanes, rock cross-vanes, live stakes, vegetated riprap, and Vegetated Reinforced Soil Slope (VRSS). To the extent possible, log vanes will utilize wood salvaged on site.

One grade-control riffle, one cross-vane, and three J-hooks will be installed in the northern (upstream) reach to provide channel bottom stability and direct flows away from outer banks. Additionally, 114 linear feet of channel will be realigned in the reach. For the southern (downstream) reach, three grade-control riffles, one cross-vane, and five J-hook vanes will be installed along with realigning 154 linear feet of the channel. The Project will also replace a storm sewer outfall within the southern reach.




Figure 1. Southern Site Photos

Figure 2. Northern Site Photos

green and tee box areas.

To accommodate the creek stabilization, Bearpath will elevate and relocate hole #13 tee boxes to the east, remove roughly 400 feet of the existing impervious cart path, reconstruct about 210 feet of 8-footwide bituminous cart path, and improve hole #12 green area. Materials to elevate the #13 tee back and improve #12 green will be excavated from the eastern portion of the #12 fairway and transported to the

In addition, and auxiliary to the creek-stabilization work, Bearpath will renovate bunkers at #12, #13 and #16 greens, modify vegetation at greens #12 and #13 greens; construct a new #12 tee box and realign approximately 125 feet of 8-foot-wide cart path at #12 tee area. Under the cooperative agreement for the project, the application for the creek-stabilization work includes these course renovations, and analysis of compliance with RPBCWD regulatory requirements is included below.

On behalf of itself and Bearpath, RPBCWD is proposing wetland and creek buffers for areas downgradient from all proposed land-disturbing activities and around wetlands that will be disturbed by project work. In addition, Bearpath proposes to provide buffer along Riley Creek and other wetlands not disturbed or downgradient from land-disturbing activities (see Sheets C-04, C-05 and C-06 on the attached plan set).

Table 1 provides a brief explanation of how each resource is implicated by the project.

Table 1 Water Resources potential impacts by proposed project

Water Resource	Potential resource impacts
Riley Creek	Creek is disturbed for stream stabilization measures
Wetland 27-116-19-009 (NW wetland)	Wetland is disturbed for stream stabilization measures
Wetland 27-116-19-010 (NE wetland)	Wetland is downgradient from #12 green modifications
Wetland 27-116-19-025 (#12 Fairway)	Wetland is downgradient from the soil borrow area used for raising the #13 tee box
Wetland 27-116-19-040 (#16 Fairway and Green – South Site)	Wetland is disturbed for stream stabilization measures

The project site information is summarized below in Table 2:

**Table 2 Project site information** 

	Project Total
Existing Site Impervious (acres)	3.34
Existing Impervious Area Disturbed (acres)	0.1 (3.9% disturbed)
New (Increase) in Site Impervious Area (acres)	0.05
Proposed Impervious Area (acres)	3.29
Exempt Trail and Sidewalk Area (acres)	0.05
Total Disturbed Area (acres)	5.01
Total Site Area (acres)	41.6

Board Meeting: August 4, 2021

# **Exhibits:**

- 1. Permit Application dated March 25, 2021. (Will be complete on receipt of cooperative easement agreement currently being work on with Bearpath.)
- 2. Table 3 summarizes the required and supplied submittals with this application. In addition, information about how the project complies with the criteria in each rule is summarized in the following subsections. The information provided is included in the plan set, latest revision date June 28, 2021, project narrative, dated May 4, 2021 (revised), wetland application and delineation report prepared by District staff submitted to the City of Eden Prairie, the local government unit administering WCA, on June 3 for review and approval as well as for type and boundary determination

Page 5

Table 3 Permit materials

Submittal	Relevant Rule(s)	Submittal status Electronic Copy
One reduced size plan set (11"x17")	All applications	X
Site Plan	B, F, J	Х
Grading Plan	B, C, D, F, G	X
Determination of 100-year floodplain	В	X
Cut, Fill, and change in storage volume computations	В	X
Erosion Control Plan	B, C, F, G	Х
Project Narrative	С	Χ
Construction Implementation Schedule	С	Х
Proposed changes to floodplain	B, C	Х
SWPPP	С	Χ
Wetland delineation report	D	Х
Restoration Plan	D, F	Χ

# **Rule Specific Permit Analysis**

# **Rule B - Floodplain Management and Drainage Alterations**

Because portions of Riley Creek will be realigned as part of the project, which involves placing fill below the existing 100-year flood profile of Riley Creek, the project must conform to the RPBCWD's Floodplain Management and Drainage Alterations rule (Rule B). In the realigned channel segments, the project will raise (i.e., fill) the channel bed in some locations 0.5 feet to reconnect to the adjacent floodplain.

Because the project does not propose to construct or reconstruct structures that have low floors, Rule B subsection 3.1 does not apply.

The summary of the changes to the floodplain storage capacity is provided in Table 4. The project meets the requirements for compensatory storage (+/- 1 foot) for any fill placed in the floodplain by providing a net increase in storage of 194 cubic yards for the northern reach and 287 cubic yards for the southern reach, thus conforming with Rule B, subsection 3.2.

Page 6

Table 4 Stage storage computation below existing 100-year flood elevation

	Norther	n Location		Southern Location			
Elevation	Existing Storage volume (CY)	Proposed Storage Volume (CY)	Difference (CY) <sup>1</sup>	Elevation	Existing Storage volume (CY)	Proposed Storage Volume (CY)	Difference (CY) <sup>1</sup>
870	33	133	100	864	0	26	26
871	114	161	47	865	15	126	111
872	308	362	54	866	263	342	79
873 <sup>2,4</sup>	621	628	-7	867	488	510	22
-	-	-	-	868	827	856	29
-	-	-	-	869	1,111	1129	18
-	-	-	-	870 <sup>3,4</sup>	1,265	1267	2
	Total	Change	194		Total Cha	inge``	287

### Notes

(1) Negative (-) volume indicates fill

Board Meeting: August 4, 2021

- (2) The maximum 100-year flood elevation for the northern area is 873
- (3) The maximum 100-year flood elevation for the southern area is 870
- (4) No change in floodplain storage above elevation 873 for Northern Location and 870 for Southern Location

Because filling of floodplain has the potential to alter the timing and duration of flows leaving the site, the applicant must demonstrate that the alterations are not reasonably likely to have an adverse offsite impact and not reasonably likely adversely affect flood risk, basin or channel stability, groundwater hydrology, stream baseflow, water quality, or aquatic or riparian habitat (Rule B subsection 3.3). Modeling indicates the project will not alter surface flow beyond the project limits. By stabilizing the streambanks and reconnecting flows to the floodplain the proposed project will improve water quality and riparian habitat; and the project will have no impact on groundwater hydrology or stream base flow. The project will result in a slight increase in the flood level along one isolated section within the northern reach (a segment of approximately 150 feet) and 25 feet in the southern reach. Despite the slight increase in the highwater level (less than 0.1 feet), there will not be an increase to the flood risk for any adjacent properties or structures. The increase in the flood level is limited to the Bearpath property and is within the degree of engineering accuracy for the modeling completed. The modeling shows the improvements will not have adverse offsite impacts. Based on these findings, the RPBCWD engineer concurs with the hydraulic analysis conducted by the applicant's engineer which demonstrates that the project will not materially alter flood elevations or surface flow, thus the project meets the requirements of Rule B, subsection 3.3.

Criteria 3.4 is met because no enclosed structure(s) will be placed within 100-ft of the centerline of the watercourse. This restriction does not apply to the two existing bridges within 100 feet of the creek (Rule B, subsection 3.4a) or to the golf course path that is less than 10 feet wide and designed primarily for nonmotorized use (Rule B, subsection 3.4b).

An erosion prevention and sediment control plan has been provided, per Criteria 3.5, along with the plans and specifications that include notes for controlling terrestrial and aquatic invasive species entering and leaving the site, per Criteria 3.6.

The proposed project conforms to the floodplain management and drainage alteration requirements of Rule B.

## Rule C – Erosion and Sediment Control

The project disturbs more than 5,000 square feet, so it must meet all the requirements in Rule C. Table 5 summarizes how the Rule C criteria are met.

Table 5 Rule C Criteria and how criteria are met

Rule C Criteria	How Criteria is addressed
3.1a	The channel and the immediate floodplain will be disturbed by project grading. The
	project notes call for on-site topsoil to be preserved (Sheet C-01, C-02).
3.1b	The plans include callouts and/or notes to require rock construction entrances, inlet
	protections, floating silt curtains, sediment logs, and silt fence to prevent erosion from
	leaving the site. (Sheet G-02, C-01, C-02)
3.1c	The SWPPP includes provisions to utilize phasing to minimize the duration of disturbance.
	(Sheet G-02)
3.1d	Plans call for slopes steeper than 3:1 to be stabilized with VRSS or other measure (C-01, C-
	02)
3.1e	Inlet protection is a requirement the erosion control plan, Note 3. (Sheet C-01, C-02)
3.1f	Note 7 in the erosion control plan specifies the requirement to include a minimum of six
	inches of topsoil. (Sheets C-01, C-02, C-11 and C-12)
3.1g	The Pollution Prevention Management Measures section of the SWPPP includes provisions
	to manage construction site waste and to prevent chemical, litter, concrete, and sanitary
	waste.
3.2a	Note 9 on Sheet C-01& C-02 requires BMP maintenance until vegetation establishment
3.2b	Note 10 on Sheet C-01& C-02 requires removal of BMPs when stabilization has been
	established
3.2c	Note 11 on Sheet C-01& C-02 requires decompaction
3.2d	Note 12 on Sheet C-01& C-02 requires stabilization within 7 calendar days of work
	temporarily or permanently stopping.
3.3	Inspection and maintenance requirements are addressed on the Erosion Control Plan
	(Sheet C-01& C-02)
3.3a	Erosion control blanket or straw mulch will be required on all disturbed areas. (Sheet R-01
	& R-02)
3.3b	Not applicable
3.3c	Sediment barriers are required at all necessary areas. (Sheets C-01 & C-02)
3.3d	Erosion control blanket will be used on all slopes steeper than 3:1 (H:V).
3.3e	Stockpiled soils are addressed in the BMPs subsection of the Temporary Sediment Control
	Practices in the SWPPP (Sheet G-02)
3.3f	A Rock Construction Entrance is required (Sheet C-01 & C-02)

The erosion and sediment control plan prepared by Barr Engineering Co. includes installation of perimeter controls (i.e., silt fence and floating silt curtain), inlet protection for storm sewer catch basins, stabilized rock construction entrances, decompaction of areas compacted during construction, six inches

of topsoil, and retention of native topsoil onsite. To conform to the RPBCWD Rule C requirements the following revisions are needed:

C1. The Applicant must provide the name and contact information of the general contractor responsible for the site. RPBCWD must be notified if the responsible party changes during the permit term.

# Rule D - Wetland and Creek Buffers

Because the proposed work triggers a permit under RPBCWD Rules B, F, and G for the streambank stabilization and temporary stream crossing, Subsections 2.1 and 3.1 require buffer adjacent to Riley Creek, a public water course, with an average width of 50 feet and a minimum width of 30 feet from the thalweg of the watercourse. In addition, wetlands border large portions of the creek in the project area (as shown by the wetland delineations included on Sheet C-04 of the construction drawings.) Because two wetlands will be disturbed for the proposed channel modifications and two are downgradient of the construction activities, Rule D, Subsections 2.1a and 3.1 apply and require buffers on these wetlands.

The wetland boundary determinations within the project limits were completed by the RPBCWD staff and submitted to the City of Eden Prairie, the LGU administering WCA, on June 3 for type and boundary determination. RPBCWD staff also completed Minnesota Routine Assessment Method (MnRAM) analyses and determined that the wetlands onsite are exceptional and high value (Appendix D1), as detailed in Table 6. Rule D, Subsection 3.2.b.ii requires for a high value wetland, a buffer being a minimum of 30 feet in width with an average width of 60 feet. For an exceptional value wetland, a buffer being a minimum of 40 feet with an average width of 80 feet is required.

The buffers will be located on land owned by the Bearpath Golf and Country Club. The buffers are shown on Sheets C-04, C-05 and C-06 on the attached plan set. The buffer widths are summarized in Table 6 below.

Table 6 Wetland Buffer Analysis

Wetland ID	RPBCWD Wetland Value	Required Minimum Width¹ (ft)	Required Average Width¹ (ft)	Provided Minimum Width (ft)	Provided Average Width (ft)
Riley Creek	NA	30	50	11	63
Wetland 27-116-19-009 (NW wetland)	Exceptional	40	80	8	82
Wetland 27-116-19-010 (NE wetland)	High	30	60	8	92
Wetland 27-116-19-025 (#12 Fairway)	High	30	60	8	70
Wetland 27-116-19-040 (#16 Fairway	Exceptional	40	80	10	110
and Green – South Site)					

The applicant is requesting approval of variances for the minimum buffer-width shortfalls shown in Table 6, based on impact to the existing golf course layout. (See Rule K variance discussion)

Page 9

Some of the identified buffer areas are currently are being mowed by Bearpath. Bearpath will cease mowing within these areas, which will allow the native vegetation to be established. In addition, the project is proposing revegetating disturbed areas within the proposed buffer with native vegetation in conformance with Rule D, Subsection 3.3.

Buffer markers located at inflection points in the buffer's upland edge and along the edge of the buffer at intervals of 200 feet or less are required by Rule D, Subsection 3.4. As shown on Sheets C-04, C-05 and C-06 of the attached plans, the buffer markers will be located per Rule D criteria. Bearpath has requested a variance from the requirement for free-standing signs on private property to allow flush to the ground markers (See Rule K variance discussion). The RPBCWD and Bearpath are currently working on a cooperative agreement for long-term project maintenance, including maintenance of the buffer areas (subsection 3.5). Subsection 3.5 also requires the maintenance requirements of the buffer areas be recorded with Hennepin County. A note on sheet C-01 requires that the contractor conduct activities in a way that will minimize the potential for the transfer of AIS (subsection 3.6).

Aside from the variance requests, the following revisions are needed to conform to the RPBCWD Rule D:

D1. Buffer areas and maintenance requirements must be documented in a declaration recorded after approval by RPBCWD. The declaration must also include an exhibit clearly showing the buffer area and monument locations.

## Rule F - Shoreline and Streambank Stabilization

Board Meeting: August 4, 2021

Because the applicant proposes to install improvements to stabilize Riley Creek, a public watercourse, the project must conform to the criteria in Rule F. In addition, there are two areas in the creek that will be realigned slightly to reduce the erosion potential and stabilize the creek.

As shown on Figure 1 and Figure 2, there are eroding banks throughout this project reach, thus demonstrating a need for stabilization conforming with Rule F, Subsection 3.1.

For criteria 3.2b, the streambank shear stress was computing using the HEC-RAS modeling software from the US Army Corps of Engineers. Based on the modeling results, the shear stress along the majority of the reach is between <0.1 pounds per square foot (psf) and 0.6 psf for the 10-year storm event resulting in the majority of the reach being desingated a low energy stream because the maximum shear stress is less than 2.5 pounds per square foot (psf). Therefore, erosion along most of the reach could be stabilized with bioengineering. Because the engineer concurs that with the shear stress computations provided by the applicant's engineer demonstrating that the localized shear stress at some bends in the creek is estimated at 2.7 psf, the bends are consider medium energy sites and the erosion could be stabilized with combination of bioengineering and riprap.

The design for the stream includes bioengineering methods, which are consistent with the design criteria for a low energy stream, as well as in-channel structures to facilitate floodplain connection. The proposed design includes the placement of the following bioengineering methods along the streambanks: coir log with native plantings, bank grading and native vegetation, vegetated reinforced

Page 10

soil slopes (VRSS) without rock toe stabilization, VRSS with rock toe stabilization, and native live stake plantings (rule F, subsection 3.3.a.i). Bank grading will produce finished stabilized slope below the ordinary high water level (OHW) of 3H:1V as indicated on plan Sheet C-08 and C-10 (3.3.a.ii).

The drawing indicated that field stone vegetated-riprap is proposed for the medium energy creek bend and demonstrates the riprap aligns with the creek channel. The proposed riprap will have an average size of 9 inches in diameter (MNDOT Class III Riprap), a geotextile (MnDOT 3733), and transitional layer of 6 inches of granular bedding consistent with Rule F, Subsections 3.3b.i and 3.3b.iii. Notes on the plan sheet prohibit the use of limestone or dolomite consistent with Rule F, Subsections 3.3b.i. The proposed natural stone riprap for the vegetated riprap can withstand shear stress of 3.8 psf, which is consistent with the erosion intensity for the flow in the creek at this bend location (Rule F, Subsection 3.3b.i).

The drawing confirms the vegetated riprap on the creek bend conforms to the natural alignment of the tributary (3.3.b.ii). The placement of riprap is for the purpose of stabilizing the creek bends, thus riprap is not proposed for cosmetic purposes (Rule F, subsection 3.3.b.vi)

As indicated on Sheet C-01, C-02, C-11, and C-12 of the attached plan set, construction activities must be conducted to minimize the potential transfer of invasive species (e.g., zebra mussels, Eurasian watermilfoil, etc.) to the maximum extent possible. (Rule F, subsection 3.3e)

The Minnesota Department of Natural Resources has waived jurisdiction over the proposed work to RPBCWD. To benefit from the authorization available under DNR General Permit #2015-1192 issued for work in the Riley-Purgatory-Bluff watershed, the applicant will need to comply with the terms and conditions of the general permit.

The following revisions are needed to conform to the RPBCWD Rule F:

F1. The vegetated riprap detail on sheet D-02 must be revised so the riprap will extend no higher than the top of bank, the finished stabilized slope will be 3:1 below the OHW, the riprap will not reduce the cross-sectional area (3.3.a.ii and 3.3.b.v).

# Rule G – Waterbody Crossings and Structures

An existing storm sewer flared end section, shown in Figure 4, is to be replaced as part of the project. Because this replacement will result in work that is in contact with the bank of the waterbody, Rule G applies. In addition, the project proposes to install an at-grade crossing of the creek to facilitate site access as well as constructing riffles, cross vanes, and log vanes in contact with the bed of Riley Creek to restore a natural pool-riffle sequence along the reach.

Because no directional boring or horizontal drilling is proposed, and no structures will be removed, the criteria in subsections 3.4 and 3.6 require no analysis here.

A note on plan sheet G-02 requires no activity in the creek between March 15 and June 15, thus conforming to Rule G subsection 3.7a. The project plans and specifications indicate the banks will be immediately stabilized after completion of permitted work and revegetated as soon as growing

conditions allow (Rule G, Subsection 3.7b). A note is included on the plan sheet indicating the project will be constructed to minimize the potential transfer of aquatic invasive species (e.g., zebra mussels, Eurasian watermilfoil, etc.) to the maximum extent possible (Rule G, Subsection 3.7c).

# Flared end section specific analysis



Figure 3. Erosion at existing flared end section near the #16 Green

As illustrated in Figure 3, the flared end section has become perched approximately 2.5-feet above the existing channel bottom.

The proposed grading will not elevate the stream bed to the invert of the existing flared end section. A new manhole in addition to the new flared end section will be installed bringing the outlet to the elevation of the proposed stream bed.

Because leaving the existing flared end section in place will result in continuing erosion that will contribute to degraded water quality on all reaches of Riley Creek downstream of this project, there is a demonstrated public benefit (improved water quality) from replacing this flared end section, meeting section 3.1b.

Criteria 3.3 is met because as shown on plan sheet D-06, the new flared end section will include a riprap apron and stilling basin to reduce risk of bank erosion. The flared end section will be replaced to prevent scour. Also, the drop into the new manhole structure will dissipate stormwater energy discharging into the channel. Because there is an upgradient, existing stormwater pond which will reduce peak flows and reduce pollutants the project conforms with criteria 3.3b and 3.3c.

Rule G, Subsection 3.7d requires compliance with the applicable criteria in subsections 3.3 of Rule F. Construction drawings submitted show the finished, stabilized side slopes of the channel banks will not be steeper than 3:1 as required by Rule F, Subsection 3.3a (ii). Drawings confirm the replaced outfall will follow the existing alignment of the watercourse (Rule F, Subsection 3.3a (iii)). The project proposes the use field stone riprap for the construction of the crossing with an average size of 9 inches in diameter (MNDOT Class III Riprap), a geotextile (MnDOT 3733), and transitional layer of 6 inches of granular bedding consistent with Rule F, Subsections 3.3b.i and 3.3b.iii.. Because the proposed riprap can withstand flow velocities greater anticipated leaving the outfall, the riprap design is consistent with the expected erosion intensity at this location, thus conforming to Rule F, Subsection 3.3a.iv. Notes on the plan sheet prohibit the use of limestone or dolomite consistent with Rule F, Subsections 3.3b.i. The outfall detail on sheet detail on sheet D-06 indicates the riprap will extend no higher than the top of bank (Rule F, Subsection 3.3b.v).

# Grade control features and at-grade waterbody crossing specific analysis

Permit No: 2021-017: Project: Middle Riley Creek Stabilization and Bearpath Golf Course Renovation

Board Meeting: August 4, 2021

The at-grade waterbody crossing is needed to facilitate site access to restore the streambanks and install grade control features along the creek to reduce the amount of TSS and TP being contributed to Riley Creek and Lake Riley, both of which are impaired waterbodies. Therefore, this work represents a public benefit by reducing erosion and the pollutant load entering the downstream impaired waters (Rule G, Subsection 3.1b)

Page 12

#### Subsection 3.2:

- a. The plans require that the proposed creek crossing be constructed at grade, meaning the cross-sectional flow area of the proposed crossing will be equal to or slightly greater than the existing cross section, thus maintaining adequate hydraulic capacity (Rule G, subsection 3.2a).
- b. Because the drawings show the crossing will be installed at-grade, maintain the same cross-sectional area, and use materials sized to withstand the anticipated erosive forces (see Rule G, Subsection 3.7d discussion below), the project will not alter flows and is thus not reasonably likely to increase scour, erosion, or sedimentation. (Rule G subsections 3.2b and 3.3c)
- c. Criteria 3.2d is achieved because the proposed at-grade crossing maintains consistent elevations and flow characteristics, thus wildlife passage after the project will be the same as pre-project conditions.
- d. A creek crossing is needed for equipment and materials to access the creek stabilization sites. The project meets the "minimal impact" solution because other crossing alternatives, such as culverts, would have had a much larger footprint to meet the same design objectives and result in additional floodplain fill and riparian wetland impacts. In addition, without the crossing the larger stream stabilization project would not be accessible. (Rule G subsections 3.2e)

RPBCWD completed a 2020 feasibility study for this area which analyzed two stabilization concepts, stabilize in-place or re-meandering. The final recommendation in the feasibility report was a combination of the two concepts. This combined approach includes the stream realignment near the Hole 13 tee box and restoration of the downstream segment largely in the existing stream pattern. A slight channel realignment away from the Hole 16 green is necessary to achieve a 3:1 slope. Additionally, the recommended approach would include the boulder wall that aligns with the aesthetic goals of the golf course. This recommendation provides the greatest level of habitat improvements and a resilient solution to the stream erosion. The proposed project further refined the recommended concept to reduce the stream re-meandering length and incorporate significant riparian buffer to further protect the waterbodies, thus the proposed design represents the minimal impact solution, and it represents the minimal disturbance area to significantly reduce pollution from this reach (Rule G, subsection 3.5a and 3.5b). The Rule B analysis provided above demonstrates the project complies with district's floodplain rule as required by Rule G, subsection 3.5c.

The proposed grading, rock riffle, cross vanes, log vanes, and vegetation reestablishment will help control flows, reduce velocities, and reduce erosion within the creek. Water quality modeling indicates the project will improve water quality by significantly reducing the erosion caused by the eroding banks within the project area by approximately 17,000 lbs. of TSS per year and 8.3 lbs. of TP per year. Because implementation of the plans will provide a reduction in pollutant loading and show that discharges rates

Permit No: 2021-017: Project: Middle Riley Creek Stabilization and Bearpath Golf Course Renovation Board Meeting: August 4, 2021

are unchanged, the proposed alterations are not likely to cause adverse impacts and the project conforms to Rule G, Subsection 3.5d.

Page 13

Rule G, Subsection 3.7d requires compliance with the applicable criteria in subsections 3.3 of Rule F. Construction drawings submitted show the finished, stabilized side slopes of the channel banks associated with the at-grade crossing and grade control features will not be steeper than 3:1 as required by Rule F, Subsection 3.3a (ii). Drawings confirm the proposed crossing and grade control features will follow the existing alignment of the watercourse (Rule F, Subsection 3.3a (iii)). The project proposes the use field stone riprap for the construction of the crossing with an average size of 6 inches in diameter (MNDOT Class II Riprap), with a geotextile (MnDOT 3733) and transitional layer of 6 inches of granular bedding consistent with Rule F, Subsections 3.3b.i and 3.3b.iii.. Notes on the plan sheet prohibit the use of limestone or dolomite consistent with Rule F, Subsections 3.3b.i. Because the proposed riprap can withstand flow velocities of between 5-10 feet per second, which is slightly greater than the anticipated velocities (3-6 fps), the crossing design is consistent with the erosion intensity for the flow in creek at this location, thus conforming to Rule F, Subsection 3.3.a.iv and 3.3.b.i. Because the crossing, vane, and riffle purpose and design are different than typical riprap installation, Rule F, Subsection 3.3b does not impose requirements on this permit.

The proposed streambank stabilization complies with RPBCWD Rule G. The Minnesota Department of Natural Resources has waived jurisdiction. To benefit from the authorization available under DNR General Permit #2015-1192 issued for work in the Riley-Purgatory-Bluff watershed, the applicant will need to comply with the terms and conditions of the general permit.

# Rule J – Stormwater Management

The project will disturb more than 5,000 square feet of land-surface area; however, the project will reduce the amount of paved trail and the portions of the trail that will be realigned will not exceed 10 feet in width and will be bordered downgradient by a pervious area a least half the trails width. In addition, the proposed site grading and slight reduction in impervious surface will not change the stormwater flows at the site boundary.

Under Rule J, subsection 2.2d and 2.4e, the project is exempt from Rule J.

# Rule K – Variances and Exceptions

Table 7 summarizes the Applicant's request for approval of two variances from the RPBCWD regulatory requirements.

Table 7. Variance request summary

Variance number	Rule	Subsection	Requested Variance	Notes
1.	D	3.2b	Minimum width along 27% of the buffer on all four wetlands and the creek	Bioswale proposed along about 70% of shortfall areas
2.	D	3.4	Buffer-signage requirements	Allow for flush mount marker

.

Board Meeting: August 4, 2021

Rule K requires the Board of Managers to find that because of unique conditions inherent to the subject property the application of rule provisions will impose a practical difficulty on the Applicant. Assessment of practical difficulty is conducted against the following criteria:

Page 14

- 1. how substantial the variation is from the rule provision;
- 2. the effect of the variance on government services;
- 3. whether the variance will substantially change the character of or cause material adverse effect to water resources, flood levels, drainage, or the general welfare in the District, or be a substantial detriment to neighboring properties;
- 4. whether the practical difficulty can be alleviated by a technically and economically feasible method other than a variance. Economic hardship alone may not serve as grounds for issuing a variance if any reasonable use of the property exists under the terms of the District rules;
- 5. how the practical difficulty occurred, including whether the landowner, the landowner's agent or representative, or a contractor, created the need for the variance; and
- 6. considering all the above factors, whether allowing the variance will serve the interests of justice.

## Variance Request #1

The variance request is from the minimum width requirement for the wetlands on the site and Riley Creek (Rule D, Subsection 3.2.b). The required and provided buffer widths are summarized in the Table 9. The buffer-size variances requested are related and based on area Bearpath wishes to see converted to buffer.

• Related to variance criterion 1 – Table 8 and Table 9, below, identify the required and provided buffer areas as well as the shortfalls in the required minimum buffer widths for Riley Creek and the four onsite wetlands. The summary table shows substantial shortfalls from the minimum buffer widths require for the four wetlands and Riley Creek. The most substantial shortfall in the minimum widths is for is Wetland 27-116-19-009 (32 feet or 80% shortfall). The largest shortfall in the average buffer width is for Wetland 27-116-19-040 (30 feet or 75% shortfall). Considering the site in aggregate, a shortfall in the minimum width occurs along 27% of the combined length of creek and wetland boundary.

Table 8 Wetland and Creek Buffer Area Summary

Resource ID	Needed Area (sq ft)	Provided Area (sq ft)
Riley Creek	279,200	350,900
Wetland 27-116-19-009 (NW wetland)	191,600	197,400
Wetland 27-116-19-010 (NE wetland)	31,400	48,100
Wetland 27-116-19-025 (#12 Fairway)	13,700	16,000
Wetland 27-116-19-040 (#16 Fairway and Green – South Site)	57,200	78,400
	573,100	690,800

Permit No: 2021-017: Project: Middle Riley Creek Stabilization and Bearpath Golf Course Renovation

Board Meeting: August 4, 2021 Page 15

Table 9 Wetland and Creek Buffer Analysis

Resource ID	RPBCWD Wetland Value	Required Minimum Width <sup>1</sup> (ft)	Required Average Width <sup>1</sup> (ft)	Provided Minimum Width (ft)	Provided Average Width (ft)	Shortfall in Minimum Width Provided	% Shortfall in Minimum Width Provided
Riley Creek	NA	30	50	11	63	19	63
Wetland 27-116-19- 009 (NW wetland)	Exceptional	40	80	8	82	32	80
Wetland 27-116-19- 010 (NE wetland)	High	30	60	8	92	22	73
Wetland 27-116-19- 025 (#12 Fairway)	High	30	60	8	70	22	73
Wetland 27-116-19- 040 (#16 Fairway and Green – South Site)	Exceptional	40	80	10	110	30	75
<sup>1</sup> Average and minimum required buffer width under Rule D, Subsection 3.2.a.							

- - Regarding variance criteria 2 and 3 The information submitted demonstrates that the proposed buffer minimum widths will not have adverse effects to the resource because the runoff from the adjacent areas is from vegetated expanses (golf course turf or woodland), similar to existing conditions. As shown in Table 8 below, the proposed additional buffer area will more than offset the encroachment caused by the reduced buffer widths.
  - Technical measures considered to alleviate the practical difficulty (variance criterion 4) include relocating and reducing the golf course features. The features are needed at these locations to accommodate the golf course design, most of which is existing. The applicant is also proposing to install 917 linear feet of vegetated bioswales along the edges of wetlands 27-116-19-010 and 27-116-19-040 to offset the shortfall. The bioswales, planted with native vegetation, between the land-disturbing activities and the regulated features alleviate some of the shortfall by promoting infiltration, pollutant reduction, and habitat. In addition, Bearpath proposes to provide buffer along Riley Creek and other wetlands not disturbed or downgradient from landdisturbing activities (see Sheets C-04, C-05 and C-06 on the attached plan set)
  - Regarding variance criterion 5, the applicant has created the need for the variance by enhancing and restoring portions of Riley Creek that are contributing excess sediment to the creek and Lake Riley.

The engineer finds there is adequate technical basis for the managers to rely on to grant the requested variance because of the added resource protection of the additional buffer area provided by the project and the installation of bioswale in 72% of the area with shortfalls from the minimum buffer width.

### Variance Request #2

The second variance request is from Rule D, Subsection 3.4 requiring free-standing signs on private property.

- Related to variance criterion 1 There are 79 buffer signs required to meet the monumentation requirement in Rule D, Subsection 3.4. The request variance is to replace 62 of the free standing signs along the playable portion of the course with flush to the ground markers. This represents a 78% shortfall from the free-standing sign requirement.
- Regarding variance criteria 2 and 3 Converting to a flush to the ground monument will reduce
  the ability for grounds crew conducting maintenance on the golf course to easily identify the
  edge of the buffer areas. GPS location of the flush to the ground markers will be require with
  the information used by Bearpath maintenance personal in mowing and buffer maintenance
  activities on the course. The use of flush to the ground monuments will have no impact on
  government service and not materially change or impact the water resources. However, without
  free-standing signs there is a reduced public educational value.
- Technical measures considered to alleviate the practical difficulty (variance criterion 4) include
  using flush to the ground markers that will be located with GPS coordinates. The flush mount
  buffer maker will have minimum diameter of 3 inches, identify the monument as a "Buffer
  Marker", state "No Mowing Beyond", and include RPBCWD's web address. In addition, Bearpath
  will adopt the following measures to assure no mowing of buffer areas:
  - Use the GPS locations of the flush to the ground markers the during mowing and buffer maintenance activities on the course.
  - o A course map that identifies the buffer areas will be displayed in the maintenance shop;
  - Annual inspections pursuant to the maintenance plan will confirm buffer compliance and any necessary corrections.

Bearpath will also adopt the following measures to provide education of its members and golf course players about Bearpath's commitment to environmental stewardship:

- Education display in the clubhouse that describes environmental stewardship efforts, including partnership with RPBCWD in stream restoration, maintenance of native vegetation buffers;
- Regarding variance criterion 5, the applicant has created the need for the variance by enhancing and restoring portions of Riley Creek that are contributing excess sediment to the creek and Lake Riley. Bearpath is designation as a Jack Nicklaus Signature golf course. It is the engineer's understanding that maintaining the Jack Nicklaus Signature golf course status requires incorporating the following characteristics into any design modification: challenge, aesthetics, conditioning, distinctiveness, character, shot options, and layout variety. Bearpath has expressed concerns with the number and location of the free-standing buffer signs required by the District rule and the signs compatibility with Jack Nicklaus Signature golf course golf course aesthetics requirements. The project is almost entirely for water-resource improvement purposes being undertaken and scoped by RPBCWD. Therefore, it may not be reasonable to

Board Meeting: August 4, 2021

require the property owner to dedicate additional land area, where such dedication would negatively affect its ongoing, established use.

Page 17

The engineer makes no determination as to whether there is an adequate technical basis for the managers to rely on to grant the requested variances from the free-standing sign requirement (Rule D, subsection 3.4).

## **Applicable General Requirements:**

- 1. The RPBCWD Administrator and Engineer shall be notified at least three days prior to commencement of work.
- 2. Construction must be consistent with the plans, specifications, and models that were submitted by the applicant that were the basis of permit approval. The date(s) of the approved plans, specifications, and modeling are listed above and on the permit. The granting of the permit does not in any way relieve the permittee, its engineer, or other professional consultants of responsibility for the permitted work.
- 3. The grant of the permit does not relieve the permittee of any responsibility to obtain approval of any other regulatory body with authority.
- 4. The issuance of this permit does not convey any rights to either real or personal property, or any exclusive privileges, nor does it authorize any injury to private property or any invasion of personal rights, nor any infringement of federal, state, or local laws or regulations.
- 5. In all cases where the doing by the permittee of anything authorized by this permit involves the taking, using or damaging of any property, rights or interests of any other person or persons, or of any publicly owned lands or improvements or interests, the permittee, before proceeding therewith, must acquire all necessary property rights and interest.
- 6. RPBCWD's determination to issue this permit was made in reliance on the information provided by the applicant. Any substantive change in the work affecting the nature and extent of applicability of RPBCWD regulatory requirements or substantive changes in the methods or means of compliance with RPBCWD regulatory requirements must be the subject of an application for a permit modification to the RPBCWD.
- 7. If the conditions herein are met and the permit is issued by RPBCWD, the applicant, by accepting the permit, grants access to the site of the work at all reasonable times during and after construction to authorized representatives of the RPBCWD for inspection of the work.

## **Findings**

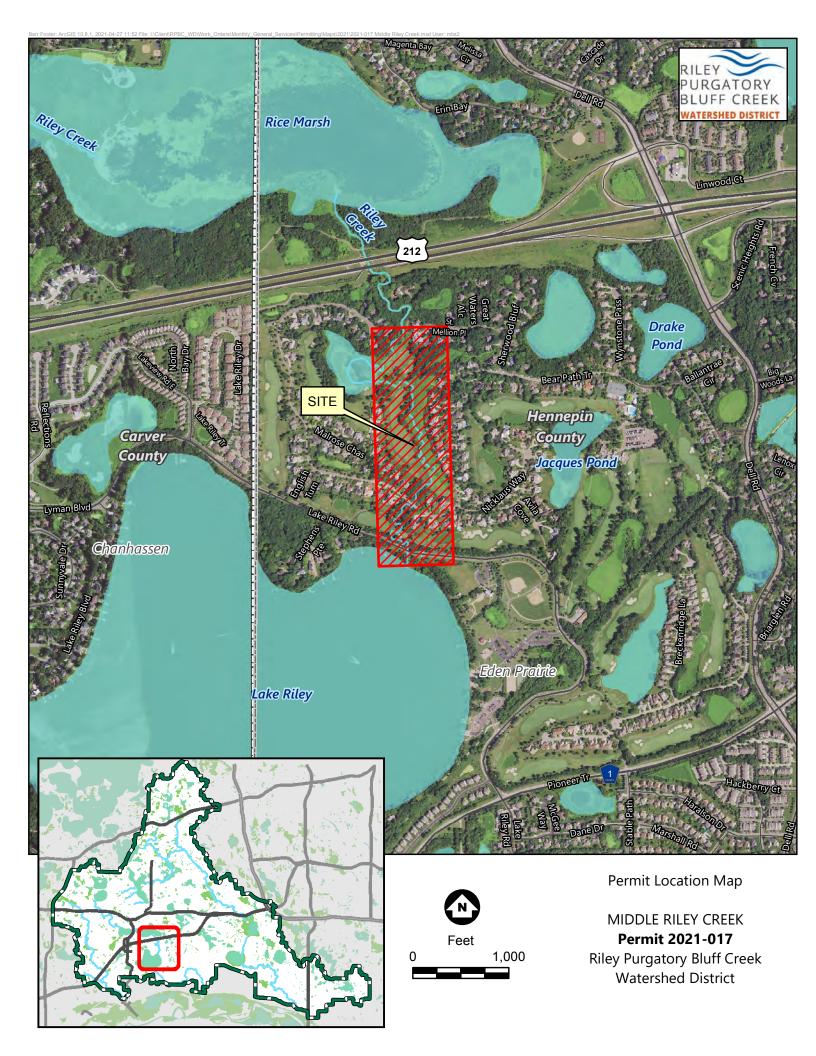
- 1. The proposed project includes the information necessary, plan sheets and erosion control plan for review.
- 2. Aside from the variance requests from the provisions of Rule D cited above (subsection 3.2 and 3.4), the proposed project will conform to the remaining criteria of Rules D if the Rule Specific Permit Conditions listed above are met.


- 3. The proposed project conforms to Rules B, and G and will conform to Rules C and F if the Rule Specific Permit Conditions listed above are met.
- 4. Under Minnesota Department of Natural Resources General Permit 2015-1192 (attached to this report) and given the waiver described above by DNR to the general permit, approval of work under RPBCWD rules F and G constitutes approval under applicable DNR work in waters rules. Compliance with conditions on approval and payment of applicable fees, if any, are necessary to benefit from general permit and the responsibility of the applicants.

## **Recommendation:**

Approval, contingent upon:

- 1. Continued compliance with General Requirements.
- 2. The applicant must provide the name and contact information of the individual responsible for erosion prevention and sediment control at the site (Phases 1 and 2). RPBCWD must be notified if the responsible party changes during the permit term.
- 3. The vegetated riprap detail on sheet D-02 must be revised so the riprap will extend no higher than the top of bank, the finished stabilized slope will be 3:1 below the OHW, the riprap will not reduce the cross-sectional area (3.3.a.ii and 3.3.b.v).
- 4. In accordance with Rule 3.5, a receipt showing recordation of a maintenance declaration for the wetland buffer areas and the waterbody crossings. A draft of the declaration must be approved by the District prior to recordation





## 1. DOWNGOUGHT PROJECTS NOW GOUGHEST PROCESTED AND THE THE STATES TO THE SETTING STATES AND THE LA BUD DESIGNA FACTORS. THE FOLLOWING BUD DESIGN FACTORS HAVE BEEN CONSIDERED IN DESIGNANG THE TEMPORATE TO STORE DESIGNANG THE TEMPORATE OF STORE DESIGNANG THE STORE OF STORE TRANSPORT TREATED AND THE STORE OF STORE TRANSPORT OF THE STORE OF STORE TRANSPORT OF THE STORE OF STORE TRANSPORT OF THE STORE OF STORE THE STORE OF S 4.5 BMP QUANTITIES, ANTIC PATED EROSION PREVENTION AND SEGMENT CONTROL BMP QUANTITIES NEEDED FOR THE LIFE OF THE PROJECT: ARE INCLUDED IN THE BID DOCUMENTS. A DEWATERING AND BASIN DRAINING, NO DEWATERING OR BASIN DRAINING WILL OCCUR AS PART OF THIS PROJECT (ISW PERMIT SECTION 10 AND ITEM 10 S) STORMWATER POLLUTION PREVENTION PLAN (SWPPP) MIDDLE RILEY CREEK STABILIZATION & BEARPATH GOLF COURSE RENOVATION DISCHARGE POINTS: 4. RANGE OF SOIL PARTICLE SIZES EXPECTED TO BE PRESENT; (SEE PAGE 2 OF 2) RILEY PURGATORY BLUFF CREEK WD CHANHASSEN, NN 4.1 RPGIOLIPECENTION PRACTICES. 1. BEFORE LEAD DISTURBING ACTION CARGE AND SECURITY SET THE MARKS TO BE DISTURBED DURING CONSTRUCTION. 2. THE BEFORE LEAD AND THE SERVICE OF STATE IN SET THE SET ALL ADD 259. 3. THE BEFORE CONTROL OF THE STALLISE BEFORE AND THE PROSPRING FOR ELAD AND THE STALLISE AND STOCHARDS AND THE STALLISE WITH SET STALLISE WITH SET STALLISE WITH FAST BOWING COURT CAR BANKS OF ELAD AND THE STALLISE WITH SET STALLISE WI 0-03 0-04, 0-02, 0-14, 0-15 0-07, 0-09, 0-14, 0-15 NA C-01, C-02, C-11, C-12 G-01 C-07, C-09, C-14, C-15 0-04, 0-06, 0-06 NO WEREATHON WILL BE PRESENTATION WERE WHERE TO LIMIT EXPISED SOIL AND THUS WILL BE SAILINEST YEED AT YEED AT THE STATE BLIFFERS. SEED SOIL ON STEEP SLOPES (CAN'IV) WILL BE STABILIZED USING EROSION CONTROL BLANKETS AND C-01, C-02 C-03, C-13 REQUIRED TRAINER FROMER DE PROJECT LOCATION AND CONSTRUCTION LIMITS FROMER TO HAVE AND PLANCES WILLIAMS FROMER TO HAVE AND THE STREAMS AS THE STREAMS THE STREAMS THE STREAMS THE STREAMS THE STREAMS AS THE STREAMS THE STREAMS THE STREAMS THE STREAMS THE STREAMS AS THE STREAMS THE HORIZONTAL SLOPE GRADING WILL BE UTILIZED TO MINIMIZE EROSION POTENTIAL TERRACING WILL BE USED TO MINIMIZED EROSION POTENTIAL STANDARD DETAILS FOR EROSION AND SEDIMENT CONTROL BARPS TO BE INSTALLED. American Con-sycoloxyretholyce Drove Same Sco. Marent College Mar 4.0 BEST WANAGEMENT PRACTICES (BMPS). | COUNTY | Free State | Direct | COUNTY WATER BOWN ESS CHACK POON WETAMD, DALCAGEGOS FELV, AKE STERMA, MATER BODGS. 1887 THE SPECIAL, AND MAPARED WATER BOOV GENTHACATOR HOUSE WATER BODGS. 1887 THE SPECIAL, AND MAPARED AND STRESS SEAFACH TO ACK. ATT THE WATER WATER SPECIAL, AND MAPARED SEAFACH THE SEAFACH AND 2.2 Paglic, WITERS MH MOKKEL WATER RESTRICTIONS REF VERENCE OF DETENDED OF THE MEAN AS PLREIC WATER WHORE RESTRICTED OF PROFILE OF THE MEAN SET OF THE OFFICE OF THE MEAN SET OF THE MEASURE OF THE MEASU 2.4 EUNDROMBETA, RENEW AND OTHER REQUIRED RECURSES STORMWITER MITCHTON MESSURES ARE NOT RECURTED AS A RESULT OF AN ENRROWMETAL, RENEWED, CO.E. EM OTHER RECURSED OF PREATURED SECIES RENEWA ACHIEGOLOGICAL SITE RENEW, OR OTHER LOCAL, STATE, OF REDEAL RENEW COUNCITED OFF THE PROJECT (CSYPERMITTERS 28, 38, ARD 5, 8) THIS RIGHEST DOMASTEAM TO LAKE RELEASE OF SECURITION OF THE EXPLANCE CREEKY TO RELECT THE TRANSPORT OF BLOSSES AND STREAM TO LAKE RELECTION OF THE SECURITION OF ACCESSES AND STREAM TO LAKE RELECTION OF THE LACKNOOT OF CREEKS AND STREAM TO CONSTRUCTION OF THE LACKNOOT OF CREEKS AND STREAM SERVED RELECTION OF THE LACKNOOT OF THE LACKNOOT OF THE CREEKS AND STREAM STR 23 WETAKD MEACTS THIS PROJECT MAY RESULT HADVERSE MACTS TO WETLANDE, NCLICINS EXCANATION DEGRADATION OF WATER QUALITY, AND FILLING THEREOPEE, DESCRIBE, WITCATION MASAINES; TO ADDRESS THE MPACTS. PETRHITS OR APPROVALS FROM AN OFFICAL STATE WIDE WETLAND PROGRAM ISSUED SPECIFICALLY FOR THIS PROJECT ARE ATTICHED FOR REFERENCE. (CSW PERMIT TEMS 2.4 AND 21, NATIO SECTION 22). ADDITIONAL BAPS ON OTHER SPECIFIC CONSTRUCTION RELATED MIPLEMENTATION ACTIVITIES IDENTIFIED IN ANAMPROVED TOTAL MAXIMUM DAULY CADD VIZALUE WEED TO UPDATE BASED ON THILL - MOHT INCLUDE THINGS LIKE MAEDATE STABLIZATION OF EXPOSED SOIL MEDS, CENYPERMITTER, 6191 THE PROJECT IS LOCATED IN THE CITY OF EDEN PRAINTE, HENNENN COLUNTY, IMPNESOTA. PROFOSED CONSTRUCTION ACTIVITIES MILL TAKE PLACE WINN SECTION TO FONDSHIP IS NOTTH PAVIEEZ WEST. THE APPROXIMATE CENTROD OF THE PROJECT WAS A LATITUDE, OF ALREADES AND A COMBITUDE OF 43-310-728. WATERS WITHIN ONE WILE INEMEST STRAIGHT LINE DISTANCE) THAT ARE LIKELY TO RECEIVE STORMWATER RIANOFF FROM THE PROJECT SITE (CSW) PERMIT TEMS INJ INCLUDE: 2.1 SPECIAL AND IMPLIED WITENS THE UPCA'S SPECIAL AND IMPLIED WATERS SEARCH TOOL WAS USED TO LOCATE SPECIAL AND IMPLIED WHITEN WHITEN CHAIR LEAR AND INFORMER WATER AND INFORMER WATER AND INFORMER WATER AND INFORMER WATER AND INFORMER SPECIAL AND INFORMER WATER SPECIAL AND INFORMER SPECIAL WAS EXPERITED. 2.8 KARST AREAS OR DRINKING WATER SUPPLY MANAGEMENT AREAS, THIS PROJECT DOES NOT INCLUDE ANY KARST OR DRINKING WATER SUPPLY MANAGEMENT AREAS, ICSW PERMITTEMS 16.19, 16.20, AND 16.10) THIS STORMANTER POLLUTON PRECENTION PLAN (SARPR) HAS BEEN PREPARED IN COMELANCE WITH THE WINNESOTA CENERAL STORM HATER FERMIT FOR CONSTRUCTORA ACTIVITY NO. MIRK 1000N (GENERAL PERMIT). AS RIQUIRED BY THE MINNESOTA POLLUTON PROCESAM. PLEATY RESOURCE TO CHOCATE MANAGEMENT OF THE PERMANENT STRAYMTER MANAGEMENT STEEM. BEARDANT GOLF A COUNTY CLERM MANINA CHOCATE A COUNTY TENLE BEEN PRAIRE. MN. 55.37. CONTACT FEEDON KEIN OF CHANAAN PHOLE MURIER SACRAFORTS EMALL ACTORISES INSTRUMENT FOUL EDEN PRAIRE. MN. 55.37. EMALL ACTORISES INSTRUMENT SACRAFORTS EMALL ACTORISES INSTRUMENT FOUNTY. PUBLIC WATER WITH WORK IN WATER RESTRICTIONS? NO YES 11 PROJECT SET AND CAUMANTIC MEMORIADS, SET MEMORIADS, STAGE 1 + 43% ACRES, STAGE 2 + 3.22 ACRES); THE ANTICATED MEMORIAD PROPERTY OF SET MEMORIADS AREA IS APPROXIMATELY 16 13 ACRES. THE OTHER AREA OF PROJECTORIST INCIDION MEMORIADS AREA IS APPROXIMATELY 0.05 ACRES. THE OTHER PROVINCIOUS PRELIS APPROXIMATELY 400 ACRES. THE OTHER PROVINCIOUS AREA IS APPROXIMATELY 400 ACRES. L3 CONTACT NECORNATION L3 CONTACT NECORNATION LIFT CREEK WAI TENSHED DOSTRICT MALLING ADDRESS: 1987 LAKE DRIVE EAST, CHANNANSSER, IM. 65317 CONTACT PERSON. TENSH JEFFERY EMAL ADDRESS: Withing PRESON SOOTT SOBECH THE DISTRICT PERSON SOOTT SOBECH FAIL DRIVE TO SOAD SOOT SOBECH EMAL ADDRESS: sowengewing CONTACT SOBECH ANTICIPATED END DATE JUNE 2022 WINTED HAVE ASSESSED. OPERATOR / GENERAL CONTRACTOR (MLL OVERSEE IMPLEMENTATION OF THE SWRPP), TBO AMALINA ADDRESS TBD CONTACT PERSON TBD FILTE TBO EMAL ADDRESS TBD TITLE TBD EMAIL ADORESS: TBD SPECIAL WATER? OI NO NO WATER BODY ID <sup>01</sup> 27-0132P 07020012-855 DATES OF CONSTRUCTION ANTICIPATED START DATE: SEPTEMBER 2021 NAME OF WATER BODY TYPE "I LAKE RILEY RILEY CREEK CREEK 2.0 RECEIVING WATERS:

3.0 PROJECT PLANS AND SPECIFICATIONS

1.0 GENERAL CONSTRUCTION ACTIVITY NEORWATION

BARR PROJECT No. 23/27-0053,14 CLIENT PROJECT No.

MG.No. G-02

ISSUED FOR BID

## 5.0 PERMANENT STORMWATER MANAGEMENT SYSTEM

A PERMANENT STORMANTER MANAGEMENT SYSTEM IS REQUIRED IF THE PROJECT RESULTS IN ONE ACRE OR MORE OF MANEURATUREN MERWINGERWOUS SURFACES OR RESULTS IN A NET INCREASE OF ONE OR MOSE ACRES OF CUMMULATURE NEW MERWINGERWOUS SURFACES IN TOTAL ORIF THE PROJECT IS PART OF A LARGER PLAN OF COVELOPMENT, ICSAW PERMITTIEM 15.3)

5.1 A PERMANENT STORMWATER TREATMENT SYSTEM IS NOT REQUIRED. (CSW PERMITTEMS 5.15, 15.4-15.9, AND 723.14)

5.2 THIS IS NOT A LINEAR PROJECT WITH LACK OF RIGHT OR WAY, (CSW PERMIT ITEM 15.9)

8.3 THIS PROJECT DOES NOT DISCHARGE TO A TROUT STREAM OR A TRIBUTARY TO A "ROUT STREAM), (CSW PERMIT TEM 23 (2)

## 6.0 INSPECTION AND MAINTENANCE ACTIVITIES:

IS\_EDERON\_MATHEGUERED TRANSMENT THEN INVOLVED THEN INVOLVED THE SERVED THE THESE SPRTIESS RESPONDED FOR PRINTING MAINTON AND SERVED THE SERVED

THESE INDVIDUALS WILL BE TRAINED IN ACCORDANCE WITH THE REQUIREDIENTS OF THE GENERAL PERMIT, INSULIDATE OF HER GUNBARINT THAT THE CONTEST AND EXTENT OF TRAINNO WILL BE COMMENSURATE WITH THE INSVIDUALS, 30 BEINTES AND RESPONSEMENTS.

BELOWIS A LIST OF PECPLE RESPONSIBLE FOR THIS PROJECT WHO ARE KNOWLEDGEABLE AND EXPERIENCED IN THE APPLICATION OF EROSION PREVENTON AND SEDIMENT CONTROL BIMPS.

TRAINED INDIVIDUAL ERIC FITZGERALD	RESPONSIBILITY PREPARATION OF THE SWPPP	TRAINING ENTITY: UNIVERSITY OF MINNESOTA	TRAINING DATE MARCH 2021
180	OVERSIGHT OF SWPPP IMPLEMENTA- TION, REVISION, AND AMMENDMENT	TBD	180
TBO	PERFORMANCE OF SWIPPP INSPECTIONS	TBD	180
180	PERFORMANCE OR SUPERVISION OF INSTALLATION, MAINTENANCE, AND REPAIR OF BMPS.	T80	TB0

## TRAINING DOCUMENTATION AVAILABLE UPON REQUEST.

6.2 FREQUENCY OF INSPECTIONS: A TRAINED PERSON WILL ROUTINELY INSPECT THE ENTIRE CONSTRUCTION SITE. (CSW PERMIT ITEMS 11.2, 11.10, AND 23.13)

- AT LEAST ONCE EVERY 7 DAYS DURING ACTIVE CONSTRUCTION
   WITHIN 24 HOURS AFTER A RAILFALL EVENT GREATER THAN 0.5 INCHES IN 24 HOURS

- INSPECTION FREQUENCY MAY BE ADJUSTED UNDER THE FOLLOWING CIRCLMSTANCES.

  WHERE PARTS OF THE CONSTRUCTION AGE AND FREAMENT COVER MAY BE REDUCED TO ONCE PER MONTH.

  OF THE SITE INSPECTIONS OF THE AREAS WITH FERMANENT COOKED AND THE REDUCED TO ONCE PER MONTH.

  WHERE CONSTRUCTION AGE HAVE FERMANENT CONCER AND ING CONSTRUCTION ACTIVATES OCCURRING ON THE SITE INSPECTIONS CAME FERZICATION ACTIVATES AND SIZE MONTH AND ACTIVATE ADMINISTRATION AND THE SIZE OF THE ADMINISTRATION AND THE SIZE OF THE ADMINISTRATION ACTIVATE AND THE ADMINISTRATION AND THE SIZE OF THE ADMINISTRATIONS AND SIZE OF SIZE OF SIZE OF THE ADMINISTRATIONS AND MAINTENANCE SCHEDULE MAST REGIN WITH THE SITE OR UPON RESUMING CONSTRUCTION, WHO PER SIZE OF SIZE OF THE SIZE OR UPON RESUMING CONSTRUCTION, WHO PER SIZE OF SIZE OF SIZE OF SIZE OR UPON RESUMING CONSTRUCTION, WHO PER SIZE OF SIZE OF SIZE OF SIZE OR UPON RESUMING CONSTRUCTION, WHO PER SIZE OF SIZE

INSECTION REQUESTED SET SHOT OWNERTHERS ITS MEDICATION WILL INCLIDE INSPECTION WAS INCLIDED AND SEDMENT CONTROL BAPS AND POLLUTION PRESENTION MANAGEMENT STATES WHERE WHERE FOR ENDERING FOR ENDERING PROPERTY ENDERING FOR ENDERING FOR STATES FOR ENDERING FOR SEVICENCE OF OFFSITE SEDMENT TRACKING STREETS AND OTHER AREAS ADJACENT TO THE PROJECT FOR EVIDENCE OF OFFSITE SEDMENT TRACKING STREETS AND OTHER AREAS ADJACENT TO THE PROJECT FOR EVIDENCE OF OFFSITE ACCUMULATIONS OF STREETS.

- 6.4 MANTENANCE REQUIREMENTS MANTENANCE OF THE FOLLOWING AREAS AND BANS WILL BE PERFORMED AS FOLLOWS CROSS PREMATERS 11 THROUGH IN BIPLACED ON SUPPLEMENTED WITHAUTIONAL BURSES BY THE BAD FOLLOWS CROSS PREMATERS AND THE REPORTED WAS DEPOSITED BY STREET BY THE BAD FOLLOWS CROSS PREMATERS WILL BE REPORTED WAS DEPOSITED BY STREET BY THE BAD FOLLOWS CROSS PREMATERS WAS DEPOSITED BY STREET BY THE BAD WE SERVE BY THE BAD THE DEPOSITED BY STREET BY THE REPORTED BY STREET BY THE BAD WE SERVE BY THE BAD THE BAD OF SERVEN FOR THE STREET BY THE BAD WAS DEPOSITED BY STREET BY THE STREET BY T
  - OBTANHING ACCESS
    TRACKED SEDMENT OF PAYED SURFACES WILL BE REJACVED WITHIN 1 CALENDAR DAY OF DISCOVERY
    TRACKED SEDMENT ON PAYED SURFACES WILL BE RESTABILIZED AS PECESSARY TO ACHEVE REQUIRED COVER.

    \*\*REDS AUDERGOADS STABILIZATION WILL BE RESTABILIZED AS PECESSARY TO ACHEVE REQUIRED COVER.

    \*\*\*CONTRACTOR OF THE PROPERTY OF THE PROPERTY OF THE PROPERTY OF ACHIVE OF THE PROPERTY OF

SA BECORDEME REQUIREMENTS. CSW PREMIT TIERS 11.1 MAD 24 AND SETONOS AND SECOND SEADOR OF A SECOND SEC

EACH EAWT.

BY CHE EAWT.

BY C

## 7.0 POLLUTION PREVENTION MEASURES:

- 1) ANY CONSTRUCTION PRODUCTS AND LANDSCAPE MATERIALS THAT HAVE THE POTENTIAL TO LEACH
  DECLIFICATION PRODUCTS AND LANDSCAPE MATERIALS THAT HAVE THE POTENTIAL TO LEACH
  DECLIFICATION OF THE SESTING DURING COOKER (E. A. PARTIS SHEERING OF THE MOSSIBLE (STOFFEMALT THE NATE)
  2. PARTERIALS THE COLLECT AND THE THAT AND THAT STORMANTER STORAGE OF SUCH
  DECLIFICATION OF THAT SHOOLDEN MANIAZION OF CONTACT WITH STORAGEME (GSYFEMATT THAT 2.)
  3. HAZPROJUS MATERIALS AND TOKE WANTER THAT STORAGEME (GSYFEMATT THAT 2.)
  3. HAZPROJUS MATERIALS AND TOKE WANTER [E. G. D. CHEST, P. ELE ASSULLE THORAGEMENT SHAPED
  SOCKHETS, SETRICLEM ASSED PRODUCTS, WOOD PRESERVATIVES, ADDITIVES CURRING COMPOUNDS. AND
  ACCOMMENS TO TOKE THE SOLAGE AND THAT SHAPE AND TOKE THAT SHAPED
  SECONAMER CONTAMBER OF THE COLLECTED STORAGEMENT AND THE MATERIALS AND TOKE WAS OF THE GEST OF THE MOST AND TOKE THAT SHAPE AND TOKE WAS AND TOKE WAS GET OF THE COLLECTED STORAGEMENT AND TOKE THAT SHAPE AND TOKE WAS CONTROLAGE THAT SHAPE AND TOKE WAS CONTROLAGE THAT SHAPE AND TOKE WAS CONTROLAGED. AND PREMER TREAD THAT SHAPE AND TOKE WAS GET OF THE COLLECTED SHAPE AND TOKE WAS CONTROLAGED. AND PREMER TREAD TOKE THE COLLECTED SHAPE AND TOKE WAS CONTROLAGED. AND PREMER TREAD TOKED THAT SHAPE AND TOKE WAS CONTROLAGED. AND PREMER TREAD TOKED THAT SHAPE AND TOKE WAS CONTROLAGED. AND PREMER TREAD TOKED THAT SHAPE AND TOKED

THATA I STOTH LOADER PWALLED THORAGE STOTH DESCRIPTION TO SEEL TO SEE TO SEE THE STOTH STORES THAT STORES THE STORES TO SEE THE SECRETARY SEED OF LEAFED CHEMICALS.

THE REASONABLE STRESS TO PREVENT HE DISCHARGE OF SHILLED OF LEAFED CHEMICALS.

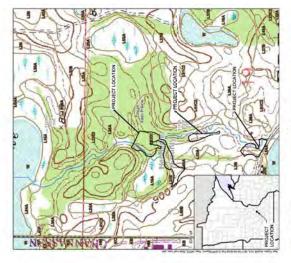
INCLIDING THE LUSE OF PROP PAIR OF A SECRETARY LIKE A IRECTARY LEGATED OF UNLOADED.

INCLIDING THE LUSE OF PROP PAIR OF A SECRETARY LIKES IN FESTIVE OF THE POR DAMAGE OF THE POR THE SHIPLES THE STRESS THE STRESS THE SHOWN THE SHIPLES THE SHOWN THE SHIPLES THE SHIPLES OF THE SHIPLES THE SHOWN THE SHIPLES THE SHIPL

## 8.0 PERMANENT COVER AND PERMIT TERMINATION CONDITIONS:

- COMPLETION STREAM OUNSEC CONTROLLY COVER LAWY EE YEAR STRAILED WITH PERMANENT COVER LOW COVER LAWY EE YEAR STRAILED WHITE STREET ATHE AS APPROPRIATE COMPLETION OF WORK TERMANENT COVER MAY RECLUEE THE FOLLOWING SECTIVITIES. SEEDING, MULCHING, SERBISHAWENT OF CROWN PERMATE STREAT STRAIL THE MAY STRAIL THE MAY STRAIL THE MAY STRAIL STRAIN N
- a ALL SOLI CISTURBINA CONSTRUCTION ACTIVITIES MANE BEEN COMPLETED AND PERMANENT COMPLIANS BEEN COMPLETED AND PERMANENT COMPLETED AND PERMANENT COMPLETED AND SECURISE MANE BEEN COMPLETED AND SECURISE MANE MANE MANE MAY ARRANGE AND SECURISE MANE CONSTRUCTION OF A UNISOD METERICIAN CONTROL OF A SHAD FITTED. THE CAPIC TO THE CAPIC CONTROL SECURISE ON THE BASE OF A SHAD FITTED AND SECURISE OF A SHAD FITTED OF A SHAD FITTED WAS REPORTED FOR CONTROL SECURISE ON THE BASE OF A SHAD FITTED WAS REPORTED SHAD CONTROL SHAP SECURISE ON THE BASE OF A SHAD FITTED WAS REPORTED ON SECURISE ON THE BASE OF A SHAD FITTED WAS A SHAD FITTED WAS CONTROL SHAP SECURISED.

  ALL ENDOMENT OF A SHAD FITTED WAS CONDITIONS SECURISE WAS SECURISED ON THE BASE OF THE BASE OF



10,000 SURFACE WATERS AND SOIL TYPES
Stormwater Pollution Prevention Plan
Hennepin County, Minnesota SCALE IN FEET 0 Statewide SSURGO Deta County Boundary Public Water Investory Water

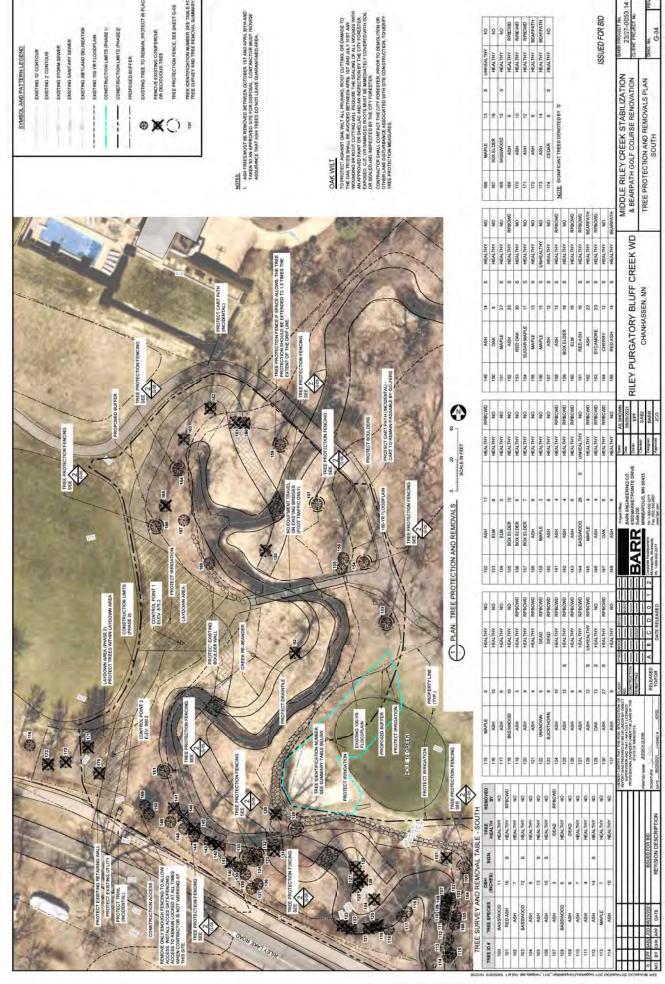
ÖÖ

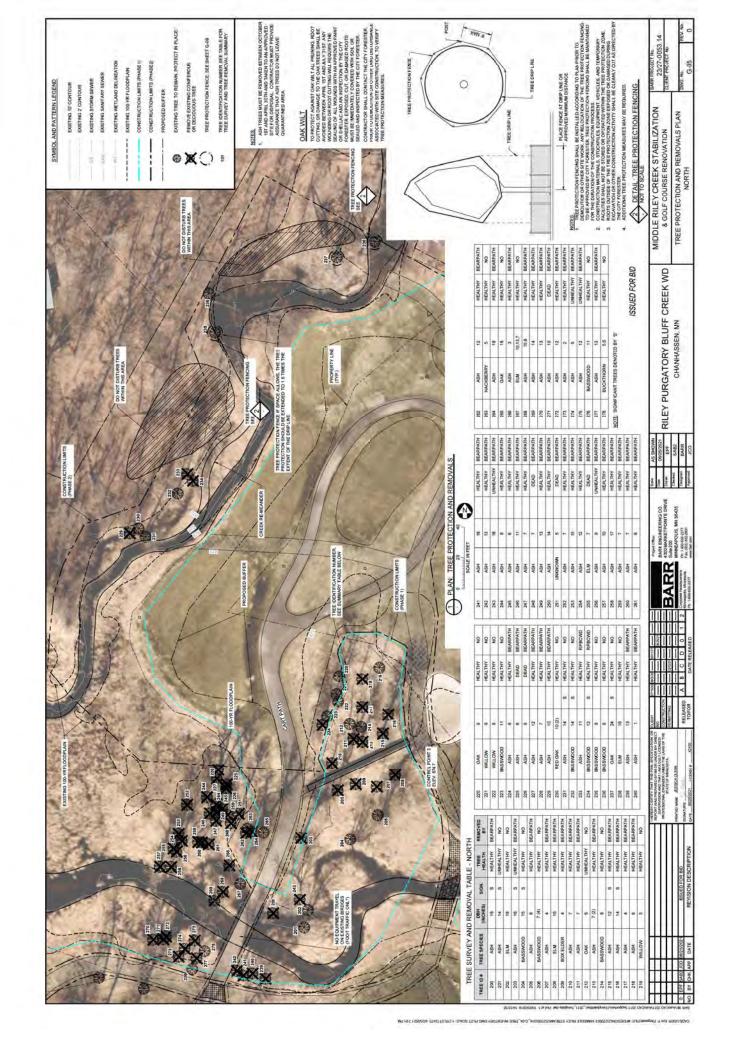
2007 (2007) (200 WHITEHAME ASSEAUGH

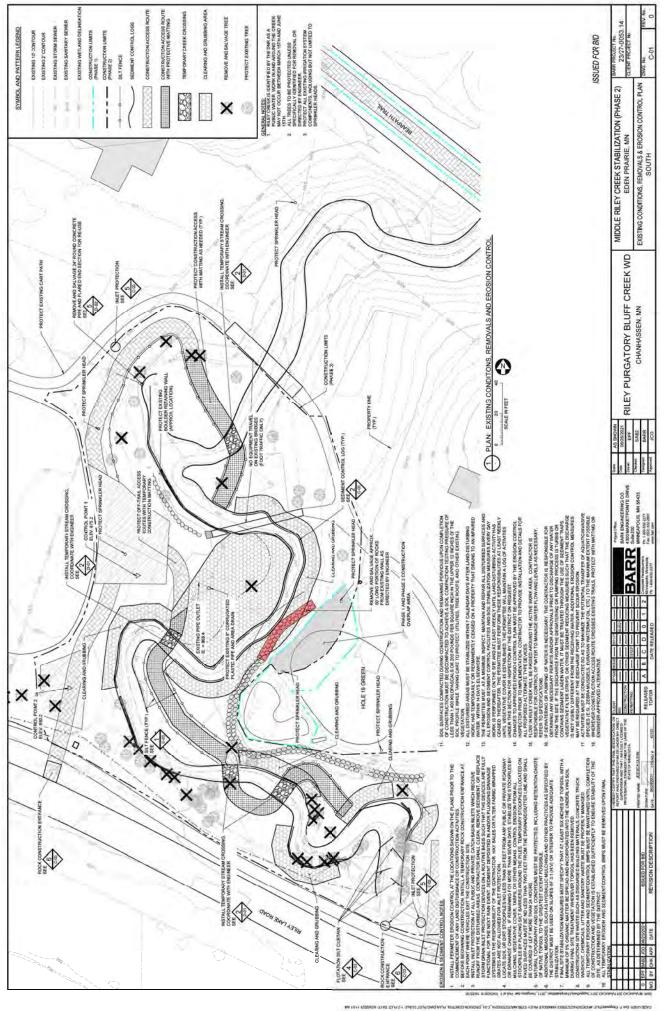
RILEY PURGATORY BLUFF CREEK WD CHANHASSEN, NN

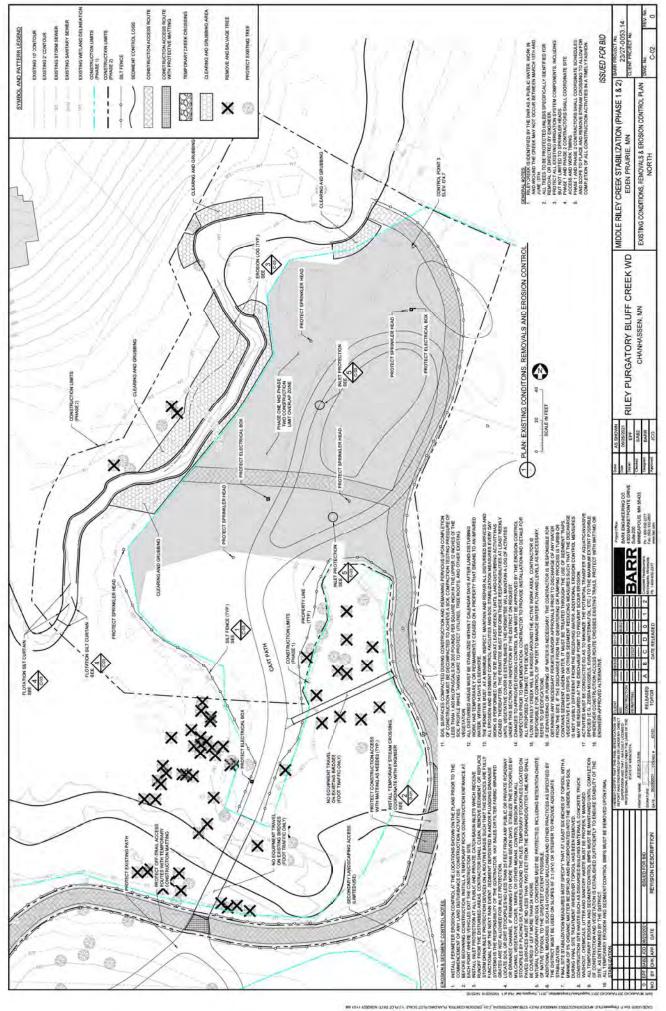
MG.Nb. G-03 STORMWATER POLLUTION PREVENTION PLAN (SWPPP) MIDDLE RILEY CREEK STABILIZATION & BEARPATH GOLF COURSE RENOVATION

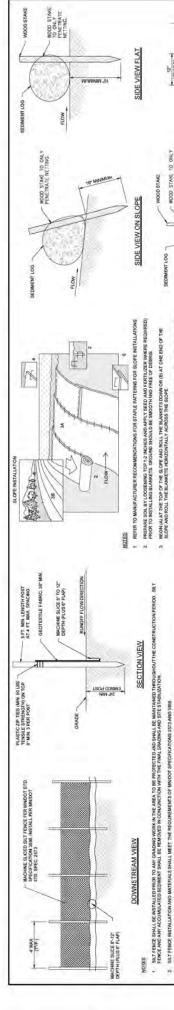
SSUED FOR BID











- THE EDGES OF PARALLEL BLANKETS MUST BE STAPLED WITH APPROXMATELY 6" DVERLAP, WITH THE UPHAL BLANKET ON TOP.

4 WHEN SECURENT BUILD UP REACHES IS OF TRIVET HEIGHT, THE SELT FENCE SHOUND DRE REMOND DREASEDOND SLIT FENCE INSTALLED UPSTREAM OF THE DUSTING FENCE AT A SUITABLE DISTANCE.

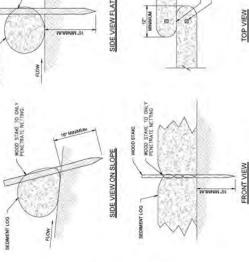
3 NO HOLES OR GAPS SHALL BE PRESENT INUNDER SILT FENCE. PREPARE AREA AS NEEDED TO SWOOTH SURFACE OR REMOVE DEBRIS

WHEN SHUGENAR RECESSARY WAS SHUCE AT NOOT ACCORDING TO SHUCE DETAIL THACK THE BIND POST OF THE SECOND TEACE INSOCT THE BIND POST OF THE MISS TEACE. ROOTE OF THE THACK THACK THE POST OF THE PROST TEACE. ROOTE THE POST OF TH

1 DETAIL SILT FENCE - MACHINE SLICED

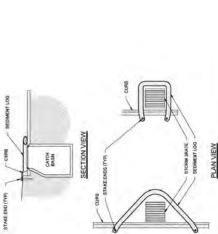
- WHEN BLANKETS MUST BE SPLICED DOWN THE SLOPE, PLACE BLANKETS END OVER END (SHINDLE THE THIN APPROXIMATELY OVERLAP STAPLE THROUGH OVERLAPPED AREA, APPROXIMATELY TO PART.
  - BLANKET MATERIALS SHALL BE AS SPECIFIED OR AS APPROVED BY ENGINEER

2 DETAIL EROSION CONTROL BLANKET - INSTALLATION OF TO SCALE



- INSTALL SEDIMENT LOG ALONG DONTOURS (CONSTANT ELEVATION)
- NO GAPS SHALL BE PRESENT UNDER SEDIMENT LOG. PREPARE AREA AS NEEDED TO SMOOTH SURFACE OR REMOVEDEBRIS.
  - 3 REMOVE ACCUMULATED SEDIMENT WHEN REACHING 1/3 OF LOG HEIGHT.
- 4 MANTAN SEDMENT LOG THROUGHOUT THE CONSTRUCTION PERIOD AND REPAIR OF BEDLACED AS REQUIRED.





# INLET PROTECTION SHALL BE INSTALLED PRIOR TO ANY GRACING WORK IN THE AREA TO BE PROTECTED FOR MAEDINATE FOLLOWING GACHINGSHIN INSTALLATION, AND BHALL BE AMENTANED THROUGHOUT THE CONSTRUCTION PERIOD.

- MATERIALS SHALL BE SUFFICIENT TO ALLOW F.OW WHILE BLOCKING SEDIMENT NO HOLES OR GAPS SHALL BE PRESENT INVINDER SEDIMENT LOG
  - INLET PROTECTION SHALL BE CLEANED AS REQUIRED

4 DETAIL FLOTATION SILT CURTAIN

REMOVE SILT CURTAIN FOLLOWING SITE STABILIZATION OR AS DIRECTED BY ENGINEER MANTAN SIJ CURTAN AND REPAIR OR REPLACE AS REQUIRED TO PREVENT DISC PROTECTED WATER BODY REMOVE ANY ACCUMULATED SEDIMENT PRIOR TO REMOVAL OF SLT CURTAIN SILT CURTAIN MATERIALS SHALL CONFORM TO MAIDOT SPECIFICATION 3887.

MATERIALS AND ANY ACCUMULATED SEDMENT SHALL BE REMOVED IN CONLINCTION WITH THE FINAL GRADING AND SITE STABILIZATION.





GEOTEXTILE FABRIC (OPTIONAL

EXPAND FOR TURNING ADMIS AS REQUIRED

ISSUED FOR BID

23/27-0053.14 CLENT PROJECT No.	5MS No C-03 0
MIDDLE RILEY CREEK STABILIZATION (PHASE 2). EDEN PRAIRIE, MN	EROSION CONTROL DETAILS
RILEY PURGATORY BLUFF CREEK WD	CHANHASSEN, MN
AS SHOWN 06/25/02:1 EPF	SAB2 BARR JGO
Some	Despet Despet
RAPR ENGINEERING CO.  RAPREDO MARKETPOINTE DRIVE.  SURVEYOR	MINITEA POLIS, MN 55425 COCOMP HANSQUARM: PR 5-406-602/2277 MYNEADON, MAYNENSES PR 1-400-602/2277 WHAT ARE A WARNENSES PR 1-400-602/2277 WHAT A WARNENSES
9/7 EANLEY STREET STREE	TOPOR DATE RELEASED
HARTHER CHAINT THAT PRES PANA WERECACHON, OT CLASS INTO SERVICE ACCOUNTS OF CHAIN AND	PRINTED MAKE ASSECT CASON  ROHATURE  CANTE DESCRIPTION LICENSE # 47102
	ISSUED FOR BID REVISION DESCRIPTION

CLIFTAIN WEIGHT SHALL BE HEAVY ENOUGH TO HOLD CURTAIN VERTICAL IN CURRENT AND WAVES TYPICAL FOR THE STE ELIMINATE ANCHOR AND CABLE FOR WATER DEPTHS LESS THAN 3-0" OR DISTANCE BETWEEN SHORE ANCHORS FOR TENSION CABLE OF LESS THAN 100"

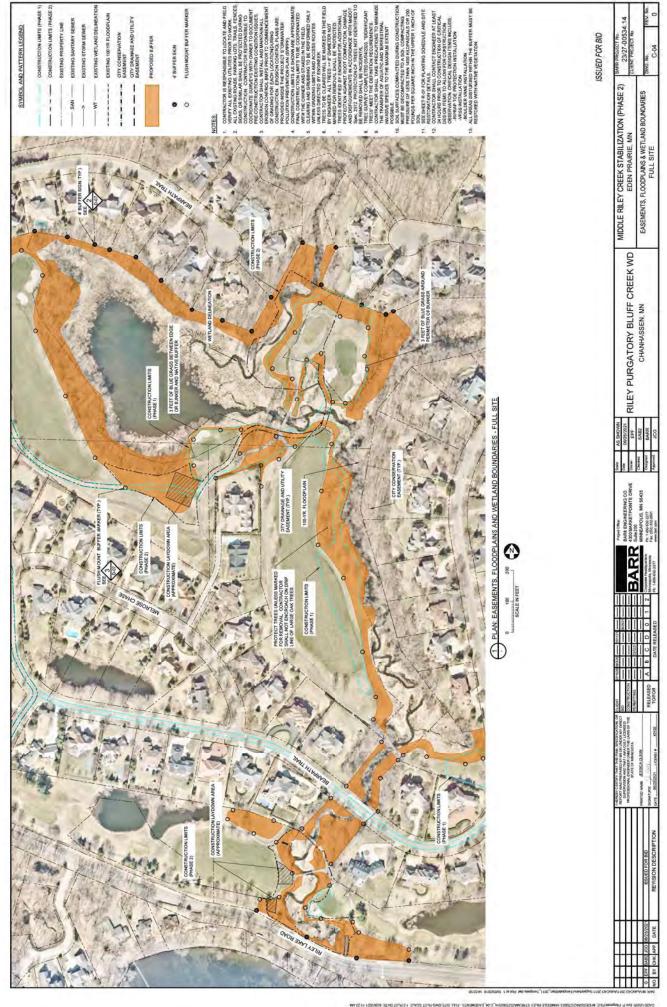
INSTALL SILT CURTAIN PRIOR TO ANY CONSTRUCTION ACTIVITIES IN AREAS DRAMING TO OPEN WATER OR WORK IN WATER

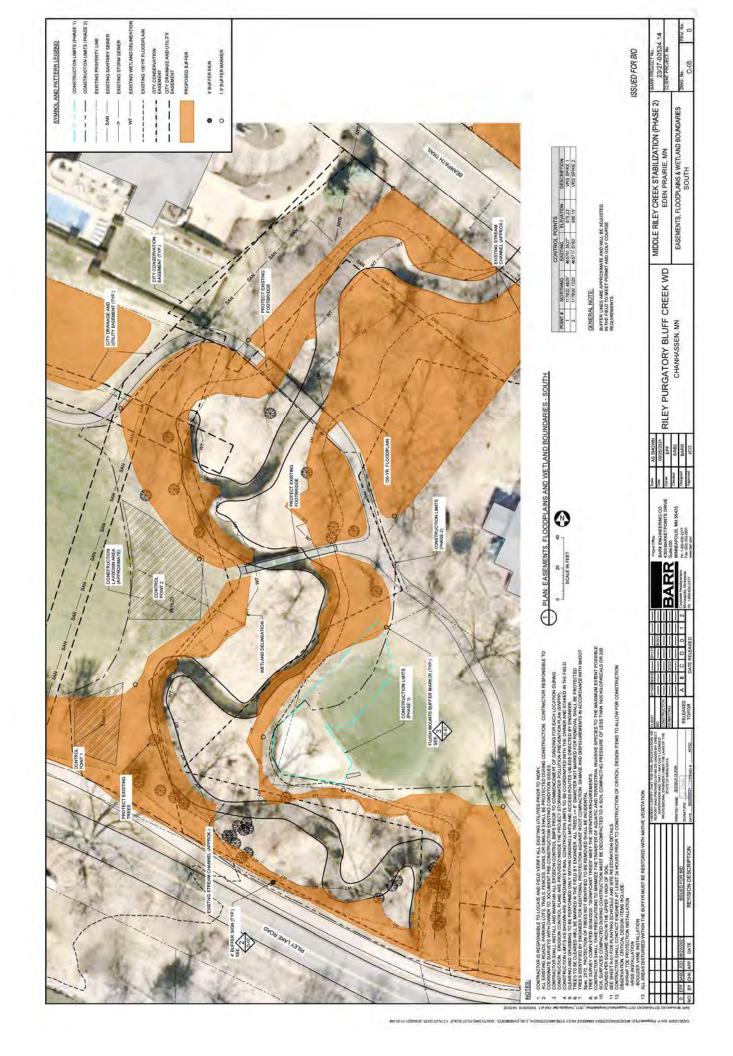
SECTION

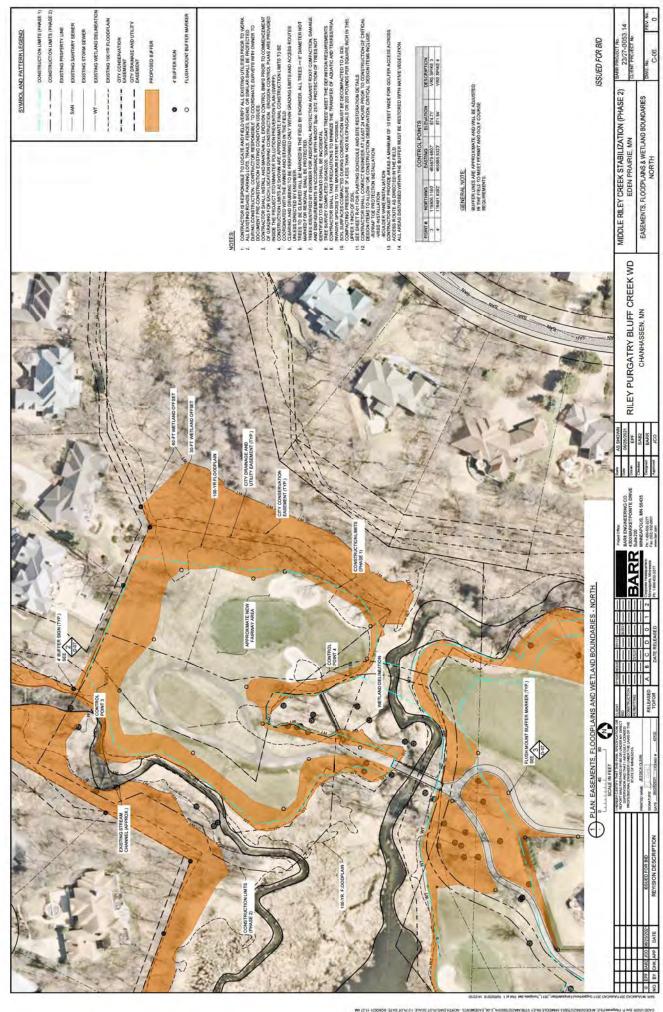
BOTTOM -

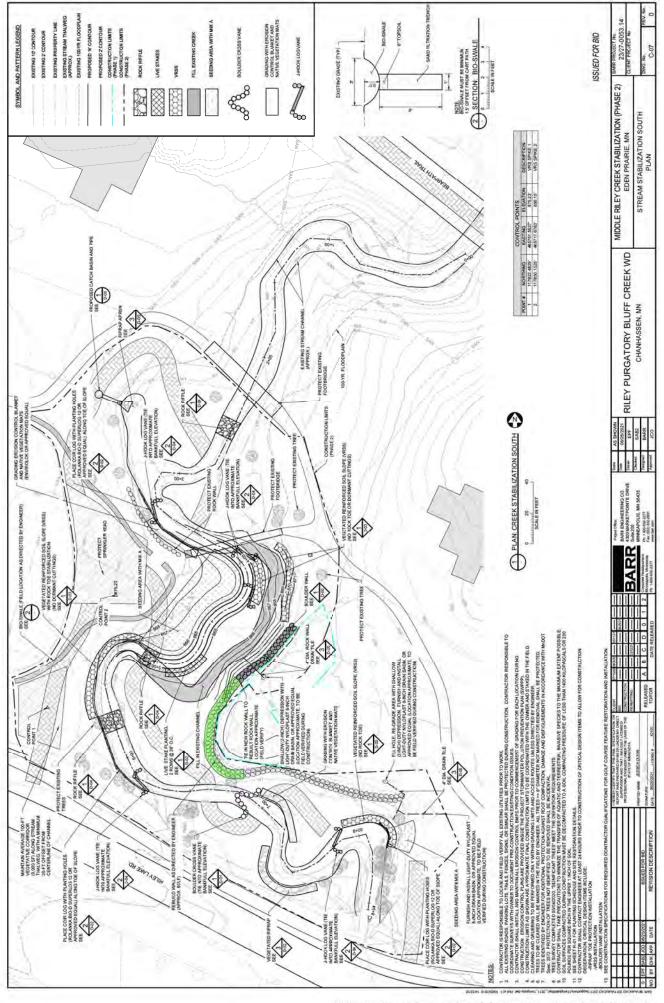
CPEN WATER IPROTECTED SIDES


SALVANIZED ANCHOR CABLE FOR DEPTHS -3 17 OR CURTAIN LENGTH > 100 LF) ANCHOR @ 100 SPACING (MAX) ANCHOR TENSION CABLE AT SHORE AT BOTH ENDWITH STEEL POSTS OF DIAMETER AND LENGTH SUFFICIENT TO PREVENT BENDING AND PULL-CUT.

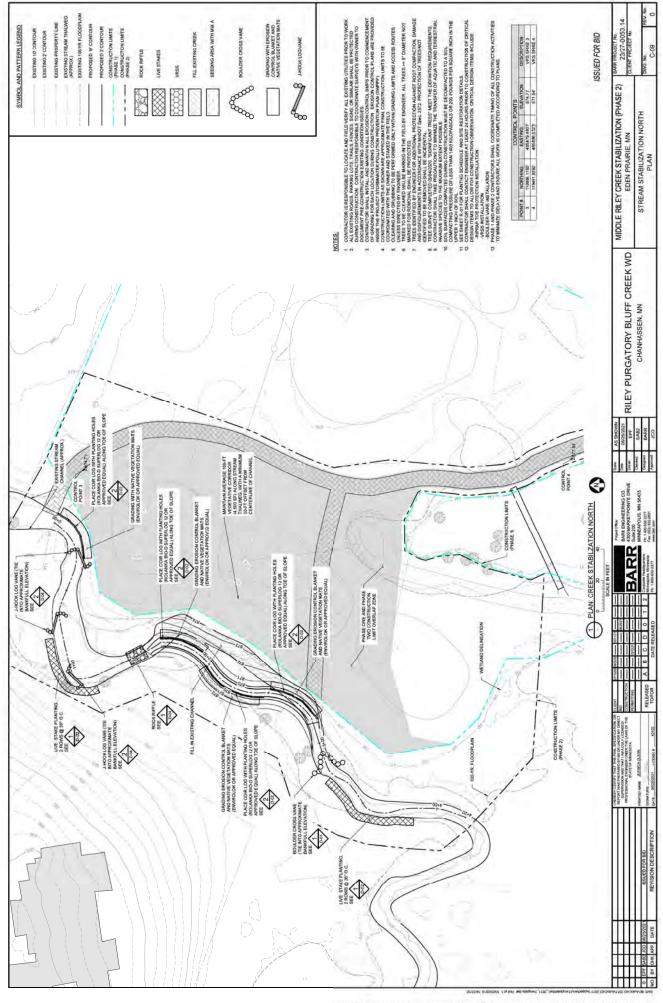





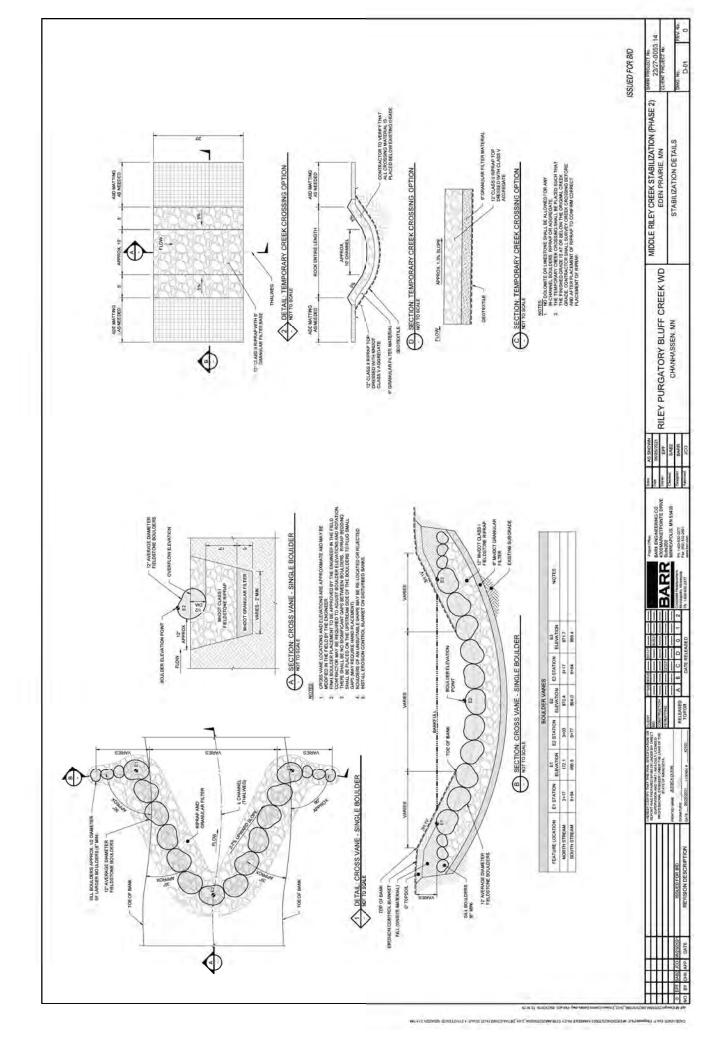


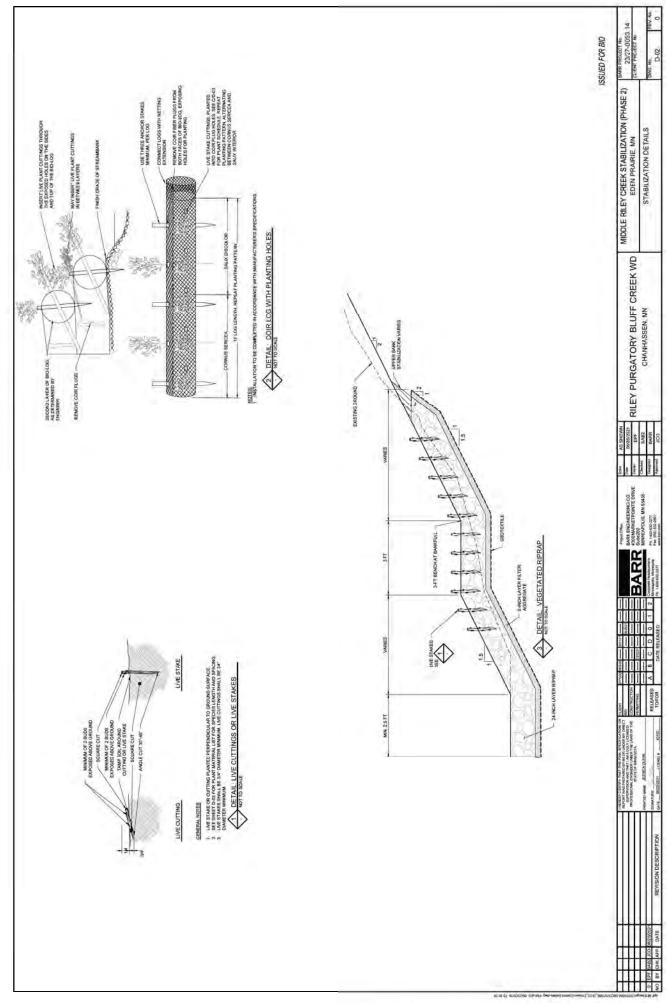


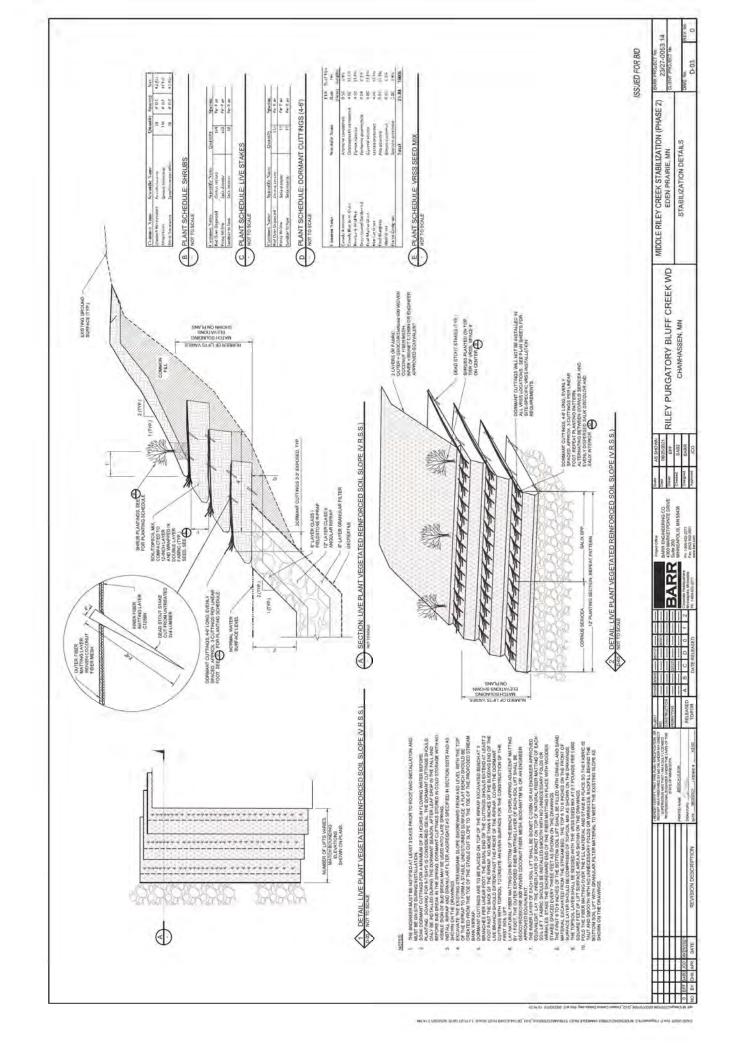


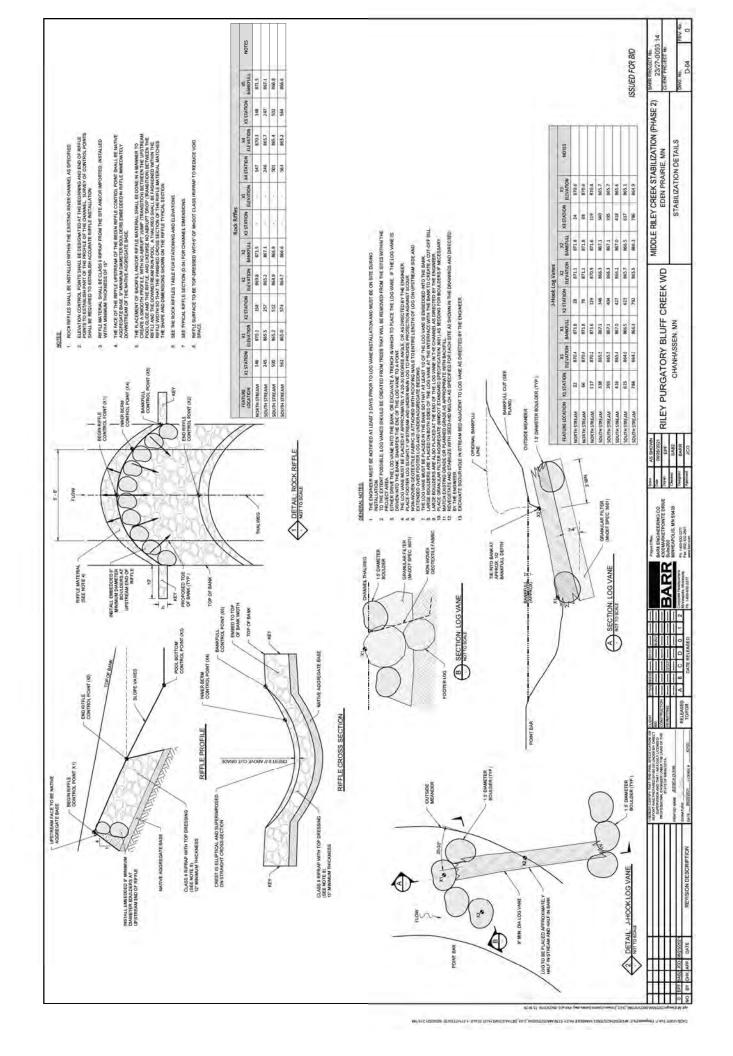


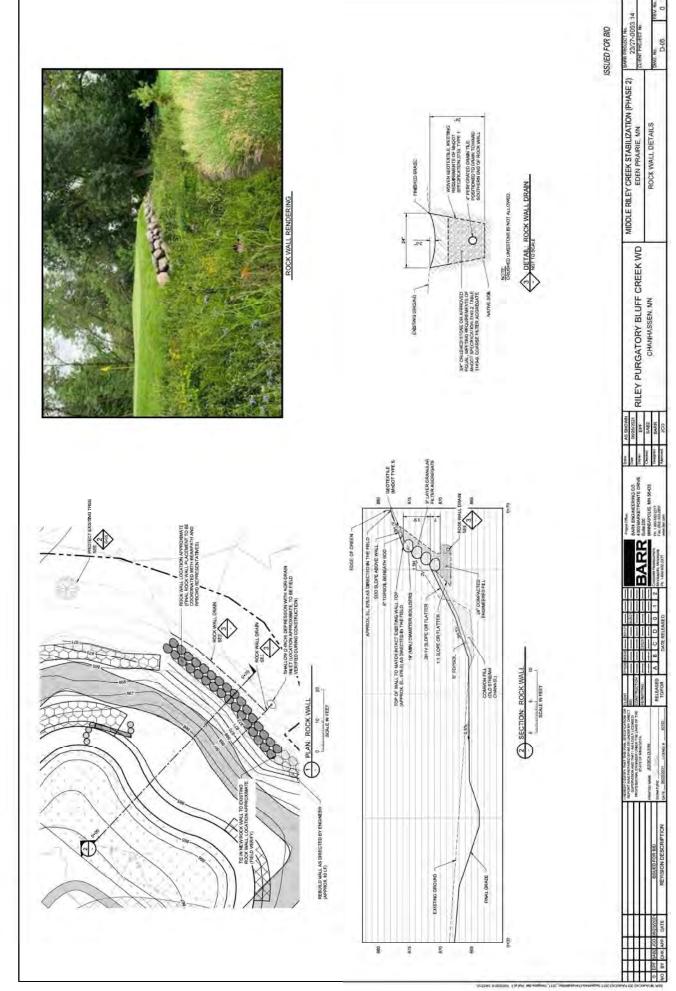


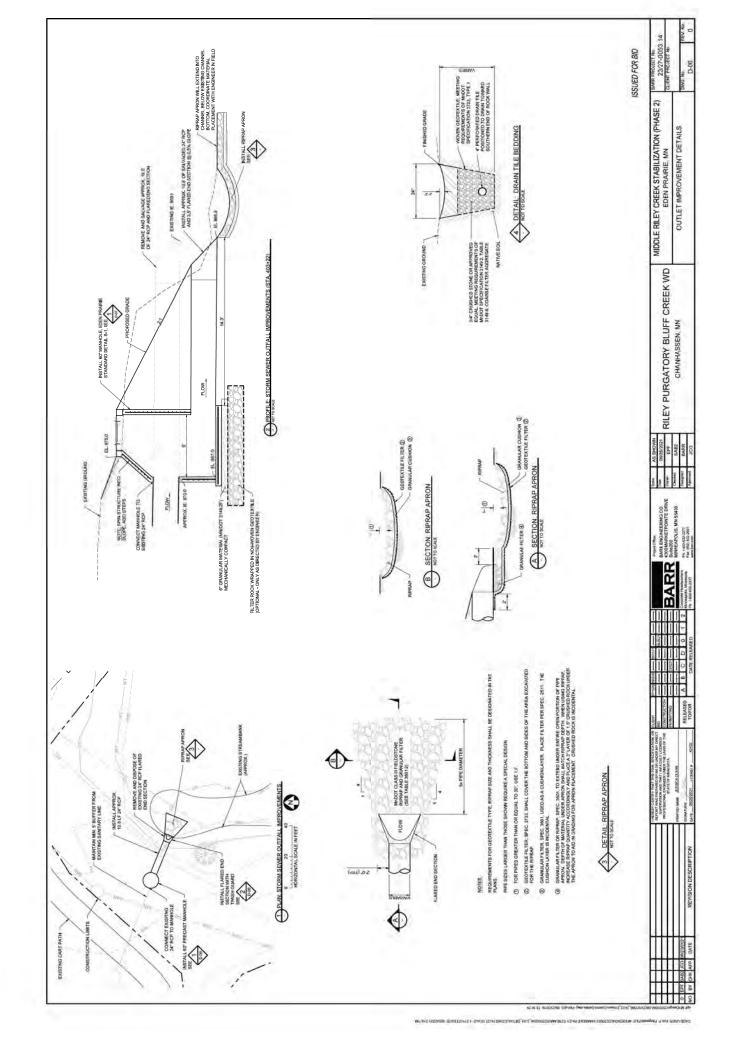


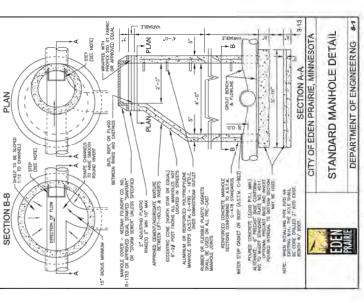














NOTES:
1. SIGNS TO BE INSTALLED AT LOCATIO
ON DIRECT COM.

- SIGNS TO BE ADDED TO DAISTING POSTS, RELOCATE EXISTING SIGN ON POSTS AS MECESSARY TO FIT BOTH SIGNS.
- CONTRACTOR TO OBTAIN SIGN DESIGN FROM ENGINEER PRIGR TO MAKING SIGNS.
- POSTS SHALL BE PANTED GREEN, 3 LBST BOXTS SHALL BE TAMPER PROOF

2 DETAIL BUFFER SIGN INSTALLATION

3 DETAIL: FLUSH MOUNT BUFFER MARKERS

CITIS, WITH A WIGHER OWNER OF 3 HONES.

2 BUTTER WATER TO BE CONTOCEDO A JOHNSEE

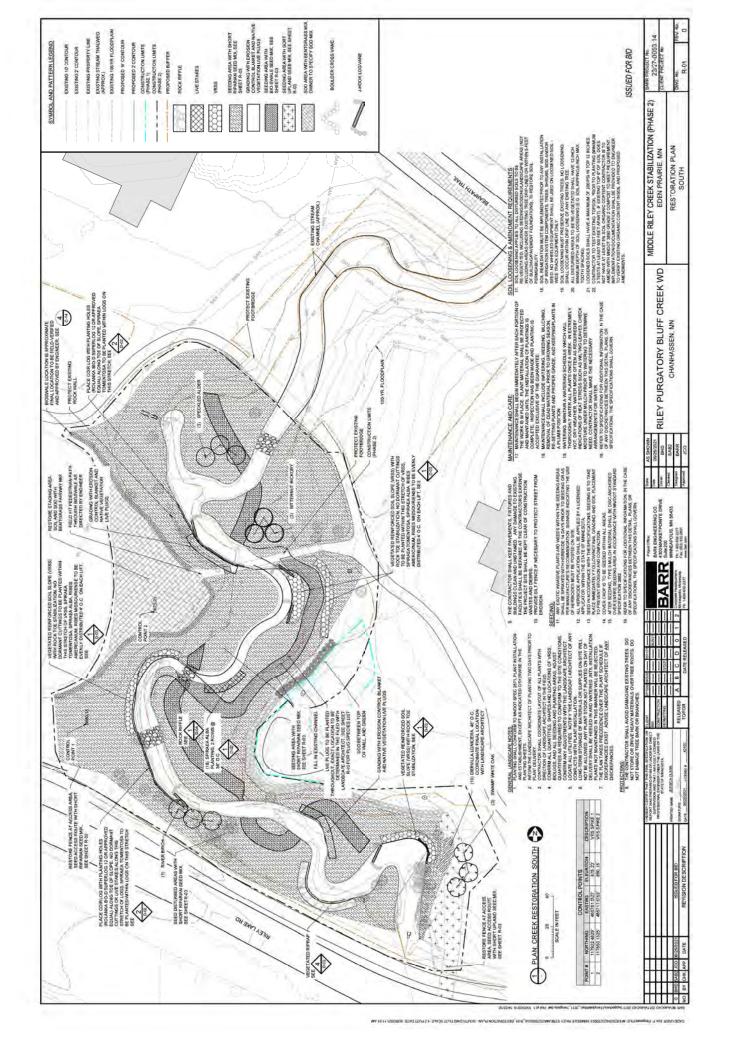
3 WATERALL TO DE CONTOCEDO A JOHNSEE

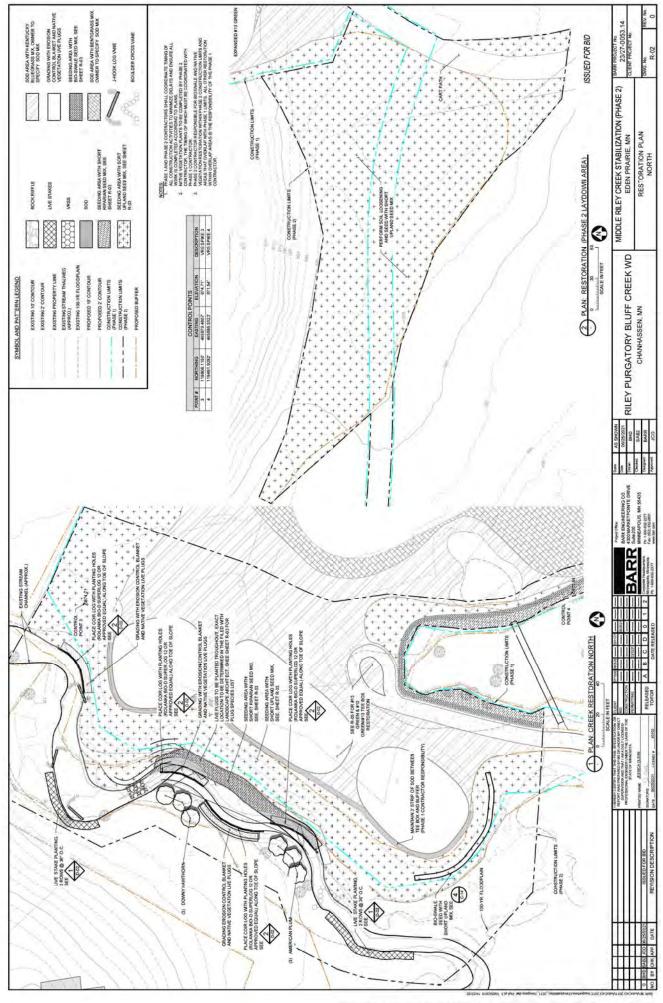
4 BUTTER WATERALL TO DE CONTOCEDO A MAGNITURA


5 BUTTER WASHER TO BE INCHINED TO THE BUTTER OF THE STATEMENT OF HIS MASH TO THE PROPERTY OF A BUTTER OF THE STATEMENT OF A MASH TO THE STATEMENT OF A BUTTER OF THE STATEMENT OF

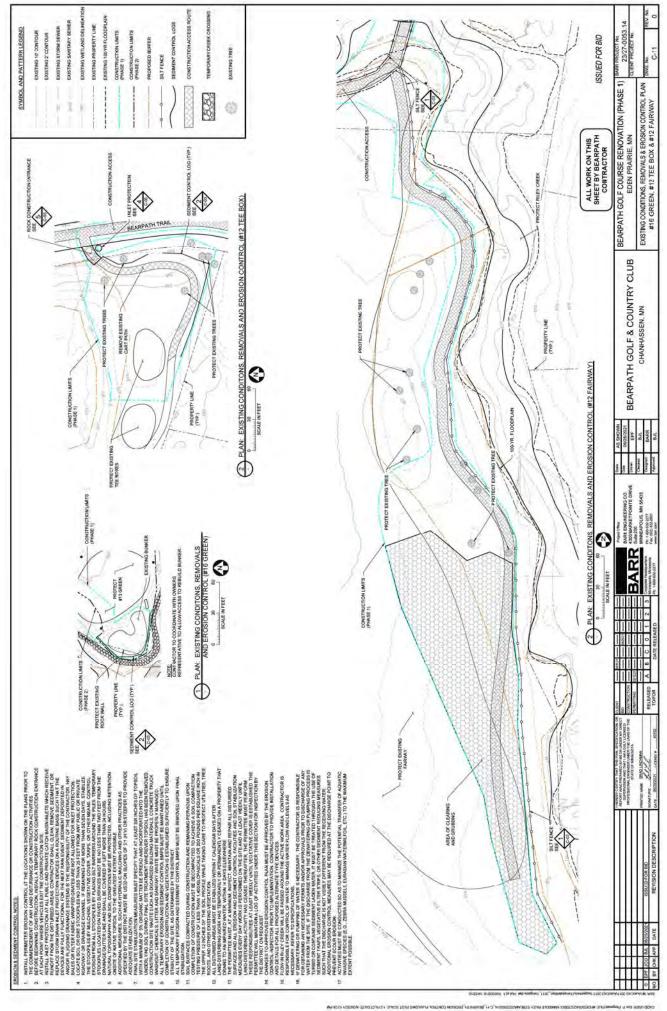


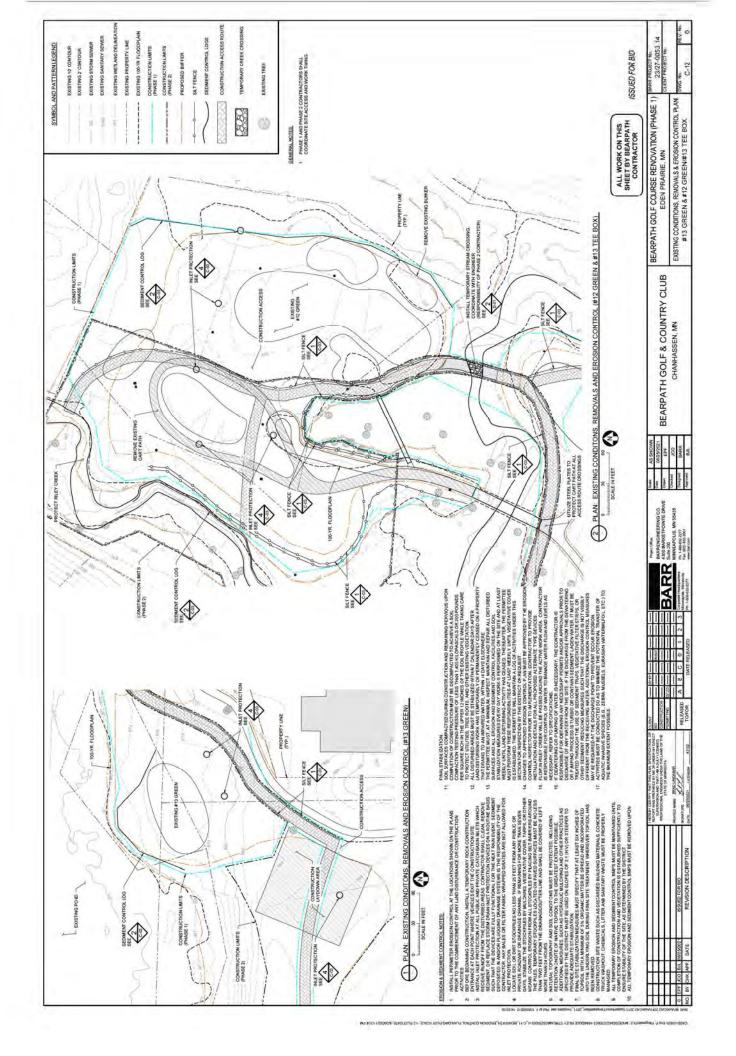
D-07




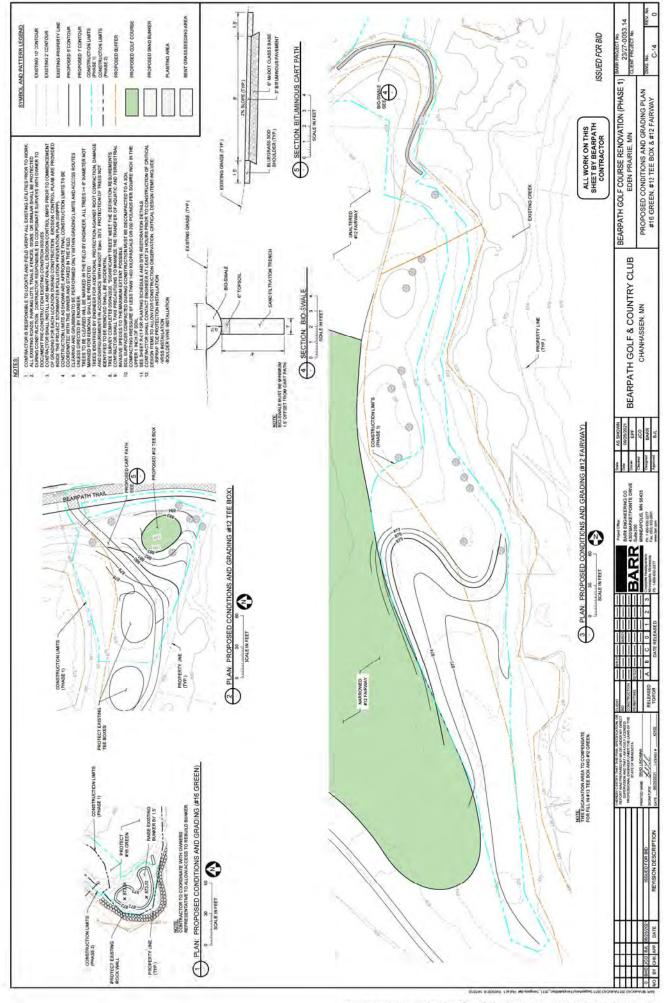


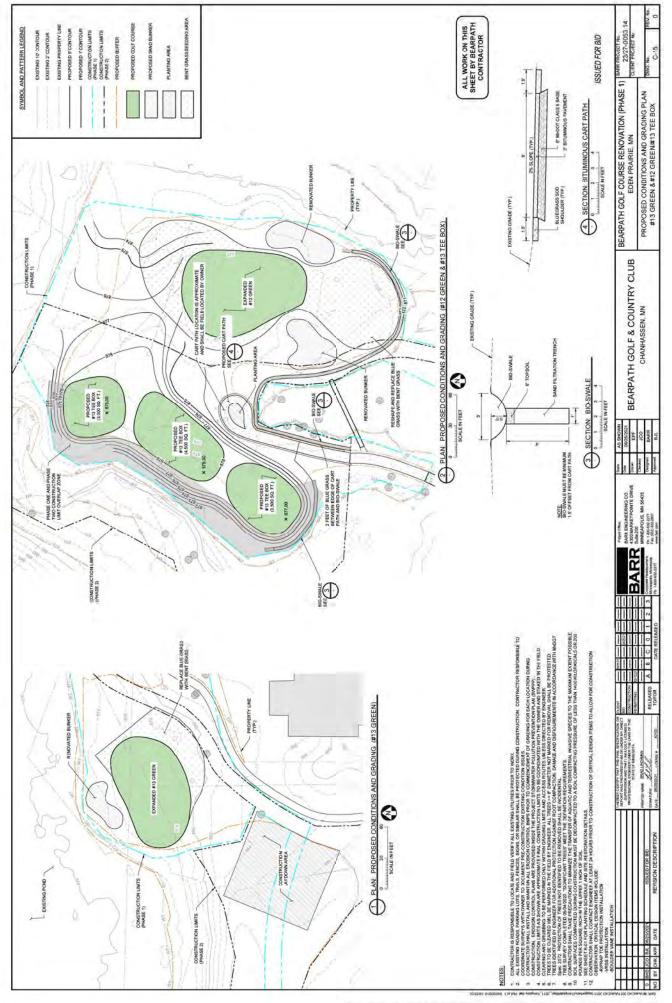


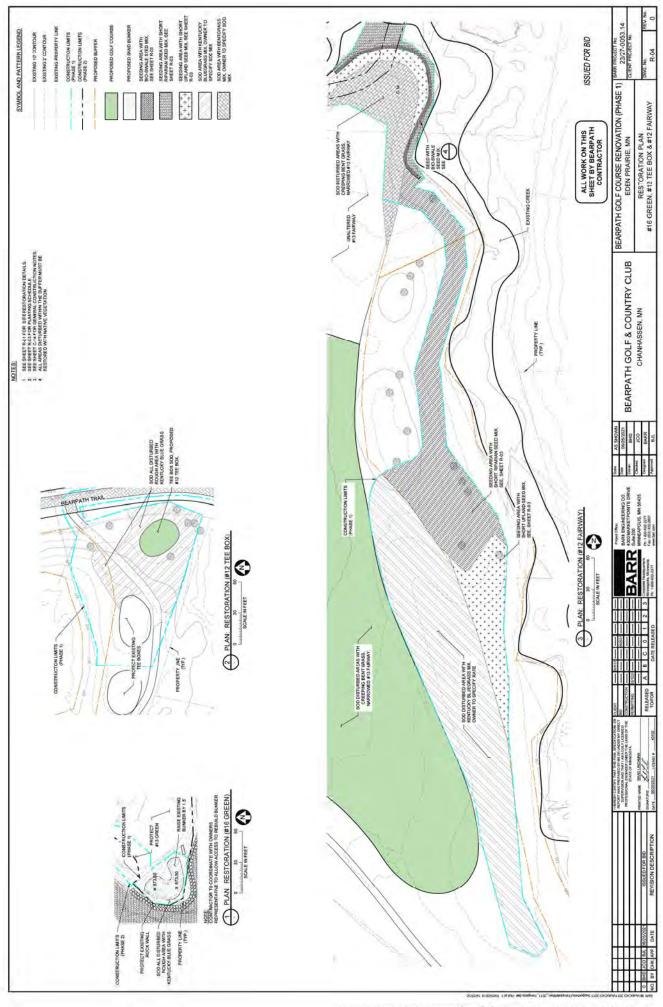


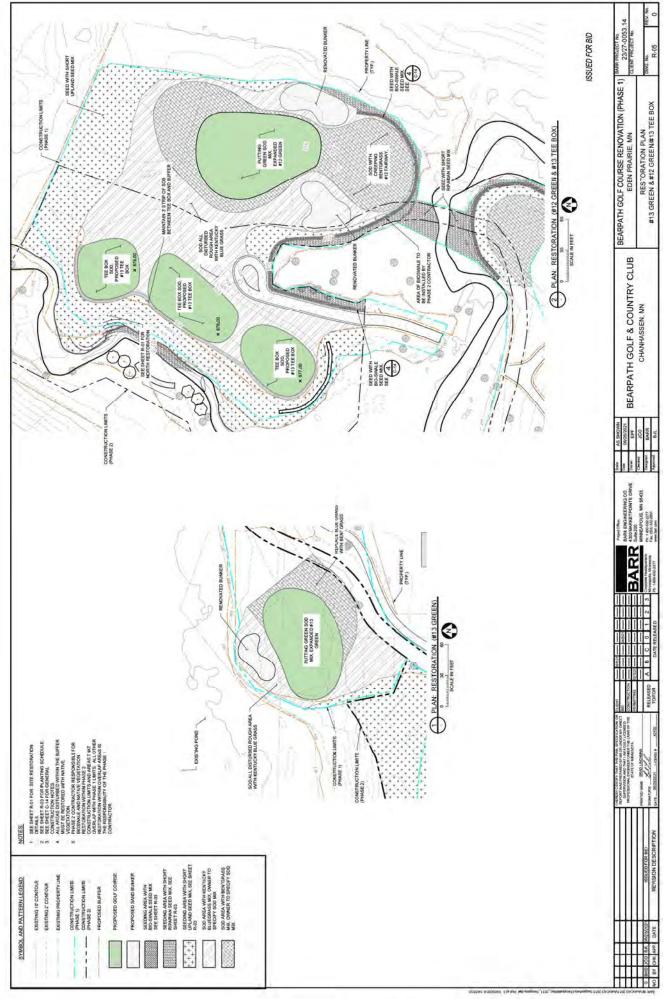














## Memorandum

To: Riley-Purgatory-Bluff Creek Watershed District Board of Managers

From: Heather Hlavaty and Scott Sobiech, Barr Engineering

Subject: Pioneer Trail Wetland Restoration Project - Recommendation to Award Project

**Date:** July 29, 2021 **Project:** 23/27-0053.14 030

**c**: Terry Jeffery – RPBCWD Interim Administrator

### **Recommended Board Action**

It is recommended that the RPBCWD Board of Managers:

- 1) Award the project to Sunram Construction, Inc. at the bid price of \$295,098.00.
- 2) Authorize the President or interim administrator to sign the Notice of Award, execute the contracts, and sign the Notice to Proceed at the appropriate points in the contracting process.
- 3) Authorize the interim administrator to execute change orders within 10% of the contract amount.
- 4) Authorize Barr Engineering to revise the construction drawings as needed on a time and expense should RPBCWD be unable to secure the necessary property rights to fully remove the small portion of retaining wall on adjacent property.

The Pioneer Trail wetland restoration project is located within the Bluff Creek watershed, on the north side of Pioneer Trail just east of CSAH 101 in Chanhassen, Minnesota. The site receives drainage from a 98-acre watershed consisting of primarily low- and single family detached residential, undeveloped and agricultural land, and open-space/park areas. Within the 7.32-acre site, is a wetland that is comprised of fresh wet meadow, wet-mesic prairie, and shallow marsh. All three of these community types are rated as having low vegetative diversity and integrity. The site is currently dominated by invasive species. Reed canary grass is the primary species covering a large portion of the eastern section of the project site in the wet meadow and wet mesic prairie communities. Invasive cattail is dominant in portions of the shallow marsh community. Kentucky bluegrass, dandelion, pigweed, burdock, curly dock, common plantain, thistle, and creeping charley are abundant in the upland areas along the south, west, and northern edges of the site. Non-native invasive Amur maple is also present in the northern and southeastern edges of the site.

The proposed project includes blocking the existing draintile, replacement of the surface outlet, grading within an existing wetland to increase floodplain storage, and restoration of land surrounding and within an existing wetland with native and diverse wetland and upland vegetation. The proposed project does not change drainage patterns in the watershed and decreases the total impervious area within the site from 0.08 to 0.01 acres. The work includes excavation within the delineated wetland but will not result in

To: Riley-Purgatory-Bluff Creek Watershed District Board of Managers

From: Heather Hlavaty and Scott Sobiech, Barr Engineering

Subject: Pioneer Trail Wetland Restoration Project - Recommendation to Award Project

Date: July 29, 2021

Page: 2

the placement of fill within the wetland. A very small portion of the work show on the construction drawings includes removal of a small section of retaining wall and associated site grading that extends onto adjacent, private property. Interim Administrator Jeffery plans to work with the private property owner to convey the necessary property rights to RPBCWD. If the necessary property rights are unable to be secured, that portion of the work would need to be eliminated from the construction documents.

The RPBCWD Board of Managers ordered the Pioneer Trail wetland restoration project at the April 2020 regular meeting for the design and preparation of construction documents for the recommended project from the feasibility study. The RPBCWD Board of Managers authorized bidding at their June 2021 meeting. Following the Board's authorization, the project was bid in July 2021. An advertisement for bid was circulated in local publications and on Quest Construction Data Network (CDN). Bids were opened on July 28, 2021 at a virtual bid opening. Four bids were received and are listed below in Table 1.

Table 1. Summary of Bids Received for the Pioneer Trail Wetland Restoration Project

Bidder	Total Base Bid Entered on the Bid Form
Sunram Construction, Inc.	\$295,098.00
G.F. Jedlicki, Inc.	\$297,061.00
Minnesota Native Landscapes, Inc.	\$297,131.00
Urban Companies	\$391,735.00
<sup>1</sup> Engineer's opinion of probable cost was \$468,000.	

After verifying the bid price, Sunram Construction, Inc. is the lowest bidder. As required in the instruction to bidders, the Engineer notified Sunram to submit its bid security in hard-copy wet-signature form.

It is recommended that the RPBCWD Board of Managers:

- Award the project to Sunram Construction, Inc. at the bid price of \$295,098.00.
- We also recommend authorizing the President or interim administrator to sign the Notice of Award, execute the contracts, and sign the Notice to Proceed at the appropriate points in the contracting process.
- We also recommend authorizing the interim administrator to execute change orders within 10% of the contract amount.

If the Board of Managers decides to award the project the following would be completed:

- An Authorized Representative signs the Notice of Award to be sent to the successful bidder
- Successful bidder provides the following information:
  - Fully-executed Notice of Award
  - Three fully-executed counterparts of the Form of Agreement

To: Riley-Purgatory-Bluff Creek Watershed District Board of Managers

From: Heather Hlavaty and Scott Sobiech, Barr Engineering

Subject: Pioneer Trail Wetland Restoration Project - Recommendation to Award Project

Date: July 29, 2021

Page: 3

- o Performance and Payment Bond
- Certificate of Insurance and all other insurance documentation identified in the Contract Documents
- Barr Engineering will coordinate with the successful bidder regarding the construction schedule
- Notice to Proceed is issued in August
- Construction begins within 10 days of Notice to Proceed with work being substantially completed by May 15, 2022.



## Memorandum

To: Riley-Purgatory-Bluff Creek Watershed District Board of Managers

From: Heather Hlavaty and Scott Sobiech, Barr Engineering

Subject: Rice Marsh Lake Water Quality Treatment Project - Recommendation to Award Project

**Date:** July 30, 2021 **Project:** 23/27-0053.14 028

**c**: Terry Jeffery – RPBCWD Interim Administrator

## **Recommended Board Action**

It is recommended that the RPBCWD Board of Managers:

- 1) Award the project to Meyer Contracting, Inc. at the bid price of \$593,384.30.
- 2) Authorize the President or interim administrator to sign the Notice of Award, execute the contracts, and sign the Notice to Proceed at the appropriate points in the contracting process.
- 3) Authorize the interim administrator to execute change orders within 10% of the contract amount.

The Rice Marsh Lake water quality improvement project is located within the Riley Creek watershed, on the north side of Rice Marsh Lake, just south of Dakota Lane in Chanhassen, Minnesota. The site receives drainage from a 232-acre watershed consisting of primarily low- and medium-density residential, commercial, and open-space/park areas with some undeveloped, institutional, and high-density residential areas. Discharge enters the 0.64-acre site though an existing storm sewer flowing directly into the constructed pond before reaching Rice Marsh Lake. Water quality data collected by the RPBCWD from 2016 through 2018 reveals high levels of TSS, TP, and TDP discharging to the existing pond within the riparian wetland to Rice Marsh Lake through from the existing storm sewer.

The design of the proposed system includes, but is not limited to: removal and replacement of existing storm catch basin manholes; clearing and grubbing; installation of low-flow weir and bypass storm sewer, manholes and pre-fabricated stormwater filtration treatment system, and inline slide gate; construction of filtration rain garden; bituminous trail replacement; erosion and sediment control; soil rehabilitation, site restoration with native and pollinator plantings; and maintaining/establishing buffer for Rice Marsh Lake.

The RPBCWD Board of Managers ordered the Rice Marsh Lake water quality improvement project at the January 2021 regular meeting for the design and preparation of construction documents for the recommended project from the feasibility study. The RPBCWD Board of Managers authorized bidding at their July 2021 meeting. Following the Board's authorization, the project was bid in July 2021. An advertisement for bid was circulated in local publications and on Quest Construction Data Network (CDN).

To: Riley-Purgatory-Bluff Creek Watershed District Board of Managers

From: Heather Hlavaty and Scott Sobiech, Barr Engineering

Subject: Rice Marsh Lake Water Quality Treatment Project - Recommendation to Award Project

Date: July 30, 2021

Page: 2

Bids were opened on July 29, 2021 at a virtual bid opening. Three bids were received and are listed below in Table 1.

Table 1. Summary of Bids Received for the Rice Marsh Lake Water Quality Treatment Project

Bidder	Total Base Bid Entered on the Bid Form
Meyer Contracting, Inc.	\$593,384.30
G.F. Jedlicki, Inc.	\$744,400.00
Lametti and Sons, Inc.	\$786,306.00

<sup>&</sup>lt;sup>1</sup>Engineer's opinion of probable cost was \$525,000.

After verifying the bid price, Meyer Contracting, Inc. is the lowest bidder. As required in the instruction to bidders, the Engineer notified Meyer to submit its bid security in hard-copy wet-signature form.

It is recommended that the RPBCWD Board of Managers:

- Award the project to Meyer Contracting, Inc. at the bid price of \$593,384.30.
- We also recommend authorizing the President or interim administrator to sign the Notice of Award, execute the contracts, and sign the Notice to Proceed at the appropriate points in the contracting process.
- We also recommend authorizing the interim administrator to execute change orders within 10% of the contract amount.

If the Board of Managers decides to award the project, the following would be completed:

- An Authorized Representative signs the Notice of Award to be sent to the successful bidder
- Successful bidder provides the following information:
  - Fully-executed Notice of Award
  - o Three fully-executed counterparts of the Form of Agreement
  - o Performance and Payment Bond
  - Certificate of Insurance and all other insurance documentation identified in the Contract Documents
- Barr Engineering will coordinate with the successful bidder regarding the construction schedule
- Notice to Proceed is issued in August
- Construction begins within 10 days of Notice to Proceed with work being substantially completed by June 1, 2022.



18681 Lake Drive East Chanhassen, MN 55317 952-607-6512 www.rpbcwd.org

## **MEMORANDUM**

**TO:** Board of Managers

**FROM:** Terry Jeffery, Interim District Administrator

**DATE:** July 29, 2021

**RE:** Recommendation for Professional Services

Staff is recommending the following consultants be engaged for services and is requesting the Board of Managers to direct legal counsel to draft a contract as applicable and direct Interim Administrator Jeffery to sign the contracts.

Services Firm

Accounting Services	Redpath
Auditing Services	Abdo Eick and Meyers LLP
Banking and Investment Services	PMA4M
IT Managed Services	Imagine IT
Legal Services	Smith Partners PLLP

## **MEMORANDUM**

DATE: August 3, 2021

TO: Managers and Administrator

Riley Purgatory Bluff Creek Watershed District (RPBCWD)

FROM: Larry A. Koch, manager RPBCWD

RE: COVID-19

COVID-19, especially the Delta variant, poses a significant and continuing threat to the health and safety of public including vaccinated individual, be they managers, staff, invitee etc. as has been amply demonstrated by scientific evidence, COVID-19 poses a special threat to those who would not been vaccinated. Besides the threat to a person's health, employees stricken with COVID-19 cost the District in terms of lost work time, disability benefits and health insurance. Several vaccines for COVID-19 are readily available to all individuals in the state of Minnesota. In is much as watershed districts are created by the Minnesota legislature for the purpose of making decisions regarding protection of our water bodies based upon science, it would be contrary to that purpose to allow any employee eligible to be vaccinated for COVID-19 to be employed by the District and not be vaccinated. In addition, the recent surge in COVID-19 cases for the Delta variant, as prompted government agencies to not only continue, but to reinstate and revise their recommendations to protect the public from the Delta variant, including but not limited to the use of masks, social distance and personal hygiene.

Therefore, I moved the adoption of the following resolution: BE IT RESOLVED

- 1. That as the District president has determined that COVID-19 continues to poses a serious public health emergency, the managers shall continue to hold their meetings virtually using available interactive technology until further notice;
- 2. That District staff are hereby directed to
  - 2.1 comply with all laws and regulations pertaining to Covid-19 including but not limited to those established by Minnesota OSHA,
  - implement all applicable recommendations of the Center for Disease Control (CDC) and the Minnesota Department of Health, pertaining to COVID-19 whichever are the most protective of managers, staff, and invitees, including but not limited to all recommendations pertaining to the wearing of masks, social distancing and hygiene.
- 3. That all employees who have not been fully vaccinated against COVID-19 shall be given one day paid leave for each inoculation acquired after the date hereof for such employee to be fully vaccinated against COVID-19.

Managers and Administrator August 3, 2021 Page 2

- 4. That, except as and to the extent prohibited by law, any employee eligible to be vaccinated against COVID-19 who does not provide proof to the District administrator on or before August, 21, 2021 that they are fully vaccinated, shall be terminated effective August 21, 2021, unless submitted to the district's administrator, a written statement from a licensed physician, to the effect that the physical condition of the employee makes vaccination against COVID-19 substantially more dangerous to the employee's health than if they would contract COVID-19, in which case, such employee shall be required to work from home or in the field in which case the employee shall comply with all recommendations and requirements of the CDC and MNOSHA so as to prevent their infection by or spread of COVID-19, unless the District administrator directs all employees to wear masks and imposes such other restrictions or requirements as needed to comply with the recommendations and requirements of the CDC and MNOSHA.
- 5. That, except as and to the extent prohibited by law, no person shall be hired as an employee or allowed in the District's facilities unless they provide satisfactory proof that they have been fully vaccinated against COVID-19 or any other communicable disease determined by the District's administrator to pose a significant threat to the health and safety of the District's staff, invitees or others with whom the employee may come in contact with in the performance of their duties as a District employee.